

Meeting Minutes March 21, 2022 – 12:00 Noon

### **Commission Members in attendance**

John Parrish, Chairman Mike Kelly, Esquire, Vice Chairman Prentiss McLaurin, Secretary Joel McCreary, AIA, Treasurer Lynn Hutto Kaela Bailey Michael Medsker Lindsey Ott

## **Richland County Staff in attendance**

Allison Terracio, Richland County Liaison Michael Maloney, PE, Director of Public Works Patrick Bresnahan, Director of Geographic Information Systems Chris Eversmann, PE, AAE, Airport General Manager Ebony Tyler, Administrative Coordinator

## Visitors in attendance

Joseph Barkevich, AICP, WK Dickson Andy Busbee, PE, Michael Baker Jim Herpst, EAA-242 Jack Mayfield, GMC Michael McGovern, BPS Lee Thomas, Eagle Aviation Melissa Sprouse Browne, Porsche Club of America Phillip Strope, PE, ADC Rock Webb, Porsche Club of America

Encl: (1) Airport General Manager's Report PowerPoint Presentation

## Richland County Airport Commission Jim Hamilton – LB Owens Airport (CUB) Richland County Department of Public Works Columbia, South Carolina

(2) Richland County Georgraphic Information System (GIS) ADS-B Mapping

<u>Call to Order and Welcome</u> – Chairman Parrish called the meeting to order at 12:01 p.m. and announced a quorum in attendance. He then welcomed everyone. Commissioner Kelly delivered the invocation.

**<u>Report of Items for Executive Session</u> – <b>Chairman Parrish** reported that there were items pertaining to future services contracts that required an Executive Session.

<u>Approval of Agenda</u> – Chairman Parrish presented the agenda as distributed. Commissioner Medsker made a motion to approve the agenda as presented. Commissioner Bailey seconded the motion, and all voted for approval.

<u>Approval of Minutes</u> – Chairman Parrish presented the minutes of January 10, 2022 Airport Commission meeting for approval. **Commissioner Kelly** made a motion to approve the minutes as presented. **Commissioner Bailey** seconded the motion, and all voted for approval.

<u>Chairman's Report / Executive Committee Report</u> – Chairman Parrish reported on the following:

- Owens Field Park There are no updates pertaining to renegotiation of the Owens Field Park land lease.
- → Breakfast Club The South Carolina Breakfast Club recently met at the Airport and was hosted by EAA-242 Chapter. All are glad for the opportunity to resume in-person gatherings (as well as raising money for the Chapter).
- ✤ Vacant Commission position There is a Neighborhood Representative vacancy on the Airport Commission. Applications are being received and interviews will commence soon.

**Operations & Facilities Committee** – **Commissioner McCreary** reported on the following:

- Document review A list of guiding documents is being compiled and a plan of action developed. Among those documents is the County Airport Ordinance (Chapter 3). Its review will include the number of Airport neighborhood representatives and the geographic limits from which they may be drawn.
- Commissioner McCreary deferred to the Airport General Manager to provide a report on other Operational and Facilities matters.

## **Promotional Committee** – **Commissioner Medsker** reported on the following:

 $\rightarrow$  Strategic vision and strategic planning.

## Richland County Airport Commission Jim Hamilton – LB Owens Airport (CUB) Richland County Department of Public Works Columbia, South Carolina

- ✤ Dr Carolyn Donelan of The Challenger Learning Center is seeking a statement of support for student group tours of the Airport and EAA for an aerospace program under development.
- ✤ There is a wonderful aviation exhibit at the SC State Museum, Edventure forum.
- → A Mid-Air Collision Avoidance (MACA) session to be presented by the SC Air National Guard to raise private pilot awareness of military fighter jet traffic in the area while temporarily based out of CAE.

<u>Airport General Manager's Report</u> – Dr Patrick Bresnahan provided a presentation on Richland County GIS's support of the Airport over several years on a variety of projects. The most recent (and most ambitious) brings together GIS mapping technology and Automatic Dependent Surveillance-Broadcast (ADS-B) transponder data. Copies of Dr Bresnahan's and of Mr Eversmann's PowerPoint presentation are contained in the enclosures.

**<u>County Liaison's Report</u>** – There was no report provided.

**<u>Unfinished Business</u>** – There was no unfinished business.

**Executive Session** – An executive session was conducted to discuss future service contract matters. The executive session commenced at 1:09 p.m. and finished at 1:28 p.m. No business was transacted nor votes taken while in executive session.

**<u>Adjournment</u>** – The meeting adjourned at 1:29 p.m.

<u>Next Meeting</u> – The next meeting of the Airport Commission will occur on Monday, May 9, 2022 at 12:00 Noon.

## Airport General Manager's Report

**Richland County Airport** Commission Meeting

March 21, 2022





Agenda

- Meetings, Events, and Visits
- → AIP / Project Updates
- → Eagle Aviation Update + Budget & Finance
- + Aircraft Complaints
- → Other items
- → Questions?

# Meetings, Events, and Visits

eetings: Jan 11 – Airport Informational Signage Jan 14 – Rwy Anti-cing agent application Jan 19 – Rwy Anti-cing agent application Feb 14 – RC GIS Feb 16 – If SCAA Conference Feb 22 – Document Review Feb 25 – Consultant site visit (Holt) Feb 26 – Fr-23 Budget Mat 1 – Aprot Informational Signage Mat 2 – Percytopolal Corf (Zoom) Mat 3 – Prepropolal Corf (Zoom) Mat 4 – Darsche Car Club CWH event Mat 9 – Consultant site visit (ACD) Mat 9 – Consultant site visit (McK Dickson) Mat 14 – 16 – Hershey Conference





# Meetings, Events, and Visits



Children group visits: → Feb 25

Adult group visits: → None



→ Various Site / Civil Airport Improvements (Project 2)





#### Various Airport Site / Civil Improvements (Project 2)

- → 100% Federally Funded (CARES Act Provision)
- → Scope Taxiway A5 rehabilitation / Retaining wall extension / Infield drainage structure rehabilitation
- → Final completion / project close out.

## **Eagle Aviation Update**

→ Fuel Sales → Ramp Fees collected → Hangar occupancy



## **Budget & Finance**



## **Budget & Finance**



- Jan Operational Revenue \$24,688.81 (Jan '21- \$24,226.08) Feb Operational Revenue \$24,677.32 (Feb '21 \$24,370.72)
- Feb Operating Budget Status:

   + Personnel
   \$ 83,022
   55%

   + Operations
   \$152,620
   49%

   + Capital
   \$ 11,213
   1%

   + Total
   \$246,855
   43%

### County Revenue / Activity Trends

Line #	FY	C	ross County perational evenue (\$)	AvGas Volume (Gal)	JetA Volume (Gal)	Total
1	FY-12	\$	248,995	64,911	130,931	195,84
2	FY-13	\$	248,302	53,701	116,291	169,99
3	FY-14	\$	249,676	55,742	104,096	159,83
4	FY-15	\$	244,426	53,967	128,519	182,48
5	FY-16	\$	244,628	58,087	129,818	187,90
6	FY-17	\$	254,718	58,932	111,940	170,87
7	FY-18	\$	272,160	62,596	128,301	190,89
8	FY-19	\$	274,629	42,763	167,511	210,27
9	FY-20	\$	281,038	49,447	158,762	208,20
10	FY-21	\$	294,788	46,097	141,856	187,95
		\$	2,613,360	546.243	1.318.025	1.864.26

### County Revenue / Activity Trends





### County Revenue / Activity Trends



## Aircraft Complaints

#### Aircraft complaints

- There were no (00) aircraft complaints during the period of Jan 1 Feb 28, 2022. ≁
- There were no (00) identification / Information letters sent. ≁
- $\rightarrow$ There were no (00) sources for these aircraft complaints.



### Other Items

- Informational Signage, Phase 1 Fuel Farm Repairs Complete Fuel Farm Perimeter Hardening Project ACIP Planning & Engineering Consultant RFO Long-term project Guiding Document comprehensive review Conference Room A/V system upgrade Lobby Klosk Bi-paritisan Infrastructure Law (BIL) distribution entimenty / ACIP MAGA Lunch (Mar 28<sup>th</sup>)
- + + MACA Lunch (Mar 26th) Car Club Event at Curtiss-Wright Hangar (Apr 24<sup>th</sup>)
- 24") Warbirds at CUB (Sep 24th) + + Richland One, MSAP grant, K – 12 Aerospace Magnet Program SCAA Board of Directors

- Runway excursion / stranded aircraft 12,000 Gallon, above ground, self-service tank, turnkey cost (2018) \$411,888





# **Guiding Document Comprehensive Review**

- → Task To complete a thorough review and update to significant Airport Guiding Documents by stakeholders in order to ensure currency, accuracy, completeness, and correctness.
- ✤ Sponsor (Owner) Stakeholders:
  - → Richland County Council
     → Richland County Airport Commission

  - Richland County Government Staff (Administration / Legal / Public Works / et al) Jim Hamilton - LB Owens Airport Staff
- Other (Consultation) Stakeholders:
  - Regulators (FAA / SCAC)
     FBO
  - + SASO
  - → EAA-242

# **Guiding Document Comprehensive Review**

#### → Guiding Documents (Primary / Upper Tier):

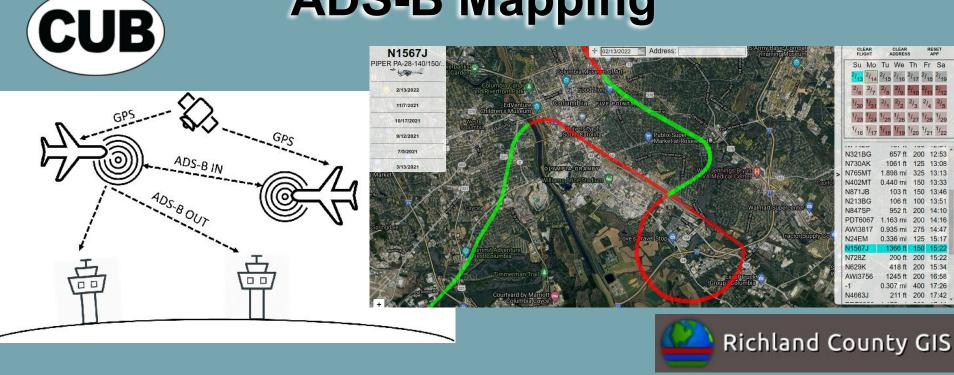
- Richland County Code of Ordinances, Chapter 3 (\*) Richland County Code of Ordinances, Chapter 3 (\*) + +
- 4
- Airport Operations Manual (\*) Airport Minimum Standards (\*)
- → FBO Services Agreement / Lease (\*)
- → SASO Services Agreement / Lease (\*)
- → FBO Services Documents (\*)
   → ESF 22 Air Operations Plan
- Annex H Aircraft Accident Annex
   (\*) Directly related to FBO Services procurement.
- → Guiding Documents (Secondary / Lower Tier):
  - Hangar Lease Agreement
     Tie Down Lease Agreement

  - EAA Club House Lease Agreement
     Terminal Office Lease Agreement
  - → Hangar Storage Area Lease Agreement



Questions?

# Richland County GIS ADS-B Mapping

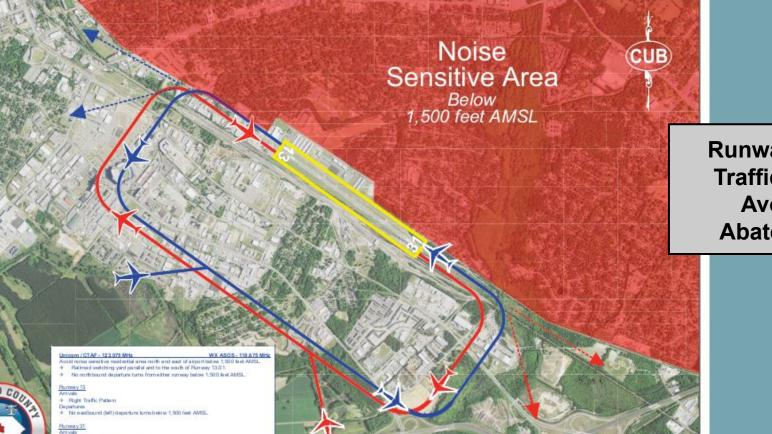


Patrick Bresnahan, Ph.D.

**ADS-B: Automatic Dependent Surveillance-Broadcast** 



# JIM HAMILTON - L.B. OWENS AIRPORT (CUB) Noise Abatement / Aircraft Traffic Pattern Information



Runway 13 - Right Traffic Pattern To Avoid Noise Abatement Area

Lait Traffic Pattern
 Runway 31 approach slope 42.1 to displaced threshold.

. . . . .

# The Issue: Efficient and effective identification of aircraft (typical examples)

Dr Bresnahan, Good morning, sir.

Would you please confirm the presence of Helicopter N407RC vic South Maple on the morning of February 2, 2022?

We rec'd a complaint about same.

Good morning, sir.

Would appreciate your assistance with the subject:

200 South Saluda Sunday, April 25th 0957 Twin engine, propeller

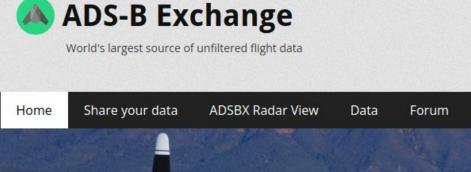
Apparently flying extremely low.

The Solution: Develop a system to record and map aircraft positions meeting the specific criteria of KCUB management.

- Consider the logistics required > Map an object moving/moved in 3D space > Data common conver database application of
  - > Data, comms, server, database, application development/UI
  - > FAA ADS-B mandate (Jan. 1, 2020) makes this possible




# Technology Partnership (a TRUE partnership...no \$!)



Search...







.

-

Bres

2

6



# KCUB ADS-B Antenna co-located with RCWINDS Weather station (~\$200 for cable and antenna)

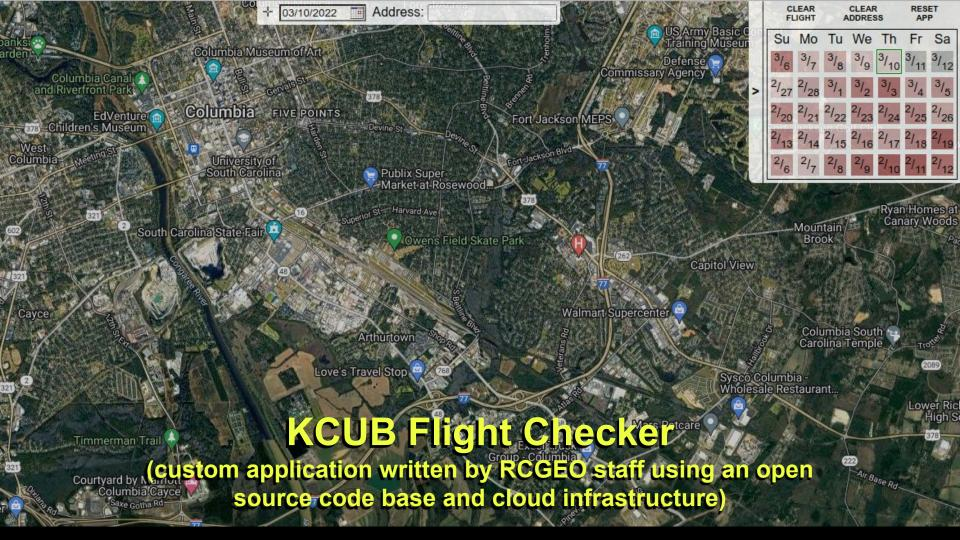
```
48
      whiptail --backtitle "$BACKTITLETEXT" --title "$BACKTITLETEXT" --yesno "Thanks for choosing to share your data with ADS-B Exchange!\n\nADSBexchange.com
49
    - ADSBEXCHANGEUSERNAME=$(whiptail --backtitle "$BACKTITLETEXT" --title "Feeder MLAT Name" --nocancel --inputbox "\nPlease enter a unique name to be shown
50
    + ADSBEXCHANGEUSERNAME=$(whiptail --backtitle "$BACKTITLETEXT" --title "Feeder MLAT Name" --nocancel --inputbox "\nPlease enter a unique name to be shown
51
52
      NOSPACENAME="$(echo -n -e "${ADSBEXCHANGEUSERNAME}" | tr -c '[a-zA-Z0-9]_\-
                                                                                 Open Source Server and Application
53
    - whiptail --backtitle "$BACKTITLETEXT" --title "$BACKTITLETEXT" \
                                                                                 Requires: signal input from antenna, antenna
          --msgbox "For MLAT the precise location of your antenna is required.\
          \n\nA small error of 15m/45ft will cause issues with MLAT!\
    -
                                                                                 geographic location, and internet access<sup>*</sup>.
          \n\nTo get your location, use any online map service or this website: ht
54 + if [[ "$NOSPACENAME" != 0 ]]; then
                                                                                                                                *Mesh Network
55
          whiptail --backtitle "$BACKTITLETEXT" --title "$BACKTITLETEXT" \
    +
56 +
              --msqbox "For MLAT the precise location of your antenna is required.
57 +
             \n\nA small error of 15m/45ft will cause issues with MLAT!\
58 +
              \n\nTo get your location, use any online map service or this website: https://www.mapcoordinates.net/en" 12 78 || abort
59 + else
60 +
          whiptail --backtitle "$BACKTITLETEXT" --title "$BACKTITLETEXT" \
61 +
              --msqbox "MLAT DISABLED!.\
62 +
             \n\n For some local functions the approximate receiver location is still useful, it won't be sent to the server." 12 78 || abort
63 + fi
64
65
      #((-90 \le \text{RECEIVERLATITUDE} \le 90))
66
      LAT OK=0
      00 -71,7 +77,8 00 until [ $LON_OK -eq 1 ]; do
77
          LON OK= awk -v LON="$RECEIVERLONGITUDE" 'BEGIN {printf (LON<180 && LON>-180 ? "1" : "0")}'`
78
      done
79
    - until [[ $ALT =~ ^(-?[0-9]*)ft$ ]] || [[ $ALT =~ ^(-?[0-9]*)m$ ]]; do
```

# Extent of KCUB ADS-B Antenna Reception

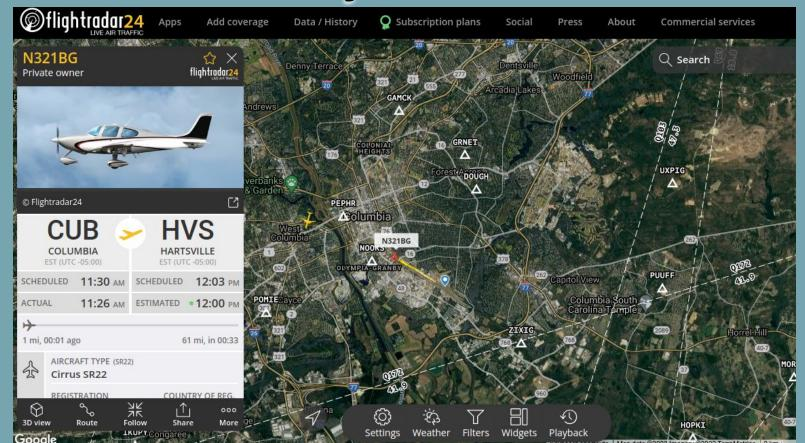
Near-ground coverage decreases over distance (~ 200 miles for higher altitudes, warmer colors low/cooler colors high)

This is where the mesh network comes in! To provide and access cooperative global coverage.





# "Can't we just use a commercially available system for this?"



# Our use case and solution requires more...

**Commercial services** 

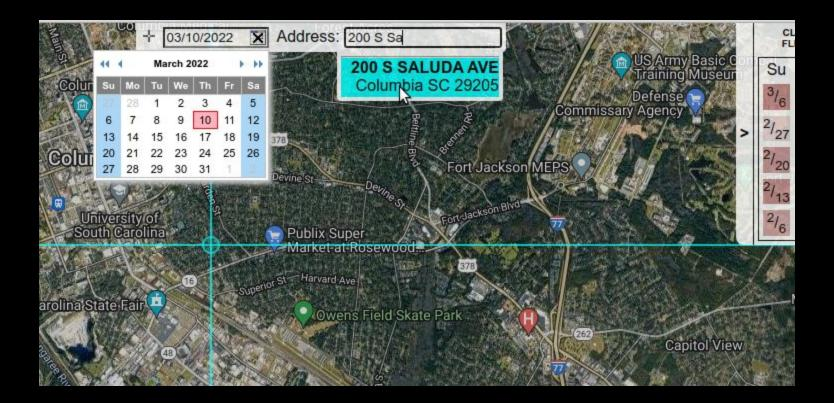
SHORTCUTS TO FIND

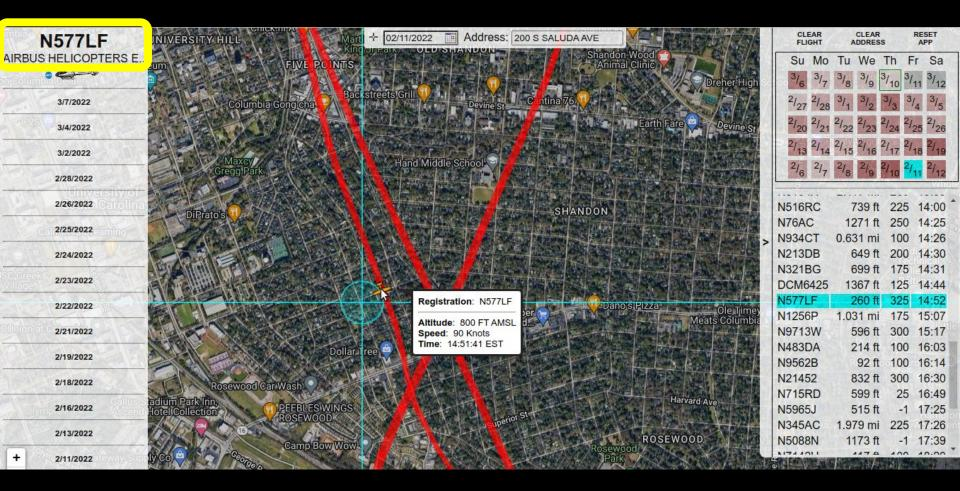
3 T Devin

"200 South Saluda Sunday, April 25th 0957 Twin engine, propeller Apparently flying extremely low."









# FAA REGISTRY

#### N-Number Inquiry Results

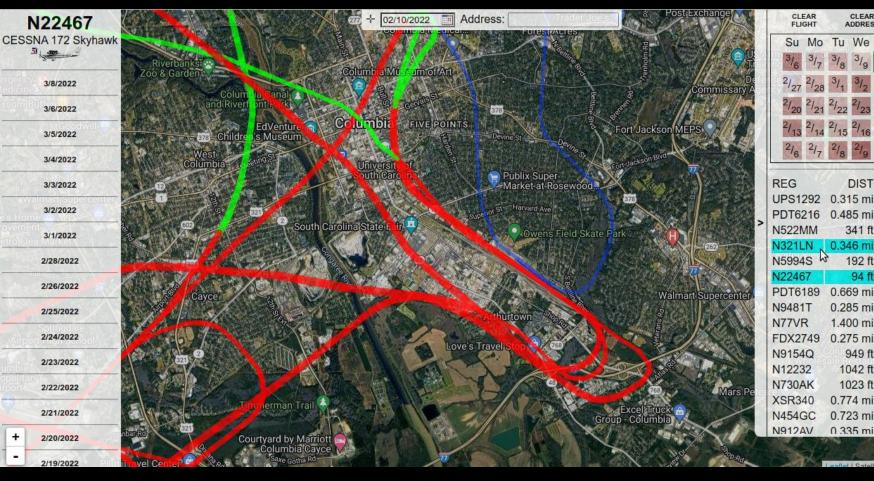
Data Updated Each Federal Working Day At Midnight

B Q

N577LF is Assigned

N-NUMBER ENTERED: 577LF			
AIRCRAFT DESCRIPTION			
Serial Number	7362	Status	Valid
Manufacturer Name	EUROCOPTER	Certificate Issue Date	08/15/2017
Model	EC 130 B4	Expiration Date	08/31/2023
Type Aircraft	Rotorcraft	Type Engine	Turbo-shaft
Pending Number Change	None	Dealer	No
Date Change Authorized	None	Mode S Code (base 8 / Oct)	51664552
MFR Year	2012	Mode S Code (Base 16 / Hex)	A7696A
Type Registration	Corporation	Fractional Owner	NO

REGISTERED OWNER			
Name	KEYBANK NA		
Street	1000 S MCCASLIN BLVD		
City	SUPERIOR	State	COLORADO
County	BOULDER	Zin Code	80027-0437



Red: Below 1500, Green: 1500 and above

CLEAR

ADDRESS

We Th Fr Sa

3 19 10 111

21

DIST

341 ft

192 ft

94 ff

949 ft

ALT

50 07:49

125

100

350

125

175

25

100

100

200

150

RESET

APP

3/12

2/26

TIME

50 08:38

25 09:28

09:43

10:16

10:27 25

11:06

11:11

11:17

12:13

12:15

12:31

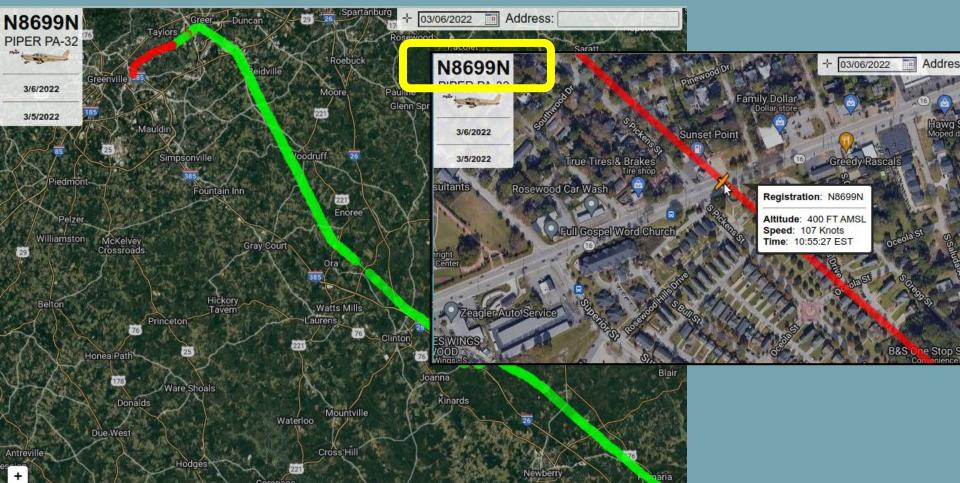
12:34

12:42

50 13:00

50 10:44

# **Familiar with KCUB?**



# "Can we talk to your programmer?"

From: Moses Calouro <moses.calouro@motioninfo.com> Sent: Friday, August 27, 2021 4:31 PM To: CHRIS EVERSMANN <EVERSMANN.CHRIS@richlandcountysc.gov> Subject: Operations Reports & Aircraft Tracking

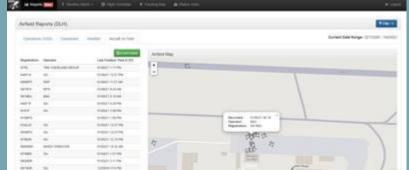
Hi Chris,

Would the airport be interested in a web demonstration of operations reports and aircraft tracking?

Our company can provide operations reports of ADS-B equipped aircraft along with aircraft details and ownership.

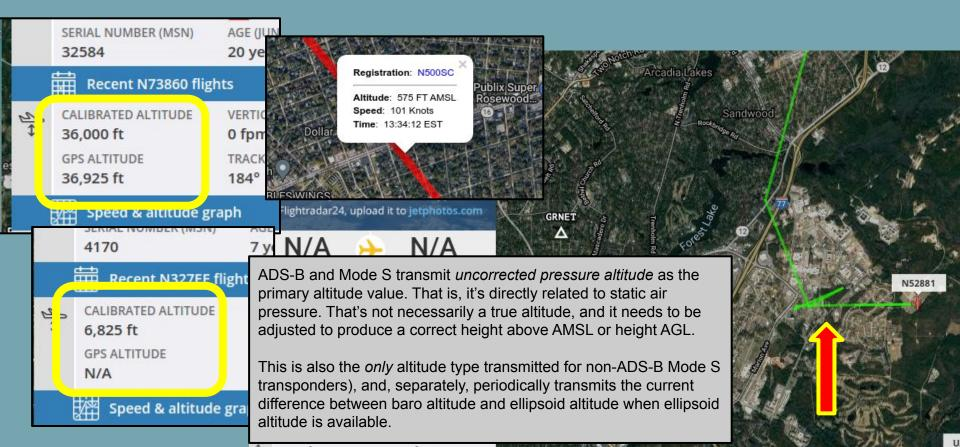
Here are few screenshots of our system:

Moses Calouro Maritime Information Systems, Inc. / MotionInfo www.motioninfo.com

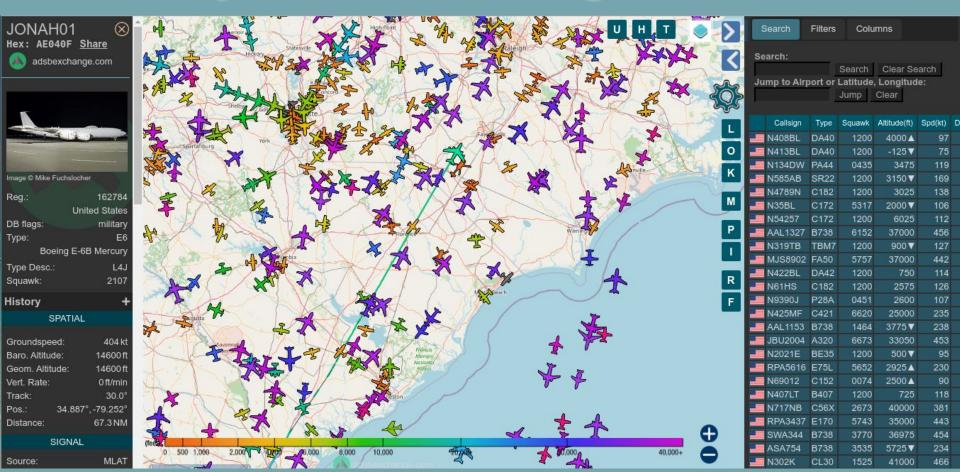


# **ADS-B** Considerations

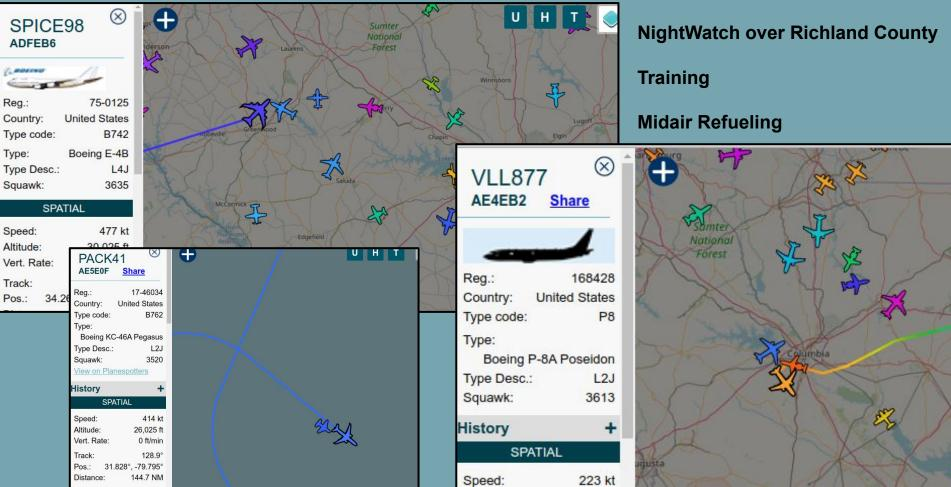
(We do run into data issues - AGL/AMSL, Data Skips, etc.)

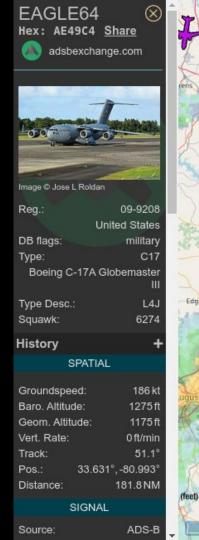


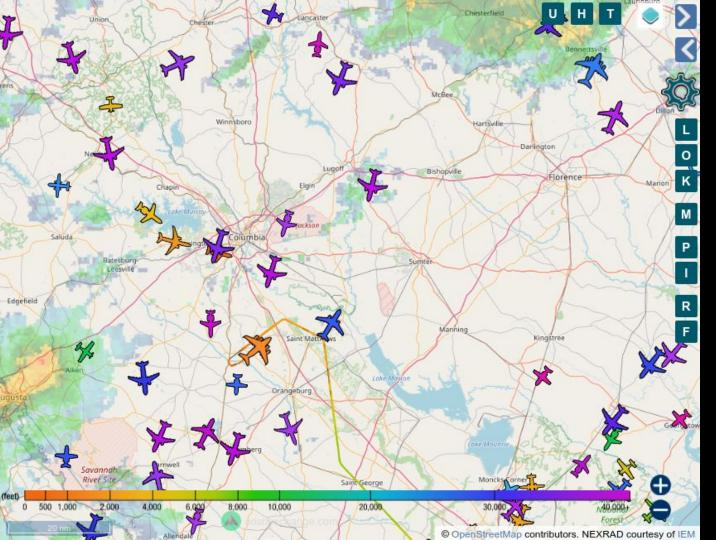
# **Beyond Paid Tracking Services**



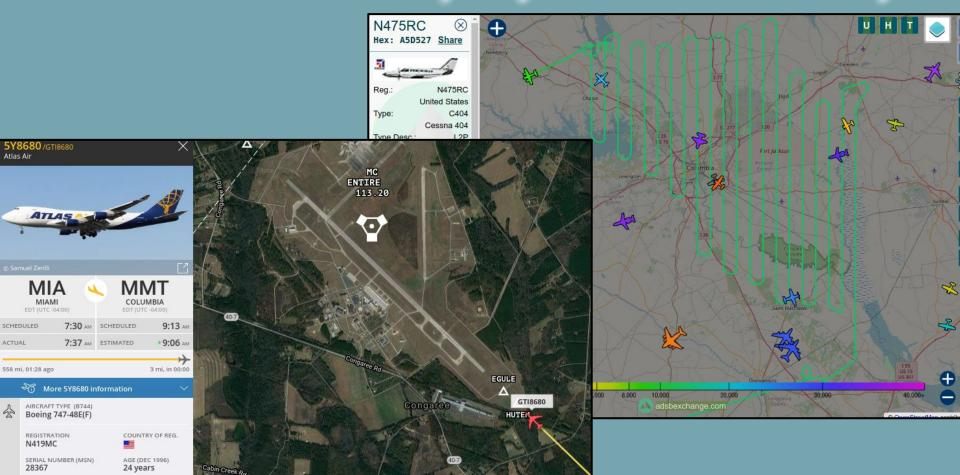
# **More Than Commercial A/C**







# You don't see that every day in Richland County...



# **Our Own Richland County Assets**





Reg.: N262RC United States Type: UH1 BELL UH-1 Huey Type Desc.: H1T Squawk: 1200 <u>View on Planespotters</u>

### SPATIAL

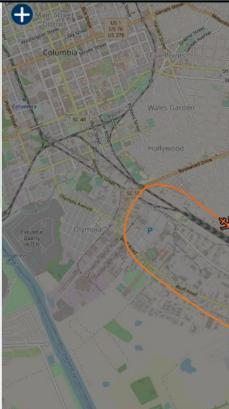
+

History

Speed	:	32 kt	
Altitud	e:	▼ 125 ft	
Vert. Rate:		-256 ft/min	
Track:		126.2°	
Pos.:	33.9	77°, -81.006°	
Distan	ce:	4.9 NM	

_		
_ <u>c</u> i	IGN	IAL
0		

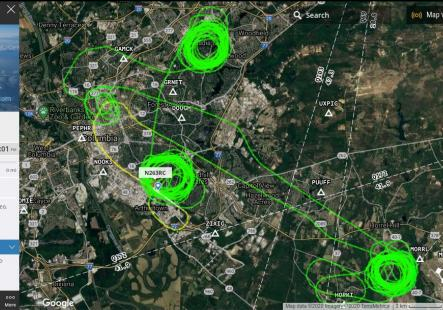
Source:	ADS-B	
RSSI:	-1.7	
Msg. Rate:	0.0	
Receivers:	0	
Last Pos.:	21 s	
	04 -	





Meiros





# **RCGEO Supports KCUB**



Jim Hamilton - LB Owens Airport (CUB)

# Your "Welcome to Columbia!" Airport for over 90 years.











# LiveATC.net



#### Airport/ARTCC Code

Q





(e.g., 124.400, 128.75)

Site-wide search

Browse Feeds Top 50 Feeds HF Oceanic Feeds Coverage Map Bad Weather Areas

LiveATC FAQ Offer LiveATC feed Contact LiveATC.net Press Inquiries

LiveATC on iPhone LiveATC on Android

LiveATC Mobile (Mobile browser)

ATC Audio Archives Interesting Recordings

LiveATC Forums Twitter | Facebook



ICAO: KCUB IATA: CUB Airport: Jim Hamilton L B O City: Columbia State/Province: South Carolina Country: United States Continent: North America KCUB METAR Weather: KCUB 151453Z AUTO 15005K KCUB Flight Activity (FlightAware) KCUB Jirport Info (iFlightPlanner) KCUB JFR Sectional Chart (iFlightPlanner) KCUB IFR Low Altitude Chart (iFlightPlanner) KCUB IFR High Altitude Chart (iFlightPlanner)

#### KCUB CTAF

Feed Status: UP Listeners: 0 LISTEN (in browser, HTML5) LISTEN (launches your MP3 player) Archive Access: KCUB CTAF Facility Frequency Columbia CTAF 123.075

### NOTICE

Unauthorized use prohibited. See LiveATC




Capital One Shopping



You are listening to: KCUB CTAF - Columbia, South Carolina, United Sta

KCUB 151453Z AUTO 15005KT 10SM CLR 16/09 A3035 RMM



If stream doesn't start automatically press the play button If stream stops then <u>reload</u> player then press play



