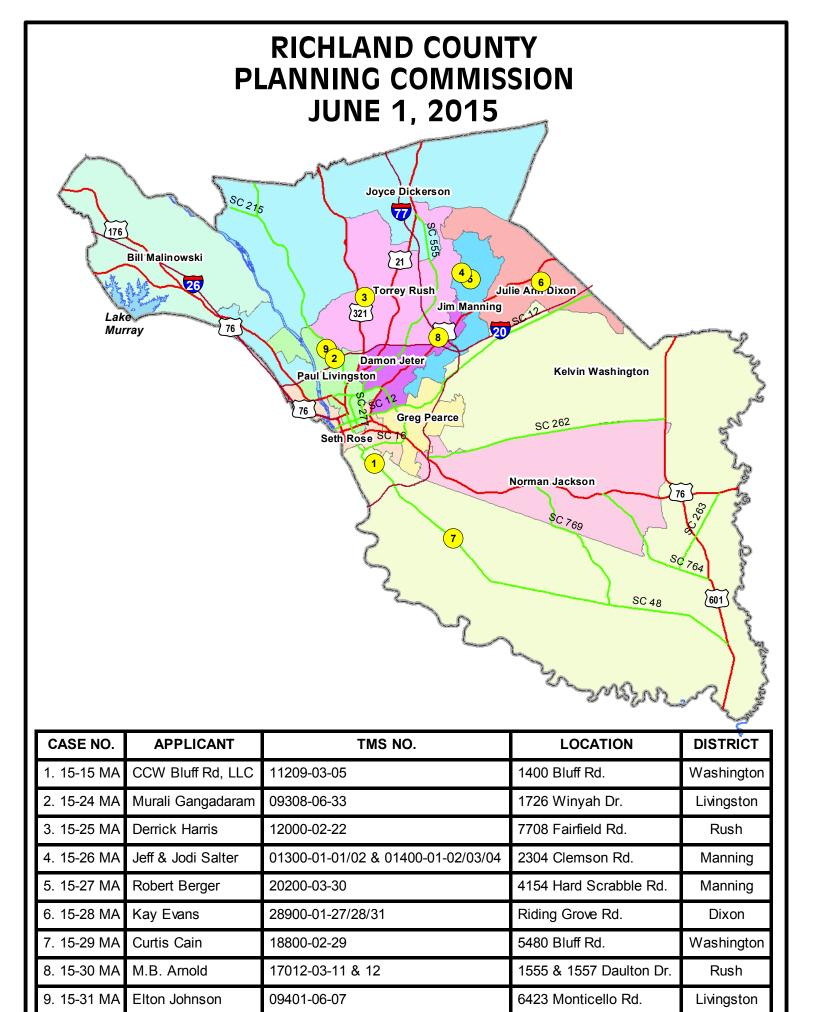
RICHLAND COUNTY PLANNING COMMISSION



JUNE 1, 2015 1:00 p.m.



RICHLAND COUNTY PLANNING COMMISSION

Monday, June 1, 2015 Agenda 1:00 PM

2020 Hampton Street 2nd Floor, Council Chambers

PUBLIC MEETING CALL TO ORDERPatrick Palmer, Chairman

PUBLIC NOTICE ANNOUNCEMENT

PRESENTATION OF MINUTES FOR APPROVAL

May 2015 Minutes

ADOPTION OF THE AGENDA

ROAD NAMES [ACTION]

MAP AMENDMENTS [ACTION]

- 1. Case # 15-15 MA CCW Bluff Rd, LLC HI to LI (2.5 acres) 1400 Bluff Rd. TMS# 11209-03-05 Page F
- 2. Case # 15-24 MA
 Murali Gangadaram
 RS-LD to NC (.458 acres)
 1726 Winyah Dr.
 TMS# 09308-06-33
 Page J
- 3. Case # 15-25 MA
 Derrick Harris
 RU to GC (1.83 acres)
 7708 Fairfield Rd.
 TMS# 12000-02-22
 Page FJ

4. Case # 15-26 MA
Jeff & Jodi Salter
RS-MD to OI (5 acres)
2304 Clemson Rd.
TMS# 20200-01-11
Page HF

5. Case # 15-27 MA
Robert Berger
RU to NC (3.53 acres)
4154 Hard Scrabble Rd.
TMS# 20200-03-30
Page I F

6. Case # 15-28 MA
Kay Evans
RU to RS-MD (14 acres)
Riding Grove Rd.
TMS# 28900-01-27/28/31
Page Í F

7. Case # 15-29 MA Curtis Cain RU to RC (3.66 acres) 5480 Bluff Rd. TMS# 18800-02-29 Page Í J

8. Case # 15-30 MA
M.B. Arnold
RM-HD to GC (.64 acres)
1555 & 1557 Daulton Dr.
TMS# 17012-03-11 & 12
Page Î J

9. Case # 15-31 MA
Elton Johnson
GC to RS-MD (.97 acres)
6423 Monticello Rd.
TMS# 09401-06-07
Page Ì F

TEXT AMENDMENTS

1. AN ORDINANCE AMENDING THE RICHLAND COUNTY CODE OF ORDINANCES; CHAPTER 26, LAND DEVELOPMENT; ARTICLE II, RULES OF CONSTRUCTION; DEFINITIONS; SECTION 26-22, DEFINITIONS; SO AS TO ALTER THE DEFINITION OF "SUBDIVISION".

Page Ì J

2. AN ORDINANCE AMENDING THE RICHLAND COUNTY CODE 26. LAND DEVELOPMENT: ORDINANCES: CHAPTER ARTICLE AMENDMENTS AND PROCEDURES; SECTION 26-54, SUBDIVISION REVIEW AND APPROVAL; SUBSECTION (C), PROCESSES; PARAGRAPH (3), MAJOR SUBDIVISION REVIEW: SUBPARAGRAPH D. BONDED SUBDIVISION PLAT AND APPROVAL: **CLAUSE** 6. RECORDATION: REVIEW SUBPARAGRAPH E, FINAL SUBDIVISION PLAT REVIEW AND APPROVAL; CLAUSE 6, RECORDATION; SO AS TO PROPERLY CROSS-REFERENCE TWO SUBSECTIONS.

Page JÍ

3. AN ORDINANCE AMENDING THE RICHLAND COUNTY CODE OF ORDINANCES; CHAPTER 26, LAND DEVELOPMENT; SO AS TO ADD TOWNHOUSES AS A PERMITTED USE WITH SPECIAL REQUIREMENTS IN THE MULTI-FAMILY DISTRICT.

Page JÏ

OTHER BUSINESS [ACTION]

- 1. SUMMARY OF RURAL COMMERCIAL (RC)
- 2. CONSENT AGENDA SAMPLE

DIRECTOR'S REPORT OF ACTION

- 1. ZONING PUBLIC HEARING REPORT
- 2. DEVELOPMENT REVIEW TEAM REPORT

ADJOURNMENT

The Planning Commission is a recommending body to Richland County Council. Recommendations for "Approval" or "Disapproval" are forwarded to County Council for their consideration at the Zoning Public Hearing. The Zoning Public Hearing is another opportunity to voice your opinion for or against a rezoning or amendment to the Land Development Code and is open to the public. Check the County's website for dates and times.



2020 Hampton St., 1st Floor Columbia, SC 29204-1002 Phone: (803) 576-2190

Fax: (803) 576-2182

www.rcgov.us

TO:

Planning Commission Members; Interested Parties

FROM:

Alfreda W. Tindal, E9-1-1 Addressing Coordinator Specialist

DATE:

May 18, 2015

SUBJECT:

June 2015- Street Name(s) Approval Request

Pursuant Section 6-29-1200 (A), SC Code of Laws requires the Planning Commission to approve street names. Specifically, states "...A local planning commission created under the provisions of this chapter shall, by proper certificate, approve and authorize the name of a street or road laid out within the territory over which the commission has jurisdiction..."

The proposed street name(s) listed below has/ have been reviewed and meet(s) the Enhanced 9-1-1 Emergency Road Naming Requirements.

Action Requested: The Planning Commission Board approval.

	PROPOSED STREET NAME(S)	APPLICANT /CONTACT	DEVELOPMENT NAME	PROPERTY TMS#	COUNCIL DISTRICT
1		Cross Laborator	11/2		(HONORABLE)
1.	Arthurs Vineyard	Greg Lehman,	N/A	N/A	N/A
2.	Avensong	Mungo Homes			
3.	Bristol Oaks				
4.	Brooke Grove				
5.	Chadds				
6.	Chickering				
7.	Coopers Ridge			i	
8.	Corinth				
9.	Crabapple Chase				
10	. Donamere				
11	. Doublegate				
12	. Edenwilde				
13	Fields Pond				
14	Gant Quarters				
15.	Giverny Park				
16.	Glen Abbey				
17.	Grand Manor				
18.	Hillbrooke				WLAND COL



2020 Hampton St., 1st Floor Columbia, SC 29204-1002 Phone: (803) 576-2190

Fax: (803) 576-2182

www.rcgov.us

PROPOSED STREET NAME(S)	APPLICANT/CONTACT	DEVELOPEMENT NAME	PROPERTY TMS#	COUNCIL DISTRICT (HONORABLE)
19.Inverness 20.Kimball 21.Liberty Ridge 22.Medlock 23.Mill Glen 24.Old Vinings Mill 25.Oxford Mill 26.Pinewalk 27.Rogue 28.Sibley 29.Saint Lyonn 30.Tiffany Park 31.Tuxford 32.Warrenton 33.Whittingham 34.Windrush 35.Withmere 36.Wynfair 37.Wynfield Estates 38.Wynmeade 39.Wynterhall 40.Haiglar 41.Esaw 42.Sallie Gordon				(HONOICABLE)
43.Spotted Deer Ct	Robert Darnell, WC C Engineering, LLC	Village @ Lake Shore Ph 1E	R17400-07-06	Torrey Rush



Richland County Planning & Development Services Department

Map Amendment Staff Report

PC MEETING DATE: June 1, 2015 RC PROJECT: 15-15 MA

APPLICANT: CCW Bluff Rd, LLC

LOCATION: 1400 Bluff Road

TAX MAP NUMBER: R11209-03-05 ACREAGE: 2.5 acres

EXISTING ZONING: HI PROPOSED ZONING: LI

PC SIGN POSTING: May 7, 2015

Staff Recommendation

Approval

Background

Zoning History

The original zoning as adopted September 7, 1977 was Heavy Industrial District (HI).

Zoning District Summary

The Light Industrial (LI) District is intended to accommodate wholesaling, distribution, storage, processing, light manufacturing, and general commercial uses. Such uses are usually controlled operations, relatively clean, quiet, and free of objectionable or hazardous elements, such as smoke, noise, odor or dust. In addition, such uses usually operate and/or have storage within open or enclosed structures; and generating no nuisances.

Direction	Existing Zoning	Use
North:	HI	Printing Company
South:	M-1/M-1	Bank/SCE&G Maintenance Office
East:	HI/HI	Construction Equipment Storage/Offices
West:	HI	Tractor Trailer sales

Discussion

Parcel/Area Characteristics

The site has frontage along Bluff Road. The subject property contains a structure. The site has little slope and does not contain much vegetation. The parcel has been developed or use as a automobile sales site. There are no sidewalks or streetlights along Bluff Road. The surrounding area is primarily characterized by industrial, Office and commercial uses. The parcels east of the site are being utilized for offices and a construction equipment storage facility. South of the site is a bank and a SCE&G maintenance office/storage facility. West of the site is a tractor trailer sales business. North of the site is a printing company.

The County's Economic Development Director was contacted regarding this application and indicated that LI would be acceptable at this location due to surrounding industrial zonings.

Public Services

The Olympia fire station (station number 2) is located on Ferguson Street, approximately 1.2 miles northwest of the subject parcel in the City of Columbia. The A.C. Moore Elementary school is located 1.3 miles north of the subject parcels on Rosewood Drive. Records indicate that water and sewer would be provided by the City of Columbia.

Plans & Policies

Comprehensive Plan

The Richland County Comprehensive Plan, "PUTTING THE PIECES IN PLACE", designates this area as Mixed Residential.

Land Use and Design

Areas include much of the urban and suburban developed areas in the County as well as edge areas adjacent to other jurisdictions in the County. These are densely developed urban and suburban areas, or opportunities for dense suburban development. Mixed residential areas include the full range of uses supportive of neighborhood, community and regional commercial and employment needs. Residential single-family, multi-family, office and institutional, general and neighborhood commercial and recreational uses are appropriate for this area. Some light industrial uses are also found today in these areas, but additional industrial development with significant community impacts (i.e., noise, exhaust, odor, heavy truck traffic) is discouraged, unless the area is identified specially for these uses. Schools, churches, parks, and other industrial uses help support the full service nature of Mixed Residential Areas. Developments should reinforce the guiding principle of making neighborhoods and communities in Richland County more livable. Mixed Residential areas should provide a mix of housing opportunities within individual developments, preferably organized around a neighborhood center or public space. To the extent possible, commercial and office developments should be located in Activity Centers and in Mixed Use Corridors. High density residential uses should be located proximate to or incorporated within Activity Centers, increasing existing and future opportunities for transit service to these locations. Grid and modified grid development patterns are preferred curvilinear and cul-de-sac designs to support connectivity.

Traffic Characteristics

The 2013 SCDOT traffic count (Station # 238) located adjacent to the subject parcel on Bluff Road identifies 20,900 Average Daily Trips (ADT's). Bluff Road is classified as a four lane undivided principal arterial, maintained by SCDOT with a design capacity of 29,200 ADT's. This segment of Bluff Road is currently operating at Level of Service (LOS) "B".

The section of Bluff Road between I-77 and Rosewood Drive is scheduled for widening as part of the Richland County Penny Sales Tax program.

Conclusion

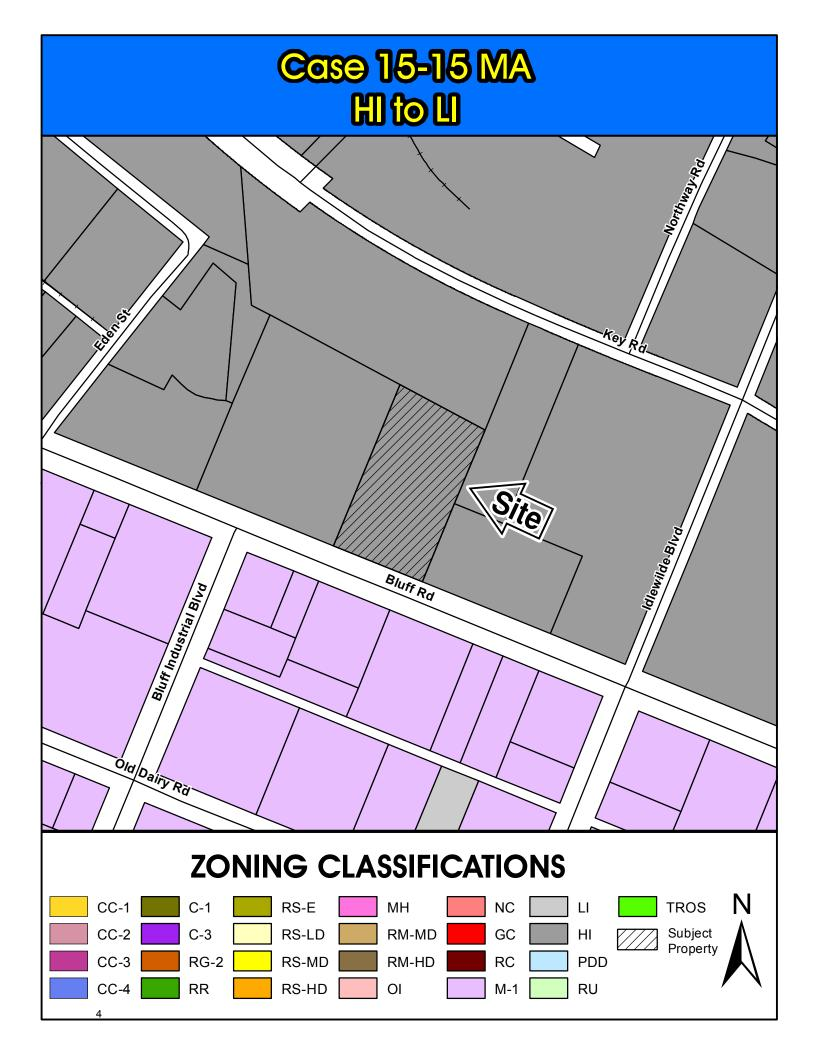
The request is located adjacent to commercial and industrial uses. Staff is of the opinion that the request is in compliance and consistent with the intentions and objectives for industrial uses as outlined in the Mixed Residential Land Use designation of the 2014 Comprehensive Plan.

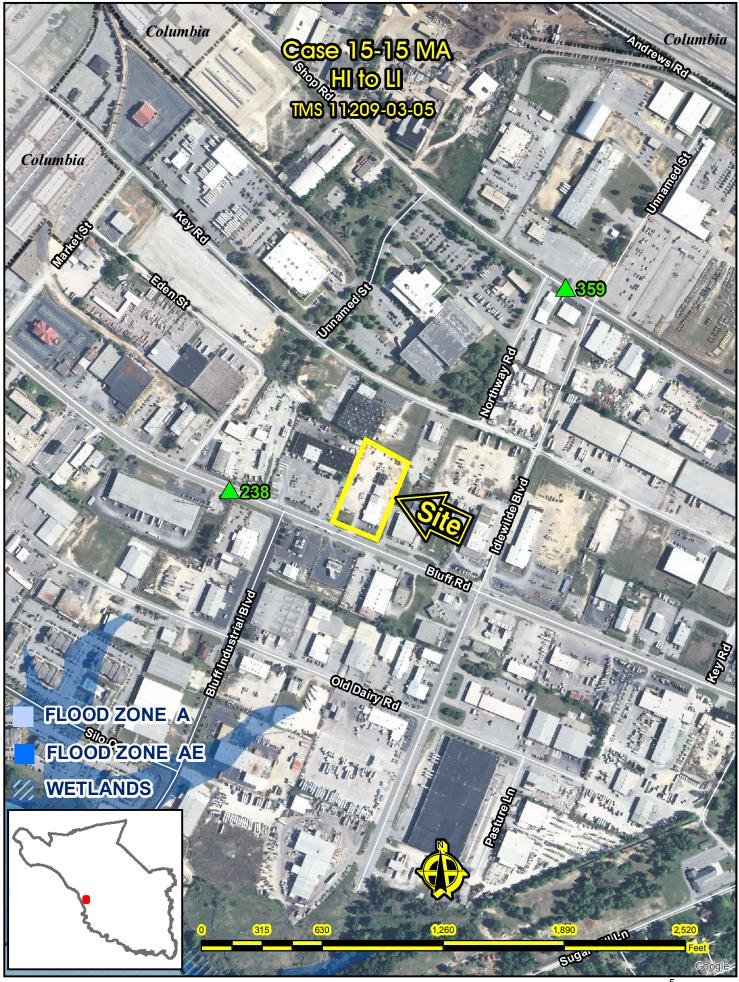
Approval of the rezoning request would not be out of character with the existing, surrounding, development pattern and zoning districts for the area.

For these reasons, staff recommends **Approval** of this map amendment.

Zoning Public Hearing Date

June 23, 2015.





CASE 15-15 MA From HI to LI

TMS# R11209-03-05

1400 Bluff Road





The zoning change from HI (Heavy Industrial) to LI (Light Industrial) would permit the introduction of the following uses which were not allowed previously in the original zoning

	I
USE TYPES	
Recreational Uses	
Amusement or Water Parks,	SR
Batting Cages	SR
Country Clubs with Golf Courses	SR
Golf Courses	SR
Golf Courses, Miniature	Ь
Golf Driving Ranges (Freestanding)	SR
Physical Fitness Centers	Ь
Swim and Tennis Clubs	SE
<u>Institutional, Educational and</u> Civic Uses	
Ambulance Services, Transport	Ь
Animal Shelters	SR
Auditoriums, Coliseums, Stadiums	d
Community Food Services	d
Government Offices	d
Postal Service Processing &	Ь
Distribution	
Schools, Administrative Facilities	Ь
Schools, Business, Computer and	۵
Management Iraining	
Schools, Fine Arts Instruction	Д
Schools, Junior Colleges	۵
Schools, Technical and Trade (Except	d
וומכון ביוואווא)	

Accounting, Tax Preparation, Bookeeping, and Payroll Services	Р
Banks, Finance, and Insurance Offices	Р
Barber Shops, Beauty Salons, and Related Services	Ь
Employment Services	Ь
Engineering, Architectural, and Related Services	Ь
Exterminating and Pest Control Services	Ь
Funeral Homes and Services	Ь
Hotels and Motels	Р
Kennels	SR
Landscape and Horticultural Services	Р
Laundromats, Coin Operated	Р
Management, Scientific, and Technical Consulting Services	Д
Medical, Dental, or Related Laboratories	Ь
Motion Picture Production/Sound Recording	Ь
Office Administrative and Support Services, Not Otherwise Listed	Ь
Pet Care Services (Excluding Veterinary Offices and Kennels)	Ь
Professional, Scientific, and Technical Services, Not Otherwise Listed	Ь
Repair and Maintenance Services, Home and Garden Equipment	Ь

Repair and Maintenance Services.	Ь
Repair and Maintenance Services, Television, Radio, or Other Consumer	Ь
Electronics	
Security and Related Services	Ь
Taxidermists	Ь
Theaters, Motion Picture, Other Than	Ь
Theaters, Motion Picture, Drive-Ins	SE
Veterinary Services (Non-Livestock,	Ь
May Include Totally Enclosed Kennels	
Operated in Connection with Veterinary	
Services)	
Retail Irade and Food Services	
Auction Houses	Д
Automotive Parts and Accessories	Ь
Stores	
Bakeries, Retail	Р
Bars and Other Drinking Places	SR
Bicycle Sales and Repair	Ь
Caterers, No On Site Consumption	Ь
Direct Selling Establishments, Not	Ь
Otherwise Listed	
Drugstores, Pharmacies, with Drive-	Ь
Thru	
Drugstores, Pharmacies, without	Ь
Drive- Thru	
Flea Markets, Indoor	Ь
Flea Markets, Outdoor	Ь
Fruit and Vegetable Markets	Ь
Restaurants, Cafeterias	Ь

Restaurants, Full Service (Dine-In	Ь
Only)	
Restaurants, Limited Service	Ь
(Delivery,	
Carry Out)	
Restaurants, Limited Service (Drive-	Ь
Thru)	
Restaurants, Snack and Nonalcoholic	Ь
Beverage Stores	
Service Stations, Gasoline	d



Richland County Planning & Development Services Department

Map Amendment Staff Report

PC MEETING DATE: June 1, 2014 RC PROJECT: 15-24 MA

APPLICANT: Murali Gangadaram

LOCATION: 1726 Winyah Drive

TAX MAP NUMBER: R09308-06-33

ACREAGE: .45
EXISTING ZONING: RS-LD
PROPOSED ZONING: NC

PC SIGN POSTING: May 7, 2014

Staff Recommendation

Disapproval

Eligibility for Map Amendment Request

Section 26-52. Amendments

Minimum area for zoning map amendment application. No request for a change in zoning classification shall be considered that involves an area of less than two (2) acres, except changes that involve one of the following:

(b) (2) b. 4.

An addition of NC zoning contiguous to an existing commercial or residential zoning district.

Background

Zoning History

The original zoning as adopted September 7, 1977 was Residential Single-family Low Density District (RS-1). With the adoption of the 2005 Land Development Code the RS-1 District was designated Residential Single-Family Low Density District (RS-LD).

Zoning District Summary

The Neighborhood Commercial District (NC) is intended to accommodate commercial and service uses oriented primarily to serving the needs of persons who live or work in nearby areas. This district is designed to be located within or adjacent to residential neighborhoods where large commercial uses are inappropriate, but where small neighborhood oriented businesses are useful and desired.

New structures in the Neighborhood Commercial District (NC) shall have a building footprint of not more than 6,000 square feet. The gross floor area of new structures shall not exceed 12,000 square feet. Existing structures shall not be expanded to exceed a footprint or gross floor area of 12,000 square feet.

Direction	Existing Zoning	Use
North:	GC	Restaurant
South:	M-1	Automobile repair
East:	GC	Restaurant
West:	RS-LD	Residence

Discussion

Parcel/Area Characteristics

The parcel has eighty three (83) feet of frontage along Winyah Drive. Winyah Drive is primarily residentially developed. The subject property contains a single family structure. There are no sidewalks or street lights along Winyah Drive. The surrounding parcels are zoned Residential and Commercial. There are two developed General Commercial District (GC) parcels (restaurants) located north and east of the site. South of the site is an automobile repair business.

Public Services

The subject parcel is within the boundaries of School District 1. Alcorn Middle School is located 1.4 miles southeast of the subject parcel on Fairfield Road. The Eau Claire fire station (number 13) is located 1.8 miles southeast of the subject parcel on North Main Street. There are no fire hydrants located this section of Winyah Drive.

The City of Columbia is the water and sewer service provider for the area.

Plans & Policies

The Comprehensive Plan, "PUTTING THE PIECES IN PLACE", designates this area as Neighborhood Medium Density.

Land Use and Design

Areas include medium-density residential neighborhoods and supporting neighborhood commercial scale development designed in a traditional neighborhood format. These neighborhoods provide a transition from Neighborhood (Low-Density) to more intense Mixed Residential (High-Density) urban environments. Multi-family development should occur near activity centers and within Priority Investment Areas with access to roadways with adequate capacity and multimodal transportation options. Nonresidential development may be considered for location along main road corridors and within a contextually-appropriate distance from the intersection of a primary arterial.

Desired Development Pattern

The primary use within this area is medium density residential neighborhoods designed to provide a mix of residential uses and densities within neighborhoods. Neighborhoods should be connected and be designed using traditional grid or modified grid designs. Non-residential uses

should be designed to be easily accessible to surrounding neighborhoods via multiple transportation modes.

Traffic Impact

No traffic count stations are located on Winyah Drive. The nearest traffic count (Station # 249) located northwest of the site on Monticello Road identifies 9,300 Average Daily Trips (ADT's). Monticello Road is classified as a five lane undivided principal arterial, maintained by SCDOT with a design capacity of 33,600 ADT's. Monticello Road is currently operating at Level of Service (LOS) "A".

There are no planned or programmed improvements for this section of Monticello Road, either from SCDOT or as part of the County's Transportation Penny Program.

Conclusion

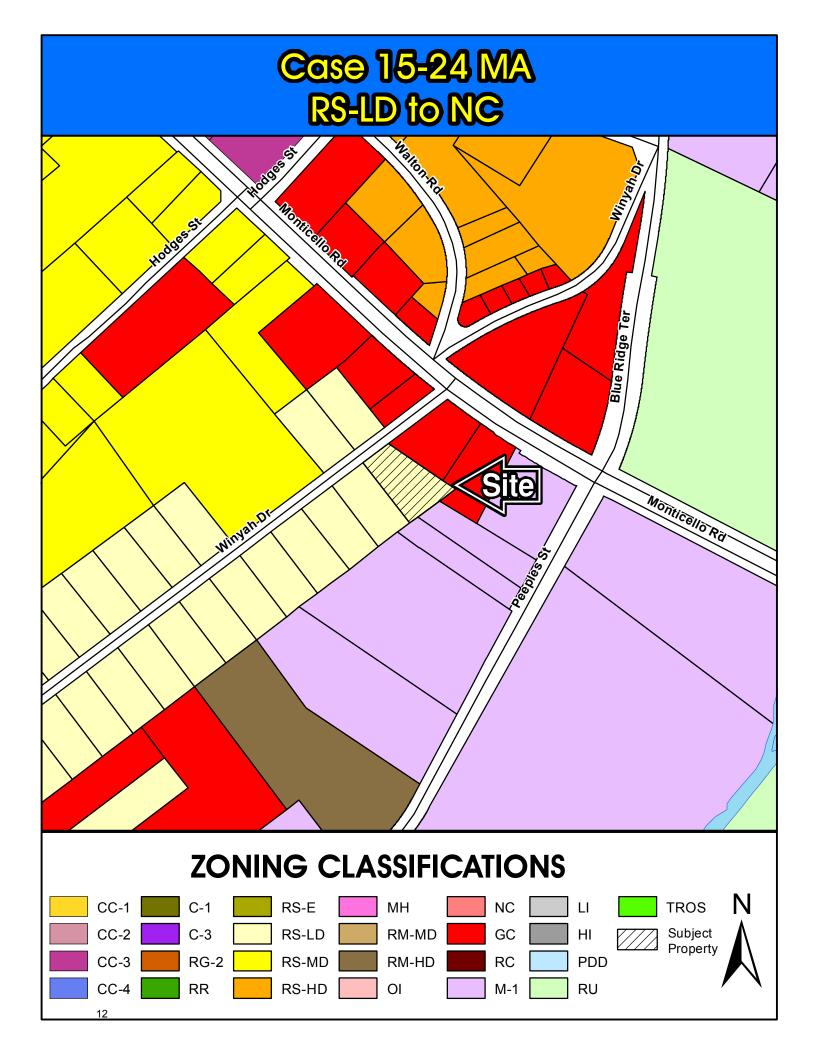
Except for the commercially developed parcels along Monticello Road, the nearby properties along Winyah Drive have remained residentially zoned and developed. The site is not located at an intersection or along a main road corridor. Staff is of the opinion that the request does not comply with the intent of the comprehensive plan, nor would the rezoning be compatible with the immediate surrounding zoning districts, uses and development pattern of the adjacent parcels.

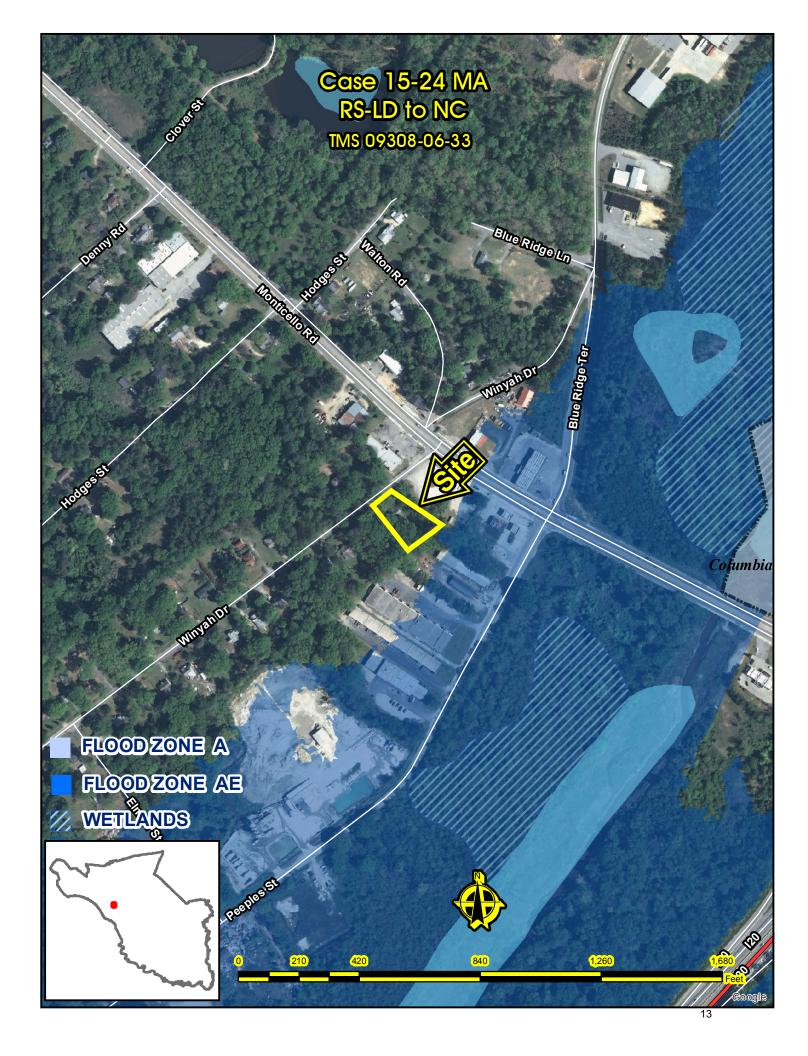
Staff believes that approval of this request would establish an encroachment into the residential development of Winyah Drive. In addition, rezoning this site could set a precedent for the rezoning of other parcels in this vicinity, which would alter the area's residential character.

For these reasons, staff recommends **Disapproval** of this map amendment.

Zoning Public Hearing Date

June 23, 2014






CASE 15-24 MA From RS-LD to NC

TMS# R09308-06-33

1726 Winyah Drive





(Neighborhood Commercial) would permit the introduction of the following uses which were not allowed previously in the original The zoning change from RS-LD (Residential -Low Density) to NC zoning

Group Homes (10 or More)	SE
Rooming and Boarding Houses	SE
Amusement Arcades	Ь
Athletic Fields	SR
Clubs or Lodges (Ord No.054-08HR; 9-16-08)	Ь
Dance Studios and Schools	Ь
Martial Arts Instructional Schools	Ь
Physical Fitness Centers	Ь
Cemeteries, Mausoleums (Ord. 069-10HR)	SR
Community Food Services	Ь
Courts	Ь
Day Care Centers, Adult (Ord. 008- 09HR; 2-17-09)	SR
Day Care, Child, Licensed Center (Ord. 008-09HR; 2-17-09)	SR
Government Offices	Ь
Individual and Family Services, Not Otherwise Listed	Ь
Libraries	Ь
Museums and Galleries	Ь
Nursing and Convalescent Homes	۵
Orphanages	Ь
Places of Worship	Д

Schools, Administrative Facilities	Ь
Schools, Business, Computer and Management Training	Д
Schools, Fine Arts Instruction	Ь
Schools, Junior Colleges	Ь
Schools, Including Public and Private,	Д
Having a Curriculum Similar to Those Given in Public Schools)	
Schools, Technical and Trade (Except Truck Driving)	۵
Accounting, Tax Preparation,	Ь
Bookeeping, and Payroll Services	
Advertising, Public Relations, and	Ь
Related Agencies	
Automatic Teller Machines	Ь
Automobile Parking (Commercial)	Ь
Banks, Finance, and Insurance Offices	SR
Barber Shops, Beauty Salons, and	Ь
Related Services	
Bed and Breakfast Homes/Inns (Ord.	SR
UZU-IUHK; 5-4-1U)	
Computer Systems Design and	Д
Related Services	
Clothing Alterations/Repairs; Footwear	Д
Repairs	

Construction, Building, General Contracting, without Outside Storage	Ъ
Construction, Special Trades, without Outside Storage	Д
Employment Services	Ь
Engineering, Architectural, and Related Services	Ь
Funeral Homes and Services	Ь
Laundromats, Coin Operated	Ь
Laundry and Dry Cleaning Services, Non- Coin Operated	Ь
Legal Services (Law Offices, Etc.)	Ь
Locksmith Shops	Ь
Management, Scientific, and Technical Consulting Services	Д
Massage Therapists	Ь
Medical/Health Care Offices	Ь
Medical, Dental, or Related Laboratories	Ь
Office Administrative and Support Services, Not Otherwise Listed	Ь
Packaging and Labeling Services	Ь
Pet Care Services (Excluding Veterinary Offices and Kennels)	SR
Photocopying and Duplicating Services	Ь
Photofinishing Laboratories	Ь
Photography Studios	Ь
Picture Framing Shops	Ь

Professional, Scientific, and Technical Services, Not Otherwise Listed	٩
Real Estate and Leasing Offices	Ь
Repair and Maintenance Services,	Д
reisoliai alid Houseiloid Goods	
Repair and Maintenance Services, Television, Radio, or Other Consumer	٦
Electronics	
Tanning Salons	Ь
Theaters, Motion Picture, Other Than	SE
Drive-Ins	
Travel Agencies (without Tour Buses	Ь
or Other Vehicles)	
Veterinary Services (Non-Livestock,	SR
May Include Totally Enclosed Kennels	
Operated in Connection with Veterinary	
Services)	
Watch and Jewelry Repair Shops	Ь
Weight Reducing Centers	Ь
Antique Stores (See Also Used	Ь
Merchandise Shops and Pawn Shops)	
Art Dealers	Ь
Arts and Crafts Supply Stores	Ь
Bakeries, Retail	Ь
Bars and Other Drinking Places	SE
Bicycle Sales and Repair	Ь
Book, Periodical, and Music Stores	Ь
Camera and Photographic Sales and	Ь
Service	

Candle Shops	Ь
Candy Stores (Confectionery, Nuts, Etc.)	۵
Caterers, No On Site Consumption	Ь
Clothing, Shoe, and Accessories Stores	Д
Coin, Stamp, or Similar Collectibles Shops	Ь
Computer and Software Stores	Ь
Convenience Stores (with Gasoline Pumps)	Ь
Convenience Stores (without Gasoline Pumps)	Ь
Cosmetics, Beauty Supplies, and Perfume Stores	Д
Department, Variety or General Merchandise Stores	Д
Drugstores, Pharmacies, without Drive- Thru	Ъ
Fabric and Piece Goods Stores	Ь
Florists	Ь
Food Service Contractors	Ь
Food Stores, Specialty, Not Otherwise Listed	Ь
Formal Wear and Costume Rental	Ь
Fruit and Vegetable Markets	Ь
Garden Centers, Farm Supplies, or Retail Nurseries	Ь

Record, Video Lape, and Disc Stores	۵
Restaurants, Cafeterias	Ь
Restaurants, Full Service (Dine-In	Ь
Olliny)	٥
Kestaurants, Limited Service (Delivery Carry Out)	T
Restaurants, Snack and Nonalcoholic	ط
Beverage Stores	
Sporting Goods Stores	Ь
Tobacco Stores	Ь
Used Merchandise Stores	Ь
Video Tape and Disc Rental	Ь
Radio, Television, and Other Similar	SE
Transmitting Towers	
Utility Company Offices	Ь
Warehouses (General Storage,	SR
Enclosed, Not Including Storage of	
Any Hazardous Materials or Waste as	
Determined by Any Agency of the	
Federal, State or Local Government)	



Richland County Planning & Development Services Department

Map Amendment Staff Report

PC MEETING DATE: June 1, 2015 RC PROJECT: 15-25 MA

APPLICANT: Derrick J. Harris Sr.

LOCATION: 7708 Fairfield Road

TAX MAP NUMBER: R12000-02-22 ACREAGE: 1.83 acres

EXISTING ZONING: RU PROPOSED ZONING: GC

PC SIGN POSTING: May 7, 2015

Staff Recommendation

Disapproval

Eligibility for Map Amendment Request

Section 26-52. Amendments

Minimum area for zoning map amendment application. No request for a change in zoning classification shall be considered that involves an area of less than two (2) acres, except changes that involve one of the following:

(b) (2) b. 5.

An addition of GC zoning contiguous to an existing industrial zoning district.

Background

Zoning History

The original zoning as adopted September 7, 1977 was Rural District (RU).

Zoning District Summary

The General Commercial (GC) District is intended to accommodate a variety of commercial and non-residential uses characterized primarily by retail, office, and service establishments oriented primarily to major traffic arteries or extensive areas of predominantly commercial usage.

No minimum lot area, except as required by DHEC. The maximum allowed density for residential uses is sixteen (16) dwelling units per acre.

Based upon a gross density calculation, the maximum number of units for this site is approximately: 29 dwelling units.

Direction	Existing Zoning	Use	
North:	HI	Auto Salvage	
South:	RU	Residence	
East:	RS-MD	Undeveloped	
West:	RU/RU	Undeveloped/Residence	

Discussion

Parcel/Area Characteristics

The site has frontage along Fairfield Road. The site contains a nonresidential structure. There are no sidewalks or streetlights along this Fairfield Road. The surrounding area is characterized by residential uses and undeveloped parcels with some industrial uses. The parcels east of the site are undeveloped. South of the site is a residence. West of the subject parcel is an undeveloped parcel and a residence. North of the site is an auto salvage yard.

Public Services

The Crane Creek fire station (station number 18) is located on Main Street, approximately 1.7 miles northeast of the subject parcel in the Town of Blythewood. The Carolina School for Inquiry is located 1.5 miles south of the subject parcel on Fairfield Road. Records indicate that the parcel is in the City of Columbia's water and sewer service area.

Plans & Policies

Comprehensive Plan

The Comprehensive Plan, "PUTTING THE PIECES IN PLACE", designates this area as Neighborhood Low Density.

Land Use and Design

Areas where low-density residential is the primary use. These areas serve as a transition between Rural and Neighborhood (Medium-Density) areas, and are opportunities for low-density traditional neighborhood development and open space developments that preserve open spaces and natural features. Commercial development should be located within nearby Neighborhood Activity Centers, and may be considered for location along main road corridors and within a contextually-appropriate distance from the intersection of a primary arterial. Places of worship and parks are appropriate institutional uses, but should be designed to mitigate impacts on surrounding neighborhoods. Industrial development with significant community impacts (i.e., noise, exhaust, odor, heavy truck traffic) is discouraged in these areas.

Desired Development Pattern

Lower-density, single-family neighborhood developments are preferred. Open space developments that provide increased densities in trade for the protection of open spaces and recreational areas are also encouraged. Residential developments that incorporate more open spaces and protection of natural areas through the use of natural stormwater management techniques, such as swales, are encouraged. Homes in neighborhoods can be supported by small-scale neighborhood commercial establishments located at primary arterial intersections, preferably within Neighborhood Commercial Activity Centers.

Traffic Characteristics

The 2013 SCDOT traffic count (Station # 189) located south of the subject parcel on Fairfield Road identifies 6,500 Average Daily Trips (ADT's). This section of Fairfield Road is classified as a five lane undivided principal arterial, maintained by SCDOT with a design capacity of 33,600 ADT's. This segment of Fairfield Road is currently operating at Level of Service (LOS) "A".

There are no planned or programmed improvements for this section of Fairfield Road, either through SCDOT or the County Penny Sales Tax program.

Conclusion

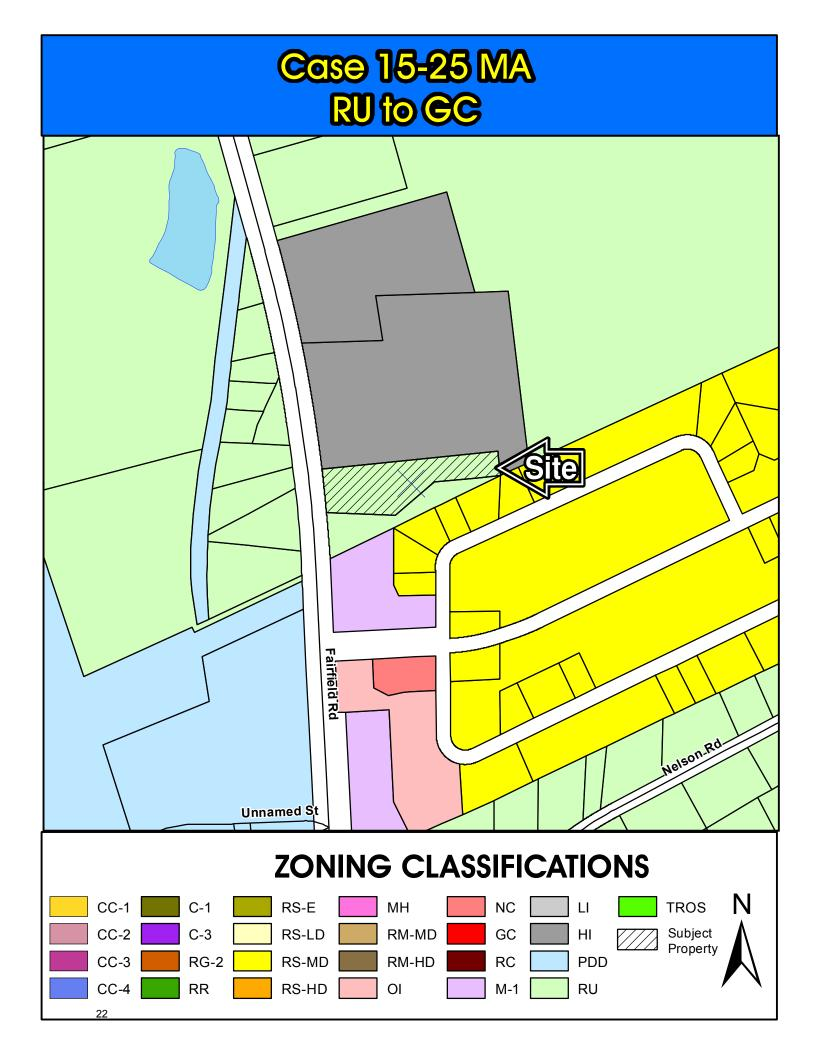
The request is not located at a traffic junction nor is the site near an activity center. As the intent of the GC District is to orient commercial/office activities primarily to major traffic arteries or within areas of commercial/office usage, staff is of the opinion that the request is not in compliance with the purpose statement of the proposed district. Staff also believes that the proposed rezoning would be inconsistent with the objectives of the 2014 Comprehensive Plan as the subject site is not located within a contextually-appropriate distance from the intersection of a primary arterial or proximate to employment centers.

Approval of the rezoning request would be out of character with the existing, surrounding development pattern and zoning districts in the area.

For these reasons, staff recommends **Disapproval** of this map amendment.

Zoning Public Hearing Date

June 23, 2015.





CASE 15-25 MA From RU to GC

TMS# R12000-02-22

7708 Fairfield Road





The zoning change from RU (Rural) to GC (General Commercial) would permit the introduction of the following uses which were not allowed previously in the original zoning

	29
USE TYPES	
Multi-Family, Not Otherwise Listed	Ь
Single-Family, Zero Lot Line, Common	SR
Fraternity and Sorority Houses	Ь
Group Homes (10 or More)	SE
Rooming and Boarding Houses	Ь
Special Congregate Facilities	SE
Amusement or Water Parks,	SR
rali gi oui lus	٥
Alluselliellt Alcades	۱ م
Athletic Fields	Д
Batting Cages	SR
Billiard Parlors	Ь
Bowling Centers	Ь
Clubs or Lodges (Ord No.054-08HR;	۵
Dance Studios and Schools	۵
Go-Cart, Motorcycle and Similar Small	SR
Vehicle Tracks	
Golf Courses	SR
Golf Courses, Miniature	Ь
Golf Driving Ranges (Freestanding)	SR
Marinas and Boat Ramps	Ь
Martial Arts Instructional Schools	۵
Physical Fitness Centers	Ь
Shooting Ranges, Indoor	Ь
Skating Rinks	Ь
Swim and Tennis Clubs	Ь

Ambulance Services, Transport	۵
Animal Shelters	SR
Auditoriums, Coliseums, Stadiums	Д
Colleges and Universities	Ь
Community Food Services	Ь
Courts	Ь
Government Offices	Ь
Hospitals	Ъ
Individual and Family Services, Not	۵
Libraries	Ъ
Museums and Galleries	۵
Nursing and Convalescent Homes	Ь
Places of Worship	Ъ
Post Offices	Ь
Postal Service Processing &	Ь
Distribution	(
Schools, Administrative Facilities	Д
Schools, Business, Computer and	۵
Schools, Fine Arts Instruction	۵
Schools, Junior Colleges	Ь
Schools, Technical and Trade (Except Truck Driving)	Ь
Schools, Truck Driving	۵
Zoos and Botanical Gardens	SR
Accounting, Tax Preparation,	Ь
bookeeping, and Payroll Services	1
Advertising, Public Relations, and Related Agencies	Δ.

Automatic Teller Machines	Ь
Automobile Parking (Commercial)	Ь
Automobile Rental or Leasing	Ь
Automobile Towing, Not Including Storage	۵
Banks, Finance, and Insurance Offices	Ь
Barber Shops, Beauty Salons, and Related Services	Ф
Body Piercing Facilities	SR
Building Maintenance Services, Not Otherwise Listed	۵
Car and Light Truck Washes (See also Truck Washes)	Ь
Carpet and Upholstery Cleaning Services	۵
Computer Systems Design and Related Services	Д
Clothing Alterations/Repairs; Footwear Repairs	۵
Construction, Building, General Contracting, without Outside Storage	ط
Construction, Special Trades, without Outside Storage	Ь
Employment Services	Ь
Engineering, Architectural, and Related Services	Ъ
Exterminating and Pest Control Services	Д
Funeral Homes and Services	Ь
Furniture Repair Shops and Upholstery	Ь
Hotels and Motels	Ь

Janitorial Services	Ь
Laundromats, Coin Operated	Ь
Laundry and Dry Cleaning Services, Non-	۵
Coin Operated	
Legal Services (Law Offices, Etc.)	Ь
Linen and Uniform Supply	۵
Locksmith Shops	Ъ
Management, Scientific, and Technical Consulting Services	Ф
Massage Therapists	Ь
Medical/Health Care Offices	Ь
Medical, Dental, or Related Laboratories	Ф
Motion Picture Production/Sound Recording	Ф
Office Administrative and Support Services, Not Otherwise Listed	Ф
Packaging and Labeling Services	Ъ
Pet Care Services (Excluding Veterinary Offices and Kennels)	Д
Photocopying and Duplicating Services	Ь
Photofinishing Laboratories	Ь
Photography Studios	Ь
Picture Framing Shops	Ь
Professional, Scientific, and Technical Services, Not Otherwise Listed	۵
Publishing Industries	Ь
Real Estate and Leasing Offices	Ь
Rental Centers, with Outside Storage	SR
Rental Centers, without Outside	۵
Storage	

Repair and Maintenance Services, Appliance and Electronics	SR
Repair and Maintenance Services, Automobile, Minor	Ь
Repair and Maintenance Services, Home	Ь
and Garden Equipment	
Repair and Maintenance Services, Personal and Household Goods	Ь
Repair and Maintenance Services, Television, Radio, or Other Consumer	Ь
Electronics Research and Development Services	Р
Security and Related Services	Ь
Tanning Salons	Ь
Tattoo Facilities (Ord 010-07HR; 2-20-07) and (Ord No. 054-08HR; 9-16-08)	Ь
Taxidermists	Ь
Theaters, Live Performances	Р
Theaters, Motion Picture, Other Than Drive-Ins	Ь
Theaters, Motion Picture, Drive-Ins	SE
Travel Agencies (without Tour Buses or Other Vehicles)	Ь
Traveler Accommodations, Not Otherwise Listed	Ь
Truck (Medium and Heavy) Washes	Ь
Veterinary Services (Non-Livestock, May Include Totally Enclosed Kennels	Ь
Operated in Connection with Veterinary Services)	
Watch and Jewelry Repair Shops	Р

Weight Redu	Weight Reducing Centers	Ь
Antique Store	Antique Stores (See Also Used	Ь
Merchandise Shops	Shops and Pawn Shops)	
Appliance Stores	ores	Ь
Art Dealers		Ь
Arts and Craf	Arts and Crafts Supply Stores	Ь
Auction Houses	ses	Ь
Automotive Parts	Parts and Accessories	Ь
	-	(
Bakeries, Retail		Д
Bars and Oth	Other Drinking Places	SR
Bicycle Sales and Repair	and Repair	Ь
Boat and RV	Boat and RV Dealers, New and Used	Ь
Book, Periodical,	ical, and Music Stores	Ь
Building Supp Storage	Supply Sales with Outside	Ь
	Supply Sales without Outside	۵
Camera and Service	and Photographic Sales and	Ь
Candle Shops	S	Ь
Candy Stores Etc.)	Candy Stores (Confectionery, Nuts, Etc.)	۵
Caterers, No	No On Site Consumption	Ь
Clothing, Sho Stores	Shoe, and Accessories	۵
Coin, Stamp, Shops	Stamp, or Similar Collectibles	Ь
Computer an	Computer and Software Stores	Ь
Convenience Pumps)	Convenience Stores (with Gasoline Pumps)	Ь
Convenience Pumps)	Convenience Stores (without Gasoline Pumps)	Ь

Cosmetics, Beauty Supplies, and Perfume Stores	ط
Department, Variety or General Merchandise Stores	Ф
Direct Selling Establishments, Not Otherwise Listed	۵
Drugstores, Pharmacies, with Drive- Thru	Ъ
Drugstores, Pharmacies, without Drive- Thru	ط
Electronic Shopping and Mail Order Houses	Д
Fabric and Piece Goods Stores	Ь
Flea Markets, Indoor	Ь
Flea Markets, Outdoor	Ь
Floor Covering Stores	Ь
Florists	Ь
Food Service Contractors	Ь
Food Stores, Specialty, Not Otherwise Listed	Ь
Formal Wear and Costume Rental	Ь
Fruit and Vegetable Markets	Ь
Fuel Sales (Non- Automotive)	
Furniture and Home Furnishings	Ь
Garden Centers, Farm Supplies, or Retail Nurseries	۵
Gift, Novelty, Souvenir, or Card Shops	Ь
Grocery/Food Stores (Not Including Convenience Stores)	۵
Hardware Stores	Р

Health and Personal Care Stores, Not Otherwise Listed	۵
Hobby, Toy, and Game Stores	Ь
Home Centers	Ь
Home Furnishing Stores, Not	Ь
Otherwise	
Jewelry, Luggage, and Leather Goods	Ь
(May Include Repair)	(
Liquor Stores	Ь
Manufactured Home Sales	SR
Meat Markets	Ь
Miscellaneous Retail Sales – Where Not	Д
Listed Elsewhere, and Where All Sales	
and Services are Conducted within an	
Enclosed Building	
Motor Vehicle Sales – Car and Truck –	Д
New and Used	
Motorcycle Dealers, New and Used	Ъ
Musical Instrument and Supplies	Ь
Stores (May Include Instrument Repair)	
News Dealers and Newsstands	Ь
Office Supplies and Stationery Stores	Ь
Optical Goods Stores	Ь
Outdoor Power Equipment Stores	Ь
Paint, Wallpaper, and Window	Д
Treatment	
Sales	
Pawnshops	Р

Pet and Pet Supplies Stores	Ь
Record, Video Tape, and Disc Stores	Ь
Restaurants, Cafeterias	Ь
Restaurants, Full Service (Dine-In Only)	Ь
Restaurants, Limited Service	Ъ
(Delivery, Carry Out)	
Restaurants, Limited Service (Drive-Thru)	۵
Restaurants, Snack and Nonalcoholic	Ъ
Beverage Stores	
Service Stations, Gasoline	Ь
Sporting Goods Stores	Ь
Television, Radio or Electronic Sales	Ь
Tire Sales	Ь
Tobacco Stores	Ь
Truck Stops	Ь
Used Merchandise Stores	Ь
Video Tape and Disc Rental	Ь
Warehouse Clubs and Superstores	Ь
Apparel, Piece Goods, and Notions	Ь
Beer/Wine/Distilled Alcoholic	SR
beverages	c
books, Periodicals, and Newspapers	٦
Drugs and Druggists' Sundries	SR
Durable Goods, Not Otherwise Listed	SR
Electrical Goods	SR
Flowers, Nursery Stock, and Florist	۵
Furniture and Home Furnishings	SR
Groceries and Related Products	Ь

Hardware	Д
Jewelry, Watches, Precious Stones	Ь
Lumber and Other Construction Materials	SR
Machinery, Equipment and Supplies	SR
Market Showrooms (Furniture,	SR
Apparel, Etc.)	
Motor Vehicles, New Parts and Supplies	SR
Motor Vehicles, Tires and Tubes	SR
Motor Vehicles, Used Parts and Supplies	
Nondurable Goods, Not Otherwise	SR
Listed	
Paints and Varnishes	SR
Paper and Paper Products	Ь
Petroleum and Petroleum Products	
Plumbing & Heating Equipment and Supplies	SR
Professional and Commercial	d
Equipment and Supplies	
Sporting and Recreational Goods and	Ь
Supplies (Except Sporting Firearms and	
Ammunition)	
Sporting Firearms and Ammunition	SR
Tobacco and Tobacco Products	SR
Toys and Hobby Goods and Supplies	Ь
Bus Facilities, Interurban	Ь
Bus Facilities, Urban	Ь
Charter Bus Industry	Ь

Courier Services, Substations	Ъ
Limousine Services	Ь
Radio and Television Broadcasting	Д
Facilities (Except Towers)	۵
Scenic and Sightseeing Transportation	٩
Sewage Treatment Facilities, Private	
Taxi Service Terminals	Ь
Truck Transportation Facilities	
Utility Company Offices	Ь
Utility Service Facilities (No Outside	Ь
Storage)	
Warehouses (General Storage,	SR
Enclosed, Not Including Storage of	
Any Hazardous Materials or Waste as	
Determined by Any Agency of the	
Federal, State or Local Government)	
Warehouses, Self-Storage	SR
Warehouses, Self-Storage	SR
Bakeries, Manufacturing	Ь
Computer, Appliance, and Electronic	۵
Products	
Medical Equipment and Supplies	Ь
Printing and Publishing	Ь
Signs	Ь
Sexually Oriented Businesses	SR
Buildings, High Rise, 4 or 5 Stories	SR
Buildings, High Rise, 6 or More Stories	SE



Map Amendment Staff Report

PC MEETING DATE: June 1, 2015 RC PROJECT: 15-26 MA

APPLICANT: Jeff & Jodi Salter

LOCATION: 2304 Clemson Road

TAX MAP NUMBER: R20200-01-11

ACREAGE: 5 acres
EXISTING ZONING: RS-MD
PROPOSED ZONING: OI

PC SIGN POSTING: May 7, 2015

Staff Recommendation

Approval

Background

Zoning History

The original zoning as adopted September 7, 1977 was Residential Single-family Medium Density District (RS-2). With the adoption of the 2005 Land Development Code the RS-2 District was designated Residential Single-Family Medium Density District (RS-MD).

Zoning History for the General Area

The Office and Institutional District (OI) parcel west of the subject site was approved under Ordinance No. 046-13HR (case number 13-19MA).

The Neighborhood Commercial District (NC) parcel east of the subject site was approved under Ordinance No. 008-12HR (case number 12-03MA).

The Neighborhood Commercial District (NC) parcels further east of the subject site were approved under Ordinance No. 073-07HR (case number 07-31MA).

The Planned Development District (PDD) southwest of the subject site was approved under Ordinance No. 060-03HR (case number 04-07MA)

Zoning District Summary

The Office and Institutional District (OI) is intended to accommodate office, institutional, and certain types of residential uses in an area whose characteristics are neither general commercial nor exclusively residential in nature. Certain related structures and uses required to serve the needs of the area are permitted outright or are permitted as special exceptions subject to restrictions and requirements.

No minimum lot area, except as determined by DHEC.

Direction	Existing Zoning	Use
North:	RU	Undeveloped
South:	RU/NC	Residence/Doctors Office
East:	RU	Undeveloped
West:	OI	Continued care retirement facility

Discussion

Parcel/Area Characteristics

The parcel contains two hundred and forty eight (248) feet of frontage along Clemson Road, is heavily wooded with little slope and contains a single family residential structure. Clemson Road is a five lane undivided Minor Arterial with sidewalks. The immediate area is primarily characterized by residential, commercial, institutional and office uses. West of the subject parcel is a fully-developed, continued care retirement facility. East of the subject parcel is an undeveloped and wooded parcel. South of the subject parcel are residences and a medical office. The parcel north of the site is undeveloped.

Public Services

The subject parcels are within the boundaries of School District Two. Killian Elementary School is .36 miles west of the subject parcel on Clemson Road. Water and sewer service would be provided by the City of Columbia. There is one fire hydrant located south of the property on Clemson Road. The Elders Pond fire station (station number 34) is located on Elders Pond Drive, approximately .85 miles northeast of the subject parcel.

Plans & Policies

Comprehensive Plan

The updated Richland County Comprehensive Plan, "PUTTING THE PIECES IN PLACE", designates this area as **Neighborhood Activity Center**.

Land Use and Design

A Neighborhood Activity Center should provide the commercial and institutional uses necessary to support the common day-to-day demands of the surrounding neighborhood for goods and services. The Neighborhood Activity Center should also supply limited local office space demanded by neighborhood businesses, and may provide medium-density housing for the neighborhood, conveniently located near the center's shopping and employment. A grocery store or drug store will normally be the principal establishment in neighborhood activity centers, but could also include restaurants, coffee shops, dry cleaners, small banking facilities, and other convenience retail.

Traffic Characteristics

The 2013 SCDOT traffic count (Station # 442) located west of the subject parcel on Clemson Road identifies 21,300 Average Daily Trips (ADT's). Clemson Road is classified as a five lane undivided minor arterial, maintained by SCDOT with a design capacity of 24,800 ADT's. Clemson Road is currently operating at Level of Service (LOS) "C".

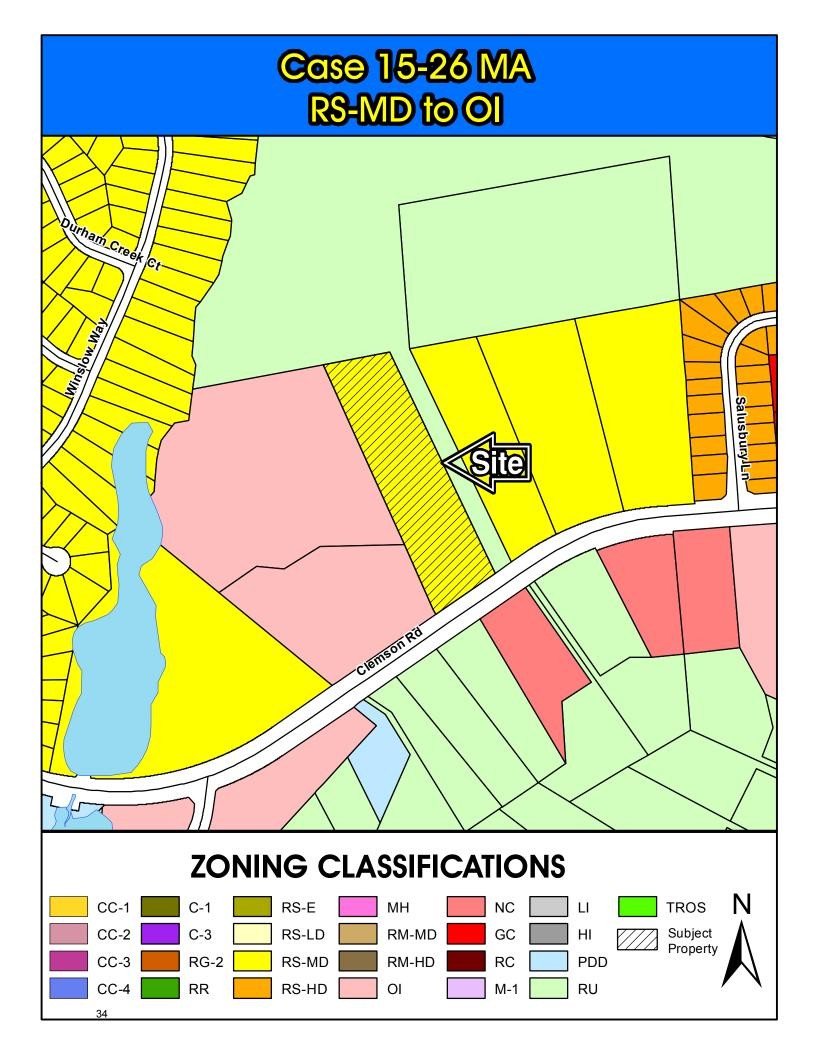
There are no planned or programmed improvements for this section of Clemson Road.

Conclusion

Staff believes the proposed request will meet the intended land use and design for the area, as identified in the purpose statement for the OI zoning district and 2014 Comprehensive Plan. It is also staff's opinion that the requested zoning is in character and compatible with the zoning and existing uses of the adjacent parcels and developments.

For these reasons, the staff recommends Approval of this map amendment.

Zoning Public Hearing Date






CASE 15-26 MA From RS-MD to OI

TMS# R20200-01-11

2304 Clemson Road





(Office/Institutional) would permit the introduction of the following uses The zoning change from RS-MD (Residential Medium Density) to OI which were not allowed previously in the original zoning

USE TYPES	Ю
Continued Care Retirement Communities	SR
Dormitories	SE
Fraternity and Sorority Houses	Ь
Group Homes (10 or More)	SE
Rooming and Boarding Houses	SE
Special Congregate Facilities	SE
Athletic Fields	Ь
Clubs or Lodges (Ord No.054-08HR; 9-16-08)	Ь
Dance Studios and Schools	Ь
Martial Arts Instructional Schools	Ь
Physical Fitness Centers	Ь
Ambulance Services, Transport	Ь
Auditoriums, Coliseums, Stadiums	Ь
Cemeteries, Mausoleums (Ord. 069-10HR)	SR
Colleges and Universities	Ь
Community Food Services	Ь
Courts	Ь
Day Care Centers, Adult (Ord. 008-09HR; 2-17-09)	SR
Day Care, Child, Licensed Center (Ord. 008-09HR; 2-17-09)	SR
Government Offices	Ь
Hospitals	Ь

Individual and Family Services, Not Otherwise Listed	Ь
Libraries	Ь
Museums and Galleries	Ь
Nursing and Convalescent Homes	Ь
Orphanages	Ь
Places of Worship	Ь
Post Offices	Ь
Schools, Administrative Facilities	Ь
Schools, Business, Computer and Management Training	Ь
Schools, Fine Arts Instruction	Ь
Schools, Junior Colleges	Ь
Schools, Including Public and Private,	Д
Having a Curriculum Similar to	
Schools Technical and Trade (Excent	۵
Truck Driving)	•
Zoos and Botanical Gardens	SE
Accounting, Tax Preparation,	Ъ
Bookeeping, and Payroll Services	
Advertising, Public Relations, and Related Agencies	۵
Automatic Teller Machines	۵
Automobile Parking (Commercial)	Ъ
Banks, Finance, and Insurance Offices	Ь
Barber Shops, Beauty Salons, and Related Services	۵
Bed and Breakfast Homes/Inns (Ord.	SR

020-10HR; 5-4-10)	
Computer Systems Design and Related Services	۵
Clothing Alterations/Repairs; Footwear Repairs	۵
Construction, Building, General Contracting, without Outside Storage	۵
Construction, Special Trades, without Outside Storage	۵
Employment Services	Ь
Engineering, Architectural, and Related Services	۵
Funeral Homes and Services	Ь
Kennels	SR
Laundry and Dry Cleaning Services, Non- Coin Operated	Ъ
Legal Services (Law Offices, Etc.)	Д
Management, Scientific, and Technical Consulting Services	۵
Massage Therapists	Ь
Medical/Health Care Offices	Д
Medical, Dental, or Related Laboratories	Ь
Office Administrative and Support Services, Not Otherwise Listed	۵
Packaging and Labeling Services	Ь
Pet Care Services (Excluding Veterinary Offices and Kennels)	Ь
Photocopying and Duplicating Services	Ь
Photofinishing Laboratories	Ь
Photography Studios	Ь
Picture Framing Shops	Д
Professional, Scientific, and Technical	Ъ

Services, Not Otherwise Listed	
Real Estate and Leasing Offices	Ь
Research and Development Services	SR
Travel Agencies (without Tour Buses or Other Vehicles)	Д
Veterinary Services (Non-Livestock,	SR
May Include Totally Enclosed Kennels Operated in Connection with Veterinary	
Services)	
Watch and Jewelry Repair Shops	Ь
Weight Reducing Centers	Ь
Antique Stores (See Also Used Merchandise Shops and Pawn Shops)	Ь
Art Dealers	Ь
Bars and Other Drinking Places	SE
Book, Periodical, and Music Stores	Ь
Caterers, No On Site Consumption	Ь
Drugstores, Pharmacies, with Drive- Thru	Д
Drugstores, Pharmacies, without Drive- Thru	Ь
Office Supplies and Stationery Stores	Ь
Optical Goods Stores	Ь
Restaurants, Cafeterias	Ь
Restaurants, Full Service (Dine-In Only)	Ь
Restaurants, Limited Service (Delivery, Carry Out)	Д
Restaurants, Snack and Nonalcoholic Beverage Stores	Д
Courier Services, Substations	Ь
Radio and Television Broadcasting Facilities (Except Towers)	Ь
Radio, Television, and Other Similar Transmitting Towers	SE

33 ()	(
Utility Company Offices	Р
Warehouses (General Storage,	SR
Enclosed, Not Including Storage of Any	
Hazardous Materials or Waste as	
Determined by Any Agency of the	
Federal, State or Local Government)	
Buildings, High Rise, 4 or 5 Stories	SR
Buildings, High Rise, 6 or More Stories	SE



Map Amendment Staff Report

PC MEETING DATE: June 1, 2015 RC PROJECT: 15-27 MA

APPLICANT: Robert F. Berger

LOCATION: 4154 Hardscrabble Road

TAX MAP NUMBER: R20200-03-30

ACREAGE: 3.53
EXISTING ZONING: RU
PROPOSED ZONING: NC

PC SIGN POSTING: May 7, 2015

Staff Recommendation

Approval

Background

Zoning History

The current zoning, Rural Density (RU), reflects the original zoning as adopted September 7, 1977.

Zoning History for the General Area

The Neighborhood Commercial District (NC) parcel south west of the site was approved on April 24th, 2001under Ordinance No. 24-01HR (case number 01-15MA).

Zoning District Summary

The Neighborhood Commercial District (NC) is intended to accommodate commercial and service uses oriented primarily to serving the needs of persons who live or work in nearby areas. This district is designed to be located within or adjacent to residential neighborhoods where large commercial uses are inappropriate, but where small neighborhood oriented businesses are useful and desired.

New structures in the Neighborhood Commercial District (NC) shall have a building footprint of not more than 6,000 square feet. The gross floor area of new structures shall not exceed 12,000 square feet. Existing structures shall not be expanded to exceed a footprint or gross floor area of 12,000 square feet.

Direction	Existing Zoning	Use
North:	RU	Residence
South:	RU/RU	Private Park/ Residence
East:	RU	Undeveloped
West:	RU	Place of Worship

Discussion

Parcel/Area Characteristics

The parcel has frontage along Hardscrabble Road. The subject parcel is contains a residence with a gentle slope. The immediate area is characterized by institutional and residential uses, with no sidewalks or streetlights in the vicinity. Contiguous east of the subject parcel is an undeveloped parcel and north is a residence. The parcels south contain a private park and a residence. West of the subject parcel is a place of worship. The parcel is approximately a quarter mile south from the intersection of Clemson Road and Hardscrabble Road, which is designated as a Neighborhood Activity Center in the 2014 Comprehensive Plan.

Public Services

The subject parcel is within the boundaries of School District Two. Killian Elementary School is located .78 miles west of the subject parcel. The Elders Pond fire station (number 34) is located .89 miles north of the subject parcel on Elders Pond Drive. There is a fire hydrant located south of the site along Hardscrabble Road. The proposed map amendment would not negatively impact public services or traffic. Water and sewer is provided by the City of Columbia.

Plans & Policies

2014 Comprehensive Plan

The 2014 Richland County Comprehensive Plan, "PUTTING THE PIECES IN PLACE", designates this area as **Neighborhood Activity Center**.

Land Use and Design

A Neighborhood Activity Center should provide the commercial and institutional uses necessary to support the common day-to-day demands of the surrounding neighborhood for goods and services. The Neighborhood Activity Center should also supply limited local office space demanded by neighborhood businesses, and may provide medium-density housing for the neighborhood, conveniently located near the center's shopping and employment. A grocery store or drug store will normally be the principal establishment in neighborhood activity centers, but could also include restaurants, coffee shops, dry cleaners, small banking facilities, and other convenience retail.

Traffic Characteristics

The 2013 SCDOT traffic count (Station # 428) located adjacent to the subject parcel on Hard Scrabble Road identifies 17,800 Average Daily Trips (ADT's). This segment of Hard Scrabble Road is classified as a two lane undivided minor arterial, maintained by SCDOT with a design capacity of 10,800 ADT's. Hard Scrabble Road is currently operating at Level of Service (LOS) "F".

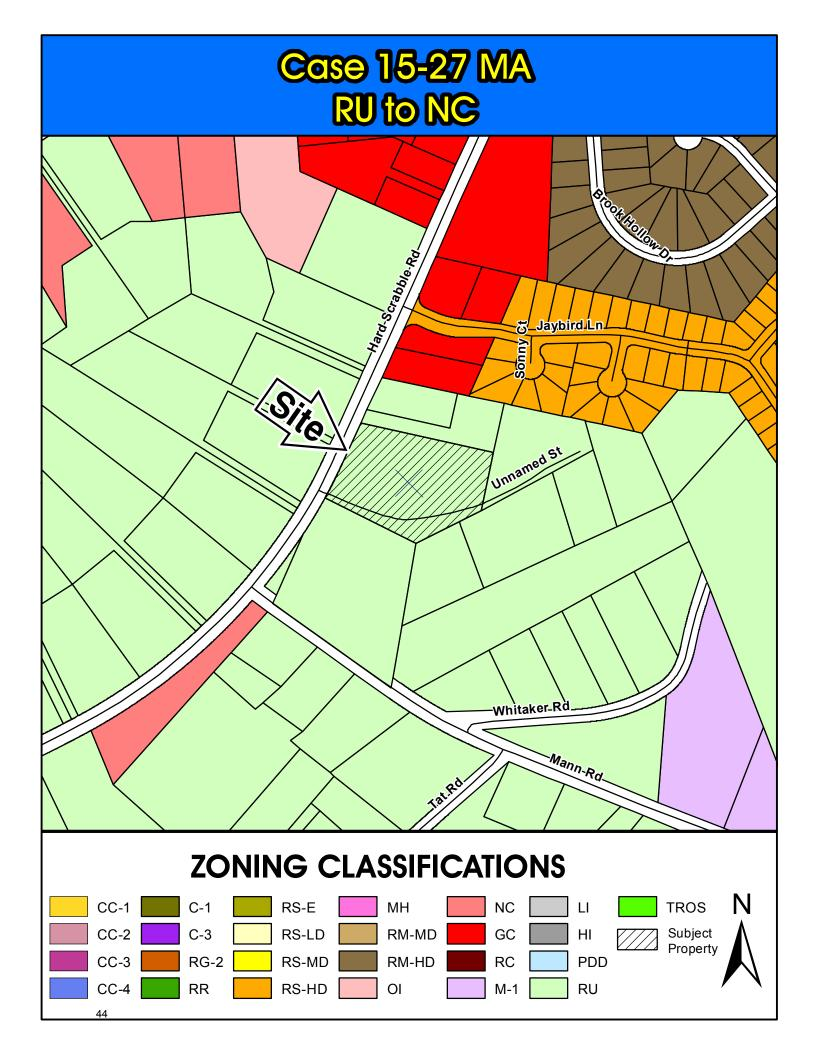
Hard Scrabble Road is scheduled to be widened from Farrow Road to Kelly Mill Road as part of the County Penny Sales Tax program. Construction is expected to begin in 2015 or early 2016 and last for approximately 24 months. The proposed design calls for a five lane (four travel lanes and one center turn lane) section with sidewalks.

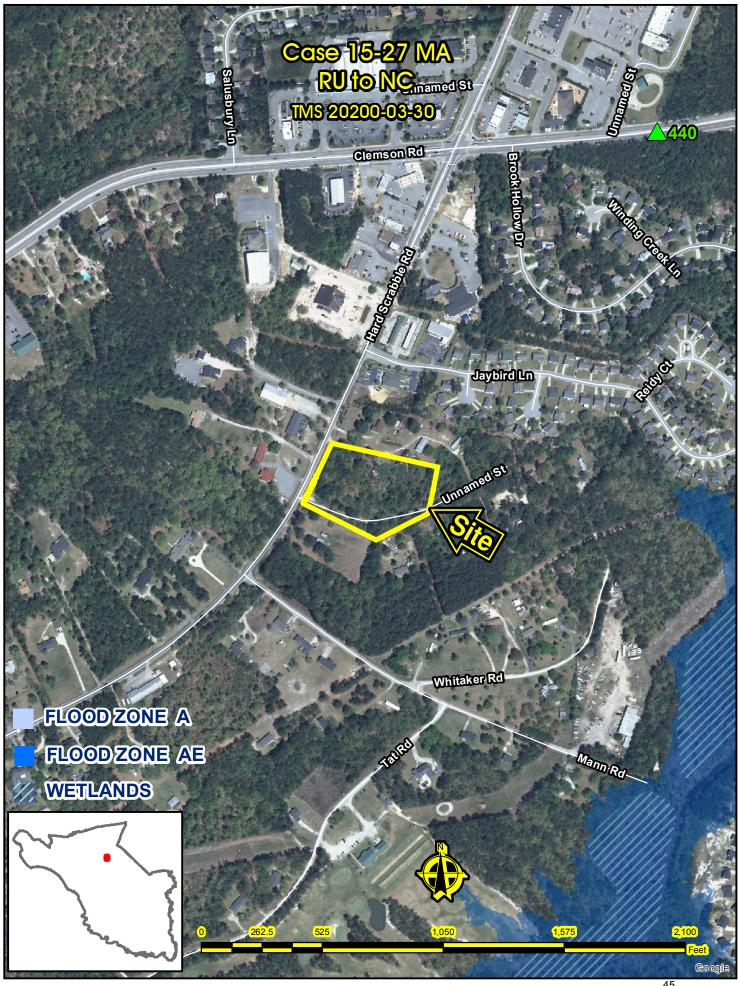
Conclusion

The surrounding properties are zoned Rural, but with a mix of residential and institutional uses. The proposed amendment meets the intent of the zoning district and is in compliance with the design and land use characteristics described in the 2014 Comprehensive Plan. With the scheduled Hard Scrabble Road widening and addition of sidewalks and streetlamps, staff feels that this would significantly change the character of the immediate area making it more suitable for neighborhood scale commercial uses, in line with the "Neighborhood Activity Center" future land use designation.

For these reasons, staff recommends **Approval** of this map amendment.

Zoning Public Hearing Date





CASE 15-27 MA From RU to OI

TMS# R20200-03-30

4154 Hardscrabble Road





The zoning change from RU (Rural) to RC (Rural Commercial) would permit the introduction of the following uses which were not allowed previously in the original zoning

USE TYPES	ر 2
Residential Uses	
Group Homes (10 or More)	SE
Rooming and Boarding Houses	ЗS
Accessory Uses and Structures	
Recreational Uses	
Amusement Arcades	d
Clubs or Lodges (Ord No.054-08HR; 9-16-08)	d
Dance Studios and Schools	۵
Martial Arts Instructional Schools	Ъ
Physical Fitness Centers	Ь
Institutional, Educational and Civic Uses	
Community Food Services	d
Courts	d
Individual and Family Services, Not Otherwise Listed	d
Libraries	Ъ
Museums and Galleries	d
Nursing and Convalescent Homes	d
Orphanages	d
Places of Worship	d
Post Offices	d
Schools, Administrative Facilities	Ь
Schools, Business, Computer and Management Training	۵
Schools, Fine Arts Instruction	Ь

Schools, Junior Colleges	Д
Schools, Including Public and Private, Having a Curriculum Similar to Those Given in Public Schools)	Ь
Schools, Technical and Trade (Except Truck Driving)	Ь
Accounting, Tax Preparation, Bookeeping, and Payroll Services	۵
Advertising, Public Relations, and Related Agencies	Ь
Automatic Teller Machines	Ь
Automobile Parking (Commercial)	Ь
Banks, Finance, and Insurance Offices	SR
Barber Shops, Beauty Salons, and Related Services	Д
Computer Systems Design and Related Services	Ь
Clothing Alterations/Repairs; Footwear Repairs	Ь
Construction, Building, General Contracting, without Outside Storage	Ь
Construction, Special Trades, without Outside Storage	Д
Employment Services	Д
Engineering, Architectural, and Related Services	Ь
Funeral Homes and Services	Ь
Laundromats, Coin Operated	Р

Legal Services (Law Offices, Etc.) Locksmith Shops Management, Scientific, and Technical Consulting Services	
Locksmith Shops Management, Scientific, and Technical Consulting Services	Р
Management, Scientific, and Technical Consulting Services	Ь
	Ь
Massage Therapists	Ь
Medical/Health Care Offices	Ь
Medical, Dental, or Related Laboratories	Ь
Office Administrative and Support Services, Not Otherwise Listed	Ь
Packaging and Labeling Services	Ь
Pet Care Services (Excluding Veterinary Offices and Kennels)	SR
Photocopying and Duplicating Services	Ь
Photofinishing Laboratories	Ь
Photography Studios	Ь
Picture Framing Shops	Р
Professional, Scientific, and Technical Services, Not Otherwise Listed	Ь
Real Estate and Leasing Offices	Р
Repair and Maintenance Services, Personal and Household Goods	Ь
Repair and Maintenance Services,	Ь
Television, Radio, or Other Consumer Electronics	
Tanning Salons	Ь
Theaters, Motion Picture, Other Than Drive-Ins	SE

Travel Agencies (without Tour Buses or Other Vehicles)	۵
Veterinary Services (Non-Livestock, May Include Totally Enclosed Kennels Operated in Connection with Veterinary Services)	SR
Watch and Jewelry Repair Shops	Ь
Weight Reducing Centers	Р
Retail Trade and Food Services	
Antique Stores (See Also Used Merchandise Shops and Pawn Shops)	Ь
Art Dealers	Ь
Arts and Crafts Supply Stores	Ь
Bakeries, Retail	Р
Bars and Other Drinking Places	SE
Bicycle Sales and Repair	Р
Book, Periodical, and Music Stores	Р
Camera and Photographic Sales and	Ь
Service	
Candle Shops	Р
Candy Stores (Confectionery, Nuts,	Ь
Caterers, No On Site Consumption	Ь
Clothing, Shoe, and Accessories	Ь
Stores	
Coin, Stamp, or Similar Collectibles	Ь
Shops	
Computer and Software Stores	Р
Convenience Stores (with Gasoline	Ь
Pumps)	

Convenience Stores (without Gasoline	Ь
Cosmetics, Beauty Supplies, and	Д
Perfume Stores	•
Department, Variety or General	Ь
Merchandise Stores	
Drugstores, Pharmacies, without	Ф
Fabric and Piece Goods Stores	Ь
Florists	Ь
Food Service Contractors	Д
Food Stores, Specialty, Not Otherwise	Ь
Listed	4
Formal Wear and Costume Rental	Ь
Fruit and Vegetable Markets	۵
Garden Centers, Farm Supplies, or	Д
Gift, Novelty, Souvenir, or Card Shops	Ь
Grocery/Food Stores (Not Including	Ь
Convenience Stores)	
Hardware Stores	۵
Health and Personal Care Stores, Not	Ь
Otherwise Listed	
Hobby, Toy, and Game Stores	Д
Home Centers	
Home Furnishing Stores, Not	Ь
	(
Jewelry, Luggage, and Leather Goods (May Include Repair)	Д

Manufactured Home Sales Meat Markets Miscellaneous Retail Sales – Where Not Listed Elsewhere, and Where All Sales and Services are Conducted within an Enclosed Building Musical Instrument and Supplies Stores (May Include Instrument Repair) News Dealers and Newsstands Optical Goods Stores Paint, Wallpaper, and Window Treatment Sales Pet and Pet Supplies Stores Restaurants, Cafeterias Restaurants, Limited Service (Delivery, Carry Out) Restaurants, Snack and Nonalcoholic Beverage Stores Sporting Goods Stores Sporting Goods Stores Tobacco Stores Used Merchandise Stores Video Tape and Disc Rental	Liquor Stores	Д
Markets Ilaneous Retail Sales – Where sted Elsewhere, and Where All and Services are Conducted and Services are Conducted and Enclosed Building all Instrument and Supplies (May Include Instrument) Supplies and Stationery Stores (May Include Instrument Stores all Goods Stores and Stationery Stores all Goods Stores and Window ment Sales and Disc Stores and Pet Supplies Stores and Disc Stores are Supplies Stores (Dine-In urants, Cafeterias urants, Cafeterias urants, Limited Service (Dine-In urants, Limited Service (Dine-In urants, Snack and Nonalcoholic age Stores age Stores and Stores and Stores and Disc Rental	Manufactured Home Sales	
laneous Retail Sales – Where sted Elsewhere, and Where All and Services are Conducted and Services are Conducted and Enclosed Building al Instrument and Supplies so (May Include Instrument) Supplies and Stationery Stores Supplies and Stationery Stores all Goods Stores and Window ment Sales and Pet Supplies Stores and Pet Supplies Stores and Pet Supplies Stores and Pet Supplies Stores are surants, Cafeterias urants, Cafeterias urants, Limited Service (Dine-In urants, Snack and Nonalcoholic age Stores ang Goods Stores ang Goods Stores ang Goods Stores ang Goods Stores and Disc Rental	Meat Markets	Ь
and Services are Conducted an Enclosed Building al Instrument and Supplies s (May Include Instrument r) Dealers and Newsstands Supplies and Stationery Stores al Goods Stores Wallpaper, and Window nent Sales Id Pet Supplies Stores d, Video Tape, and Disc Stores urants, Cafeterias urants, Full Service (Dine-In urants, Limited Service ery, Out) urants, Snack and Nonalcoholic age Stores ng Goods Stores ng Goods Stores co Stores Merchandise Stores Tape and Disc Rental	Miscellaneous Retail Sales – Where Not Listed Elsewhere, and Where All	Ь
al Instrument and Supplies (May Include Instrument (r) Dealers and Newsstands Supplies and Stationery Stores Supplies and Stationery Stores (Supplies and Stationery Stores (Mallpaper, and Window ment Sales (Mallpaper, and Window ment Sales (Mallpaper, and Window ment Sales (Mallpaper, and Mindow ment Sales (Marchandise Stores (Dine-In urants, Cafeterias urants, Limited Service (Dine-In urants, Limited Service ery, Out) urants, Snack and Nonalcoholic age Stores ng Goods Stores co Stores Merchandise Stores Tape and Disc Rental	Sales and Services are Conducted within an Enclosed Building	
Dealers and Newsstands Supplies and Stationery Stores Il Goods Stores Wallpaper, and Window nent Sales Id Pet Supplies Stores Id Video Tape, and Disc Stores In Video Tape, and Disc Stores In Service (Dine-In In Service (Dine-In In Service and Nonalcoholic age Stores In Goods Stores	$\overline{}$	Д
Supplies and Stationery Stores al Goods Stores Wallpaper, and Window nent Sales Id Pet Supplies Stores Id, Video Tape, and Disc Stores Lurants, Cafeterias Lurants, Full Service (Dine-In urants, Limited Service ery, Out) urants, Snack and Nonalcoholic age Stores Ing Goods Stores Rerchandise Stores Merchandise Stores Tape and Disc Rental	News Dealers and Newsstands	Ь
Wallpaper, and Window ment Sales Id Pet Supplies Stores Id, Video Tape, and Disc Stores Intrants, Cafeterias Intrants, Full Service (Dine-In Urants, Limited Service ery, Out) Urants, Snack and Nonalcoholic age Stores Ing Goods Stores Rechandise Stores Merchandise Stores Tape and Disc Rental	Office Supplies and Stationery Stores	Ь
Wallpaper, and Window nent Sales Id Pet Supplies Stores Id, Video Tape, and Disc Stores Lirants, Cafeterias urants, Full Service (Dine-In urants, Limited Service ery, Out) urants, Snack and Nonalcoholic age Stores Ing Goods Stores Rerchandise Stores Tape and Disc Rental	Optical Goods Stores	Ь
nd Pet Supplies Stores d, Video Tape, and Disc Stores urants, Cafeterias urants, Full Service (Dine-In urants, Limited Service ery, Out) urants, Snack and Nonalcoholic age Stores ng Goods Stores Co Stores Merchandise Stores Tape and Disc Rental	Paint, Wallpaper, and Window Treatment Sales	۵
d, Video Tape, and Disc Stores urants, Cafeterias urants, Full Service (Dine-In urants, Limited Service ery, Out) urants, Snack and Nonalcoholic age Stores ng Goods Stores Co Stores Merchandise Stores Tape and Disc Rental	Pet and Pet Supplies Stores	Ь
urants, Cafeterias urants, Full Service (Dine-In urants, Limited Service ery, Out) urants, Snack and Nonalcoholic age Stores ng Goods Stores Co Stores Merchandise Stores Tape and Disc Rental	Record, Video Tape, and Disc Stores	Ь
urants, Full Service (Dine-In urants, Limited Service ery, Out) urants, Snack and Nonalcoholic age Stores ng Goods Stores co Stores Merchandise Stores Tape and Disc Rental	Restaurants, Cafeterias	Ь
nited Service ack and Nonalcoholic Stores Stores See Stores Disc Rental	Restaurants, Full Service (Dine-In Only)	Д
ack and Nonalcoholic Stores ise Stores Disc Rental	Restaurants, Limited Service	Ь
ack and Nonalcoholic s Stores ise Stores Disc Rental	Carry Out)	
Stores ise Stores Disc Rental	Restaurants, Snack and Nonalcoholic Beverage Stores	Ь
		Ь
	Tobacco Stores	Ь
	Used Merchandise Stores	Ь
	Video Tape and Disc Rental	Ь

Transportation, Information,	
Warehousing, Waste	
Management, and Utilities	
Utility Company Offices	d
Warehouses (General Storage,	SR
Enclosed, Not Including Storage of	
Any Hazardous Materials or Waste as	
Determined by Any Agency of the	
Federal, State or Local Government)	



Map Amendment Staff Report

PC MEETING DATE: June 1, 2015
RC PROJECT: 15-28 MA
APPLICANT: Kay Evans

LOCATION: Riding Grove Road

TAX MAP NUMBER: R28900-01-27, 28 & 31

ACREAGE: 6.11, 4 & 4 acres (14.11 total acres)

EXISTING ZONING: RU
PROPOSED ZONING: RS-MD

PC SIGN POSTING: May 7, 2015

Staff Recommendation

Approval

Background

Zoning History

The original zoning as adopted September 7, 1977 was Rural District (RU).

Zoning History for the General Area

The Woodcreek Farms, PDD, Planned Development District was rezoned under Ordinance Number 2178-92HR (case number 91-040MA) from RS-2, RU and D-1. Additionally, the PDD parcels (Woodcreek Farms) south of the subject parcel were rezoned from PDD to PDD under Ordinance Number 018-00HR (case number 00-016MA). The Woodcreek Farms PDD has been amended throughout the years, including cases 04-62MA and 10-28MA.

The Greenhill Parish map amendment (case number 14-31MA) received third reading approval at the Tuesday, December 2, 2014 County Council meeting. The amendment affected approximately 65.94 acres of the Greenhill Parish PDD development. The proposed changes added additional residential acreage and reduced the commercial acreage.

The Greenhill Parish map amendment (case number 14-09MA) was approved under Ordinance Number 033-14HR. This amendment affected approximately 6.81 acres of the Greenhill Parish PDD development. The proposed changes decreased the RS-1 acreage from 112.16 acres to 105.35 acres and created 6.81 acres of OI Religious land uses.

A parcel to the east was approved for rezoning from RU District to RS-MD District (case number 15-03MA).

Zoning District Summary

The Residential Single Family Medium Density District (RS-MD) is intended as a single family, detached residential district of medium densities, and the requirements for this district are designed to maintain a suitable environment for single family living.

Minimum lot area is 8,500 square feet, or as determined by DHEC. The maximum density standard: no more than one principal dwelling unit may be placed on a lot except for permitted accessory dwellings.

Based upon a gross density calculation*, the maximum number of units for this site is approximately: 72 dwelling units.

*Gross density calculations do not consider site characteristics or land set aside for infrastructure or opens space.

Direction	Existing Zoning	Use
North:	RU	Residence
South:	PDD	Nursery (Woodcreek Farms)
East:	RU	Residence
West:	PDD	Residences(Old Field Subdivision Green Hill Parish)

Discussion

Parcel/Area Characteristics

The subject parcels have direct access to Riding Grove Road. The parcels are undeveloped with moderate slopes and there are no sidewalks or streetlights. The immediate area is characterized by a mix of residential, institutional, commercial and undeveloped/forested land uses. North of the subject parcels is a residence. Contiguous west of the subject parcels is a residential subdivision. East of the subject parcels is a residence. South of the subject parcels is a nursery that is part of the Woodcreek Farms PDD. The Woodcreek Farms PDD is a mix of residential and commercial land uses

Public Services

The subject parcel is within the boundaries of School District Two. The Catawba trail Elementary School is located less than 500 feet west of the subject parcels on Old National Highway. The Northeast fire station (number 4) is located 1.2 miles southwest of the subject parcels on Spears Creek Church Road. The proposed map amendment would not negatively impact public services or traffic. Water is provided by the City of Columbia. The subject property is located within the Boundaries of the Palmetto Utilities Sewer service district.

Plans & Policies

2014 Comprehensive Plan

The 2014 Richland County Comprehensive Plan, "PUTTING THE PIECES IN PLACE", designates this area as **Neighborhood Medium Density**.

Land Use and Design

Areas include medium-density residential neighborhoods and supporting neighborhood commercial scale development designed in a traditional neighborhood format. These neighborhoods provide a transition from Neighborhood (Low-Density) to more intense Mixed Residential (High-Density) urban environments. Multi-family development should occur near activity centers and within Priority Investment Areas with access to roadways with adequate capacity and multimodal transportation options. Nonresidential development may be considered for location along main road corridors and within a contextually-appropriate distance from the intersection of a primary arterial.

Desired Development Pattern

The primary use within this area is medium density residential neighborhoods designed to provide a mix of residential uses and densities within neighborhoods. Neighborhoods should be connected and be designed using traditional grid or modified grid designs. Non-residential uses should be designed to be easily accessible to surrounding neighborhoods via multiple transportation modes.

Traffic Characteristics

No traffic count stations are located on Riding Grove Road or Old National Highway. The closest count station is located on Spears Creek Church Road southwest of the site. The 2013 SCDOT traffic count (Station #451) identifies 10,700 Average Daily Trips (ADT's). This segment of Spears Creek Church Road is classified as a two lane undivided collector road, maintained by SCDOT with a design capacity of 8,600 ADT's. Spears Creek Church Road is currently operating at Level of Service (LOS) "E".

Spears Creek Church Road is ranked as number 34 on the list of Prioritized Road Widening Projects in the COATS 2035 Long Range Transportation Plan. Spears Creek Church Road is identified for widening from two to five lanes from Interstate 20 to Two Notch Road. The section of Spears Creek Church Road from Two Notch Road to Percival Road is also identified for widening on the list of Richland County Penny Tax projects.

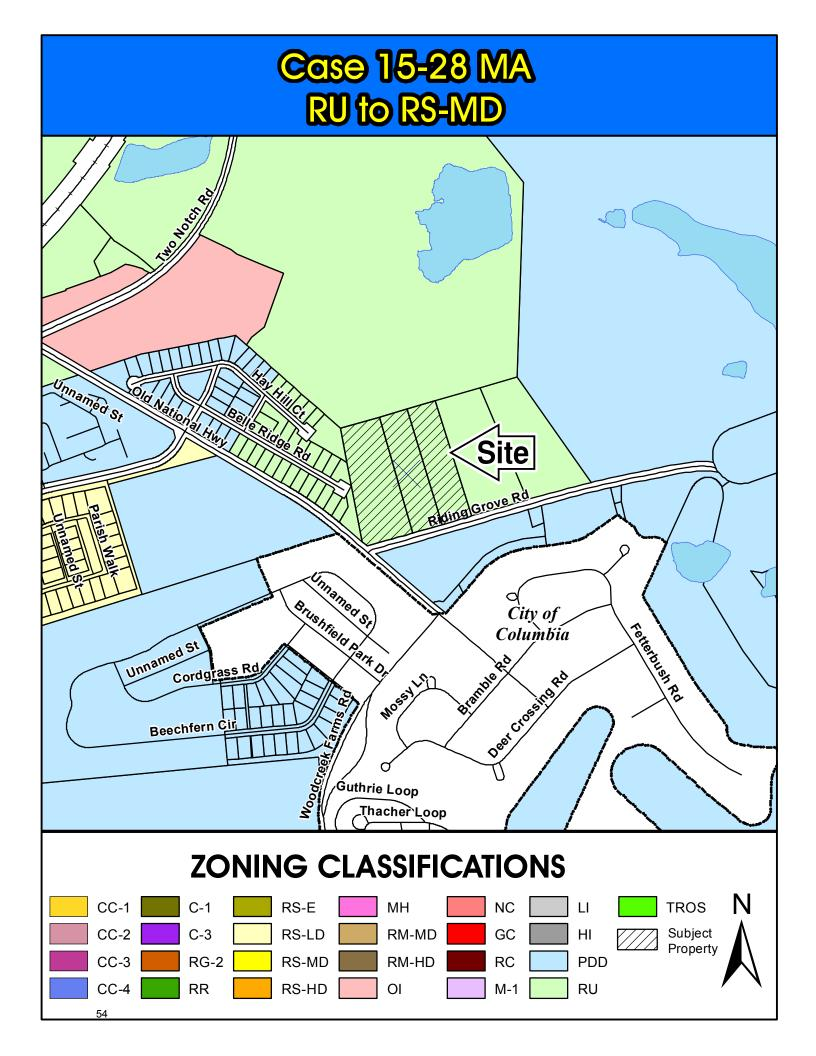
There are no planned or programmed improvements for Riding Grove Road or Old National Highway.

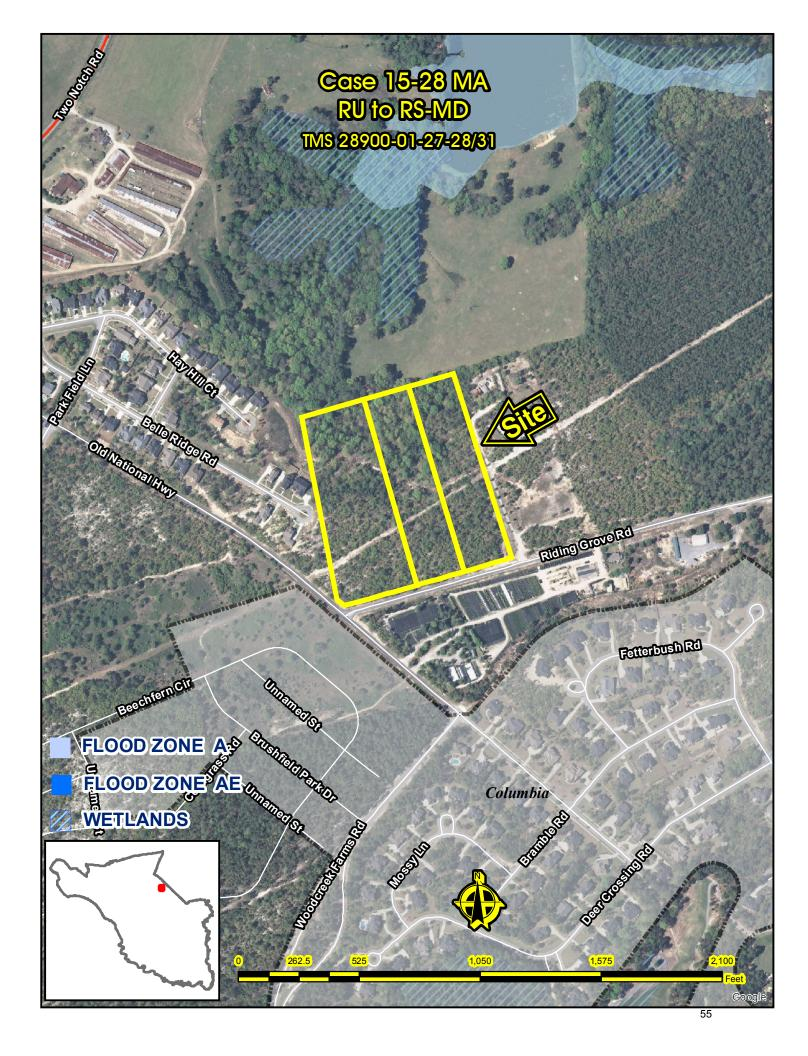
Conclusion

The proposed rezoning would be consistent with the objectives for the Neighborhood Medium Density designation outlined in the 2014 Comprehensive Plan. Additionally, approval of the rezoning request would be in character with the existing developments and zonings of the area.

For these reasons, staff recommends **Approval** of this map amendment.

Zoning Public Hearing Date





CASE 15-28 MA From RU to RS-MD

TMS# R28900-01-27, 28 & 31

Riding Grove Road





The zoning change from RU (Rural) to RS-MD (Residential Medium Density) would permit the introduction of the following uses which were not allowed previously in the original zoning

USE TYPES	RS-MD
Single-Family, Zero Lot Line,	SE
Common	
Single-Family, Zero Lot Line,	SR
Parallel	



Map Amendment Staff Report

PC MEETING DATE: June 1, 2015
RC PROJECT: 15-29 MA
APPLICANT: Curtis Cain

LOCATION: 5480 Bluff Road

TAX MAP NUMBER: R18800-02-29 ACREAGE: 3.6 acres

EXISTING ZONING: RU PROPOSED ZONING: GC

PC SIGN POSTING: May 7, 2015

Staff Recommendation

Disapproval

Background

Zoning History

The original zoning as adopted September 7, 1977 was Rural District (RU).

Zoning History for the General Area

A parcel east of the site, which is part of Westinghouse, was rezoned from RU to Heavy Industrial (HI) District under ordinance number 078-09HR (case number 09-13MA).

Two parcels west of the site were rezoned from RU to Light Industrial (LI) District under ordinance number 2248-92HR (case number 92-31MA).

Zoning District Summary

The Rural Commercial District (RC) recognizes the need to provide for areas within Richland County where residents of the more isolated agricultural and rural residential districts and residents located beyond the limits of service of the municipalities can receive convenience merchandising and services. It is intended to be a flexible district allowing a mixture of uses in order to accommodate commercial and service activities oriented primarily to serving the needs of persons who live in nearby areas. The RC District is proposed to be within or adjacent to residential neighborhoods where large commercial uses are inappropriate, but where small neighborhood oriented businesses are useful and desired. This district is further designed to be located at or near intersections of arterial and/or major collector roads so as to prevent the spreading of commercial uses down the major corridors or into the surrounding countryside.

Minimum lot area/maximum density: Minimum lot area requirement: 22,000 square feet or as required by DHEC. Maximum density: there is no maximum density standard.

Direction	Existing Zoning	Use	
North:	RU	Undeveloped	
South:	RU	Residence	
East:	RU	Residence	
West:	RU	Undeveloped	

Discussion

Parcel/Area Characteristics

The site has frontage along Bluff Road. The subject property contains commercial structures and manufactured homes. The site has little slope and does not contain much vegetation. There are no sidewalks or streetlights along this section of Bluff Road. The surrounding area is characterized by residential and undeveloped parcels. The parcel east of the site contains a residence. North, south and west of the site are undeveloped.

Public Services

The Industrial Park fire station (station number 3) is located on The Boulevard, approximately 4.5 miles northwest of the subject parcel. Records indicate that water is provided by well and sewer would be provided by septic tank.

Plans & Policies

Comprehensive Plan

The Comprehensive Plan, "PUTTING THE PIECES IN PLACE", designates this area as Rural.

Land Use and Design

Areas where rural development and smaller agricultural operations are appropriate. These areas serve as a transition between very low density rural areas and suburban neighborhood developments. The areas could include rural subdivisions and open space subdivisions. These subdivisions would support lots that are smaller than the Rural Large Lot land use, but larger than lots characteristic of neighborhood low density. Rural areas should be designed to maintain large tracts of undisturbed land, particularly areas of prime environmental value. Rural developments should provide natural buffering between adjacent uses. Appropriate roadway buffers should result in creating a natural road corridor with limited visibility into developed areas.

Desired Development Pattern

Rural areas should be designed to accommodate single-family residential developments in a rural setting. This includes master planned, rural subdivisions. Open space developments that set aside open space and recreational areas are an alternative form of Rural development. Open space developments are a land development design tool that provides a means of both preserving open space and allowing development to be directed away from natural and agricultural resources. These designs often allow for the increased density of lot sizes in trade for the protection of surrounding, larger open spaces. Commercial development should be limited to Rural Activity Centers.

Traffic Characteristics

The 2013 SCDOT traffic count (Station # 244) located northwest of the subject parcel on Bluff Road identifies 6,600 Average Daily Trips (ADT's). Bluff Road is classified as a two lane undivided minor arterial, maintained by SCDOT with a design capacity of 10,800 ADT's. This segment of Bluff Road is currently operating at Level of Service (LOS) "B".

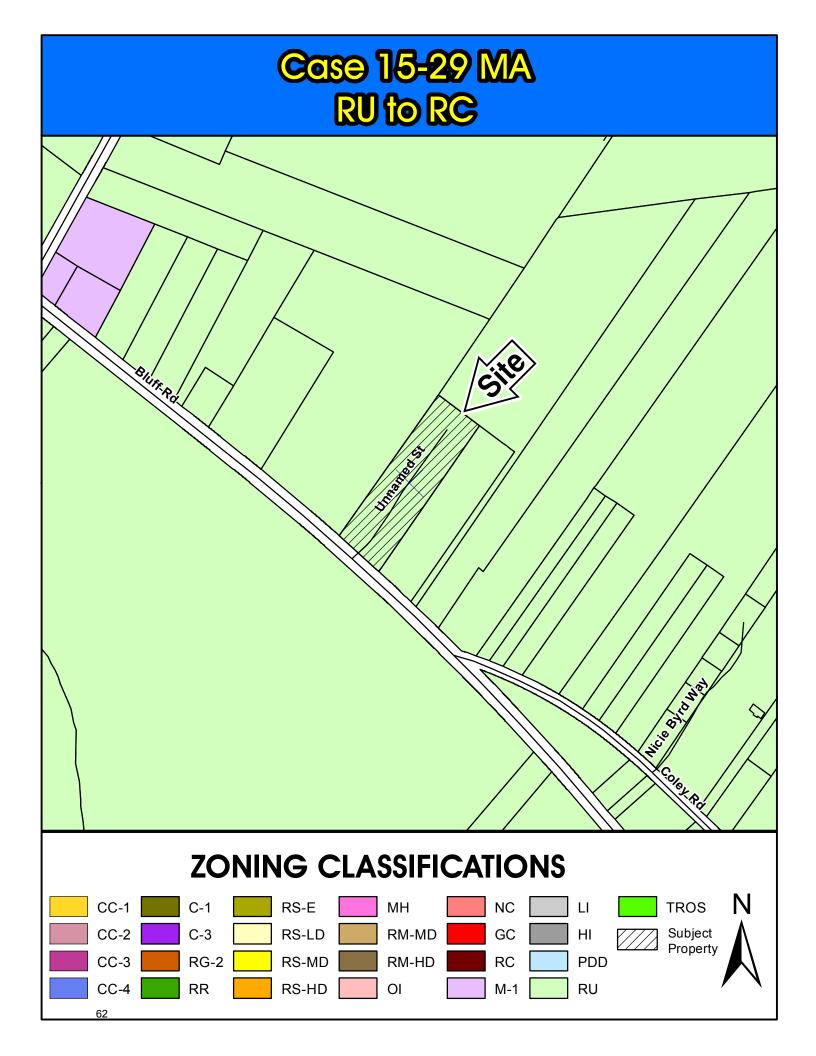
There are no planned or programmed improvements for this section of Bluff Road, either through SCDOT or the County Penny Sales Tax program.

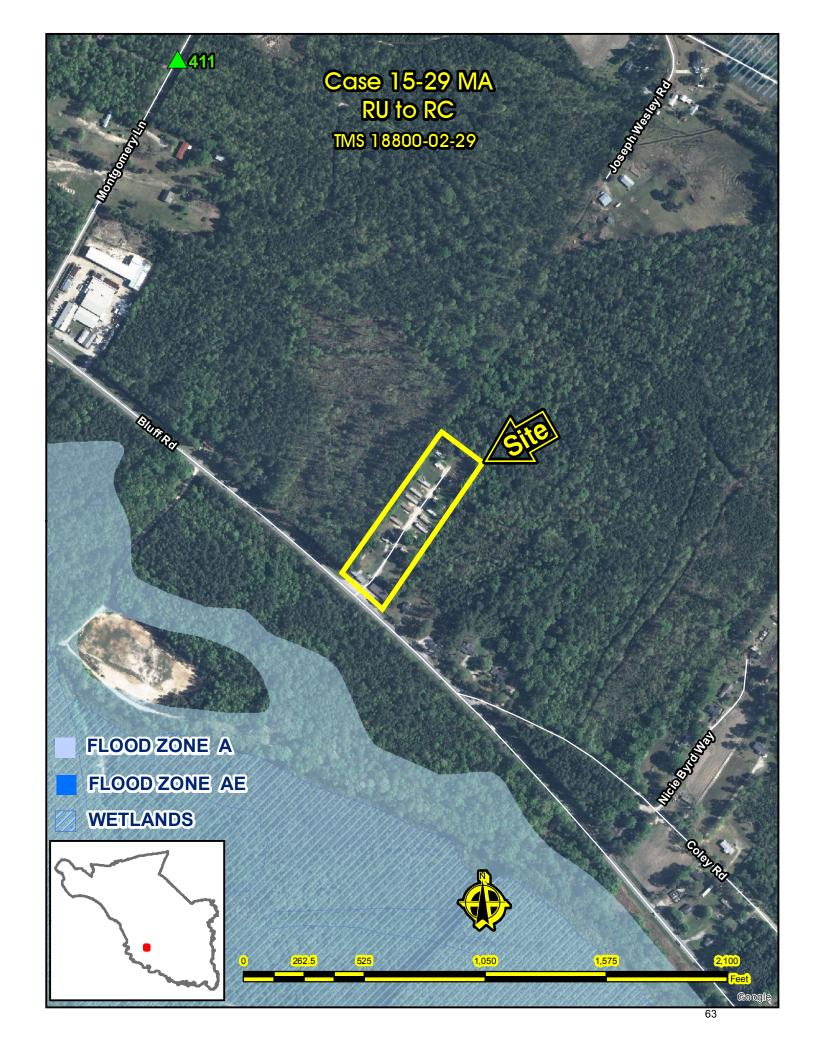
Conclusion

As the intent of the RC District is designed to be located at or near intersections of arterial and/or major collector roads so as to prevent the spreading of commercial uses down the major corridors or into the surrounding countryside, staff is of the opinion that the request is not in compliance with objectives for commercial district. In addition, staff believes that the proposed rezoning would be inconsistent with the intentions of the 2014 Comprehensive Plan, as commercial is designed to be located within Rural Activity Centers. Approval of the requested zoning would be out of character with the existing uses in the area.

For these reasons, staff recommends **Disapproval** of this map amendment.

Zoning Public Hearing Date





CASE 15-29 MA From RU to GC

TMS# R18800-02-29

5480 Bluff Road





The zoning change from RU (Rural) to RC (Rural Commercial) would permit the introduction of the following uses which were not allowed previously in the original zoning

USE TYPES	RC
Group Homes (10 or More)	ЗS
Rooming and Boarding Houses	ЗS
Amusement Arcades	d
Dance Studios and Schools	d
Golf Courses, Miniature	d
Golf Driving Ranges (Freestanding)	SR
Martial Arts Instructional Schools	d
Physical Fitness Centers	d
Ambulance Services, Transport	d
Colleges and Universities	d
Community Food Services	d
Courts	d
Government Offices	d
Hospitals	Ь
Individual and Family Services, Not	Ь
Otherwise Listed	
Museums and Galleries	Ь
Post Offices	Ь
Schools, Administrative Facilities	Ь
Schools, Business, Computer and Management Training	۵
Schools, Fine Arts Instruction	d
Schools, Junior Colleges	d
Schools, Technical and Trade (Except Truck Driving)	۵
Automatic Teller Machines	Ь
Automobile Parking (Commercial)	Ь

Automobile Towing, Not Including	Д
Storage	
Banks, Finance, and Insurance Offices	SR
Car and Light Truck Washes (See also Truck Washes)	SR
Clothing Alterations/Repairs; Footwear Repairs	Ь
Construction, Building, General Contracting, without Outside Storage	Ь
Construction, Special Trades, without Outside Storage	Ь
Employment Services	Р
Engineering, Architectural, and	Ь
Related Services	
Exterminating and Pest Control	Ь
Services	
Funeral Homes and Services	Ь
Furniture Repair Shops and	Ь
Upholstery	
Hotels and Motels	Р
Janitorial Services	Р
Laundromats, Coin Operated	Р
Laundry and Dry Cleaning Services, Non- Coin Operated	Ь
Legal Services (Law Offices, Etc.)	Р
Locksmith Shops	Ь
Management, Scientific, and Technical Consulting Services	Ь

Massage Therapists	Ь
Medical/Health Care Offices	Ь
Medical, Dental, or Related Laboratories	Ь
Office Administrative and Support Services, Not Otherwise Listed	Ъ
Packaging and Labeling Services	Ь
Pet Care Services (Excluding	SR
Veterinary Offices and Kennels)	
Photocopying and Duplicating Services	Ь
Photofinishing Laboratories	Ь
Photography Studios	Ь
Picture Framing Shops	Ь
Professional, Scientific, and Technical	Ь
Real Estate and Leasing Offices	Ь
Rental Centers, without Outside	Ь
Storage	
Repair and Maintenance Services,	SR
Repair and Maintenance Services,	۵
Automobile, Minor	
Repair and Maintenance Services,	۵
Repair and Maintenance Services.	Ь
Television, Radio, or Other Consumer	ı
Electronics	
Septic Tank Services	Д
Tanning Salons	Ь
Taxidermists	Ь

Theaters, Motion Picture, Other Than Drive-Ins	Ь
Theaters, Motion Picture, Drive-Ins	SE
Travel Agencies (without Tour Buses or Other Vehicles)	Ь
Traveler Accommodations, Not Otherwise Listed	Ъ
Watch and Jewelry Repair Shops	Ь
Weight Reducing Centers	Ь
Art Dealers	Ь
Arts and Crafts Supply Stores	Ь
Auction Houses	Ь
Automotive Parts and Accessories Stores	Ь
Bakeries, Retail	Ь
Bars and Other Drinking Places	SR
Bicycle Sales and Repair	Ь
Book, Periodical, and Music Stores	Ь
Building Supply Sales with Outside Storage	۵
Building Supply Sales without Outside Storage	Д
Camera and Photographic Sales and Service	Ъ
Candle Shops	Ь
Candy Stores (Confectionery, Nuts, Etc.)	Ъ
Caterers, No On Site Consumption	Ь
Clothing, Shoe, and Accessories Stores	Ь
Coin, Stamp, or Similar Collectibles Shops	Ь

Computer and Software Stores	Ь
Convenience Stores (with Gasoline Pumps)	Ь
Convenience Stores (without Gasoline Pumps)	Ь
Cosmetics, Beauty Supplies, and Perfume Stores	Ь
Department, Variety or General Merchandise Stores	Ь
Drugstores, Pharmacies, with Drive- Thru	Ь
Drugstores, Pharmacies, without Drive- Thru	Ь
Fabric and Piece Goods Stores	Ь
Flea Markets, Indoor	Ь
Flea Markets, Outdoor	Р
Floor Covering Stores	Р
Florists	Р
Food Service Contractors	Ь
Food Stores, Specialty, Not Otherwise Listed	Ь
Formal Wear and Costume Rental	Ь
Fruit and Vegetable Markets	Ь
Furniture and Home Furnishings	Р
Garden Centers, Farm Supplies, or Retail Nurseries	Ь
Gift, Novelty, Souvenir, or Card Shops	Р
Grocery/Food Stores (Not Including Convenience Stores)	Ь
Hardware Stores	Р

Health and Personal Care Stores, Not Otherwise Listed	۵
Hobby, Toy, and Game Stores	Ь
Home Furnishing Stores, Not Otherwise Listed	Ь
Jewelry, Luggage, and Leather Goods (May Include Repair)	Ь
Liquor Stores	Ь
Meat Markets	Ь
Miscellaneous Retail Sales – Where Not Listed Elsewhere, and Where All	Ь
Sales and Services are Conducted within an Enclosed Building	
Motor Vehicle Sales – Car and Truck – New and Used	ط
Motorcycle Dealers, New and Used	Ь
Musical Instrument and Supplies	Ь
Stores (May Include Instrument Repair)	
News Dealers and Newsstands	Ь
Office Supplies and Stationery Stores	Ь
Optical Goods Stores	Ь
Outdoor Power Equipment Stores	Д
Paint, Wallpaper, and Window Treatment Sales	Д
Pet and Pet Supplies Stores	Ь
Record, Video Tape, and Disc Stores	Д
Restaurants, Cafeterias	Ь
Restaurants, Full Service (Dine-In Only)	Д

	(
Restaurants, Limited Service	<u>۔</u>
(Delivery, Carry Out)	
Restaurants, Limited Service (Drive-Thru)	Ь
Restaurants, Snack and Nonalcoholic	Ь
Beverage Stores	
Service Stations, Gasoline	Ь
Sporting Goods Stores	Ь
Television, Radio or Electronic Sales	Ь
Tire Sales	Ь
Tobacco Stores	Ь
Used Merchandise Stores	Ь
Video Tape and Disc Rental	Р
Bus Facilities, Interurban	Р
Bus Facilities, Urban	Р
Courier Services, Substations	Р
Scenic and Sightseeing Transportation	Ь
Taxi Service Terminals	Ь
Utility Company Offices	Р
Warehouses (General Storage,	SR
Enclosed, Not Including Storage of	
Any Hazardous Materials or Waste as	
Determined by Any Agency of the	
Federal, State or Local Government)	
Warehouses, Self-Storage	SR
Warehouses, Self-Storage	SR



Richland County Planning & Development Services Department

Map Amendment Staff Report

PC MEETING DATE: June 1, 2015 RC PROJECT: 15-30 MA APPLICANT: M.B. Arnold

LOCATION: 1555 & 1557 Daulton Dr

TAX MAP NUMBER: R17012-03-11 & 12

ACREAGE: .64 acres
EXISTING ZONING: RM-HD
PROPOSED ZONING: GC

PC SIGN POSTING: May 7, 2015

Staff Recommendation

Approval

Eligibility for Map Amendment Request

Section 26-52. Amendments

Minimum area for zoning map amendment application. No request for a change in zoning classification shall be considered that involves an area of less than two (2) acres, except changes that involve one of the following:

(b) (2) b. 1.

An extension of the same existing zoning district boundary.

Background

Zoning History

The original zoning as adopted September 7, 1977 was Residential Multi-family (RG-2). With the adoption of the 2005 Land Development Code the RG-2 District was designated Residential Multi-Family High District (RM-HD)

Zoning History for the General Area

The General Commercial District (GC) parcels east of the subject site were approved under Ordinance No. 036-02HR (case number 02-54MA).

Zoning District Summary

The General Commercial (GC) District is intended to accommodate a variety of commercial and non-residential uses characterized primarily by retail, office, and service establishments oriented primarily to major traffic arteries or extensive areas of predominantly commercial usage.

No minimum lot area, except as required by DHEC. The maximum allowed density for residential uses is sixteen (16) dwelling units per acre.

Based upon a gross density calculation, the maximum number of units for this site is approximately: 10 dwelling units.

Direction	Existing Zoning	Use
North:	RM-HD/GC	Undeveloped/Residence
South:	GC	Home Center
East:	GC	Hotel
West:	RM-HD	Residence

- 1	ıc	\sim 1	ıs	CI		n
			1.5	-	LV.	

Parcel/Area Characteristics

The parcels have frontage along Daulton Drive, a two lane local collector street. There are no sidewalks or streetlamps along this section of Dalton Drive. Both parcels contain a single family residential structure. The immediate area is characterized by commercial uses south and east of the subject parcels and residences to the west and north. Adjacent to the west of the subject parcels are single family residences. The GC zoned parcel north of the parcels contains a non-conforming single family residential structure. A home center and multiple restaurants occupy the parcels south of the subject sites. East of the subject parcels is a hotel.

Public Services

The subject parcels are within the boundaries of School District Two. Joseph Keels Elementary School is .59 miles southwest of the subject parcel on Springcrest Drive. Water would be provided by the City of Columbia and sewer would be provided by East Richland County Public Service District. There is a fire hydrant east of the property on Daulton Dr. The Dentsville fire station (station number 14) is located on Fire Lane Road, approximately .58 miles south of the subject parcels.

Plans & Policies

2014 Comprehensive Plan

The Comprehensive Plan, "PUTTING THE PIECES IN PLACE", designates this area as Community Activity Center.

Land Use and Design

Community Activity Centers provide the goods, services, and facilities which are possible only with the critical mass of population provided by a larger community-scale marketshed. These centers supply anchor and junior retailers, smaller retail establishments, office space, and high-density residential uses. Mixed-use developments that integrate higher-density residential uses with nonresidential uses, such as developments that place dwellings over shops, are encouraged. The integration of public spaces within these centers is encouraged. A Community Activity Center may also include uses typical of both neighborhood and community centers, since it may also serve these functions for the surrounding neighborhood or community. Centers should be master-planned and designed in a manner that provides a vertical (multi-story) or horizontal (multiple-uses on a site) mix of uses.

Traffic Characteristics

No traffic count stations are located on Daulton Drive. The 2013 SCDOT traffic count (Station # 113) located southeast of the subject parcel on Two Notch Road identifies 28,500 Average Daily Trips (ADT's). Two Notch Road is classified as a five lane undivided principal arterial, maintained by SCDOT with a design capacity of 33,600 ADT's. This segment of Two Notch Road is currently operating at Level of Service (LOS) "C".

There are no planned or programmed improvements for this section of Two Notch Road, either through SCDOT or the County Penny Sales Tax program.

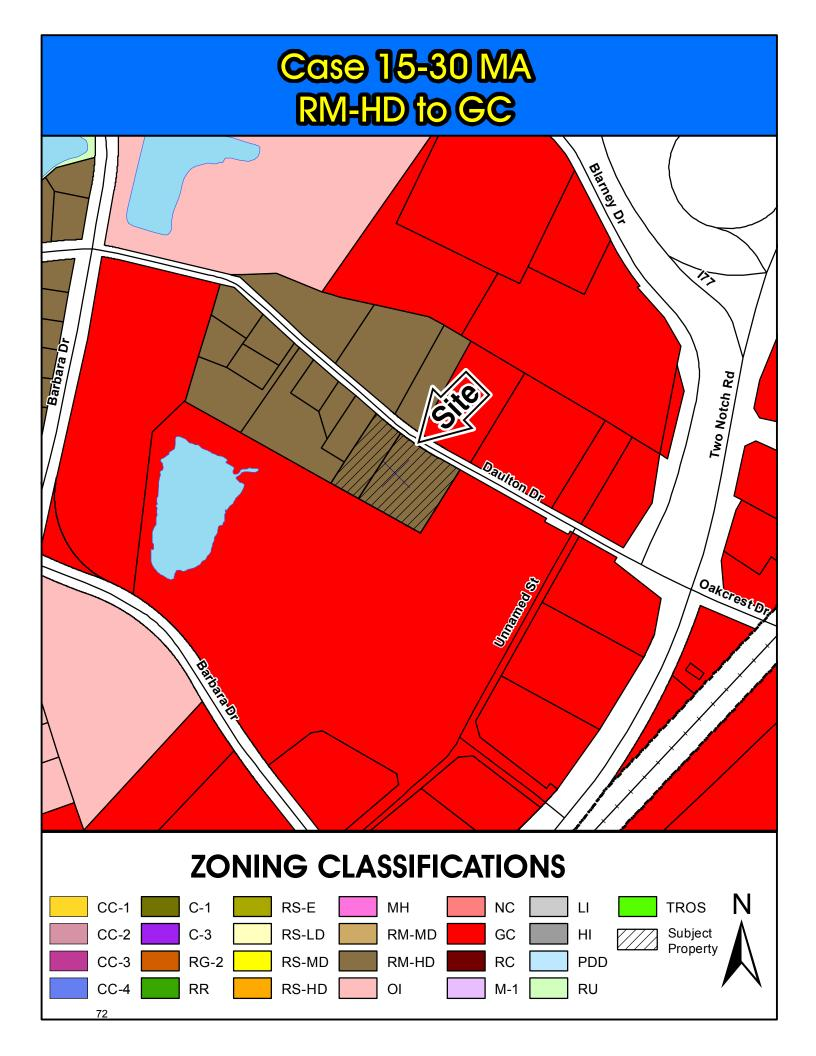
Conclusion

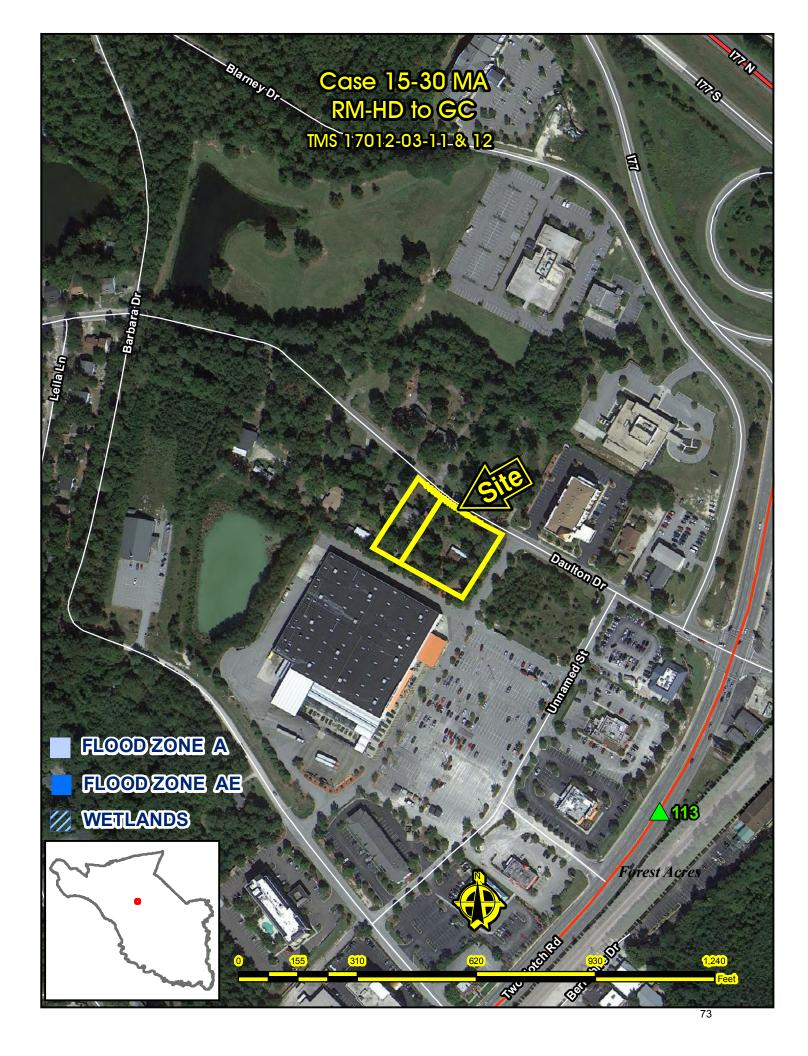
The proposed zoning is in compliance with the recommended objective for community activity centers outlined in the 2014 Comprehensive Plan. Additionally approval of the rezoning request would not be out of character with the surrounding development pattern and zoning districts for the area.

For these reasons, staff recommends **Approval** of this map amendment.

Zoning Public Hearing Date

June 23, 2015,






CASE 15-30 MA From RM-HD to GC

TMS# R17012-03-11 & 12

1555 & 1557 Daulton Dr





The zoning change from RM-HD (Residential Multi-Family High Density to General Commercial (GC) would permit the introduction of the following uses which were not allowed previously in the original zoning

I Congregate Facilities Sunds Sunds Sunds Sunds Sunds Sunds Sunds Sunds Sunds Genters Genters Tracks Survises	USE TYPES	29
ement or Water Parks, bounds ement Arcades g Cages l Parlors g Centers or Lodges (Ord No.054-08HR; R) Studios and Schools ct, Motorcycle and Similar Small e Tracks Durses Durses Surses, Miniature riving Ranges (Freestanding) is and Boat Ramps l Arts Instructional Schools al Fitness Centers ng Ranges, Indoor g Rinks ance Services, Transport l Shelters riums, Coliseums, Stadiums eries, Mausoleums (Ord. 069- es and Universities unity Food Services	Special Congregate Facilities	SE
ement Arcades y Cages l Parlors g Centers or Lodges (Ord No.054-08HR; l8) Studios and Schools t, Motorcycle and Similar Small e Tracks Surses, Miniature riving Ranges (Freestanding) is and Boat Ramps l Arts Instructional Schools al Fitness Centers ng Ranges, Indoor g Rinks ance Services, Transport l Shelters riums, Coliseums, Stadiums eries, Mausoleums (Ord. 069- es and Universities unity Food Services	Amusement or Water Parks,	SR
g Cages I Parlors g Centers g Centers g Centers or Lodges (Ord No.054-08HR; l8) Studios and Schools ct, Motorcycle and Similar Small e Tracks ourses, Miniature riving Ranges (Freestanding) is and Boat Ramps and Boat Ramps and Boat Ramps g Rinks ance Services, Transport I Shelters riums, Coliseums, Stadiums eries, Mausoleums (Ord. 069- es and Universities unity Food Services	rairgrounds	4
g Cages I Parlors g Centers or Lodges (Ord No.054-08HR; l8) Studios and Schools ct, Motorcycle and Similar Small e Tracks ourses ourses, Miniature riving Ranges (Freestanding) is and Boat Ramps al Fitness Centers al Fitness Centers al Fitness Centers al Fitness Centers riums, Coliseums, Stadiums eries, Mausoleums (Ord. 069- es and Universities unity Food Services	Amusement Arcades	٦
g Centers g Centers cr Lodges (Ord No.054-08HR; l8) Studios and Schools rt, Motorcycle and Similar Small e Tracks courses, Miniature riving Ranges (Freestanding) is and Boat Ramps I Arts Instructional Schools al Fitness Centers ng Ranges, Indoor g Rinks ance Services, Transport I Shelters riums, Coliseums, Stadiums eries, Mausoleums (Ord. 069- es and Universities unity Food Services	Batting Cages	SR
g Centers or Lodges (Ord No.054-08HR; 18) Studios and Schools tt, Motorcycle and Similar Small e Tracks ourses ourses, Miniature riving Ranges (Freestanding) is and Boat Ramps I Arts Instructional Schools al Fitness Centers al Fitness Centers al Fitness Centers riving Ranges, Indoor g Rinks ance Services, Transport I Shelters riums, Coliseums, Stadiums eries, Mausoleums (Ord. 069- es and Universities unity Food Services	Billiard Parlors	Ь
or Lodges (Ord No.054-08HR; Studios and Schools Tt, Motorcycle and Similar Small Tracks Durses Jurses Ju	Bowling Centers	Ь
Studios and Schools t, Motorcycle and Similar Small e Tracks ourses ourses, Miniature riving Ranges (Freestanding) is and Boat Ramps I Arts Instructional Schools al Fitness Centers al Fitness Centers g Rinks ance Services, Transport I Shelters riums, Coliseums, Stadiums eries, Mausoleums (Ord. 069- es and Universities unity Food Services	Clubs or Lodges (Ord No.054-08HR; 9-16-08)	Ь
t, Motorcycle and Similar Small Tracks Durses Durses, Miniature riving Ranges (Freestanding) Is and Boat Ramps I Arts Instructional Schools al Fitness Centers Ranges, Indoor g Rinks ance Services, Transport I Shelters riums, Coliseums, Stadiums eries, Mausoleums (Ord. 069- es and Universities unity Food Services	Dance Studios and Schools	Ь
ourses Jourses, Miniature riving Ranges (Freestanding) Is and Boat Ramps I Arts Instructional Schools al Fitness Centers ng Ranges, Indoor g Rinks ance Services, Transport I Shelters riums, Coliseums, Stadiums eries, Mausoleums (Ord. 069- es and Universities unity Food Services	Go-Cart, Motorcycle and Similar Small Vehicle Tracks	SR
riving Ranges (Freestanding) Is and Boat Ramps I Arts Instructional Schools al Fitness Centers al Fitness Centers ance Services, Transport I Shelters riums, Coliseums, Stadiums eries, Mausoleums (Ord. 069- es and Universities unity Food Services	Golf Courses	SR
riving Ranges (Freestanding) Is and Boat Ramps I Arts Instructional Schools al Fitness Centers ng Ranges, Indoor g Rinks ance Services, Transport I Shelters riums, Coliseums, Stadiums eries, Mausoleums (Ord. 069- es and Universities unity Food Services	Golf Courses, Miniature	Ь
Is and Boat Ramps I Arts Instructional Schools al Fitness Centers al Fitness Centers ag Rinks ance Services, Transport I Shelters riums, Coliseums, Stadiums eries, Mausoleums (Ord. 069- es and Universities unity Food Services	Golf Driving Ranges (Freestanding)	SR
al Fitness Centers al Fitness Centers ng Ranges, Indoor g Rinks ance Services, Transport I Shelters riums, Coliseums, Stadiums eries, Mausoleums (Ord. 069- es and Universities unity Food Services	Marinas and Boat Ramps	Ь
al Fitness Centers ng Ranges, Indoor g Rinks ance Services, Transport I Shelters riums, Coliseums, Stadiums eries, Mausoleums (Ord. 069- es and Universities unity Food Services	Martial Arts Instructional Schools	Ь
ng Ranges, Indoor g Rinks ance Services, Transport I Shelters riums, Coliseums, Stadiums eries, Mausoleums (Ord. 069- es and Universities unity Food Services	Physical Fitness Centers	Ь
g Rinks ance Services, Transport I Shelters riums, Coliseums, Stadiums eries, Mausoleums (Ord. 069- es and Universities unity Food Services	Shooting Ranges, Indoor	Ь
ance Services, Transport I Shelters riums, Coliseums, Stadiums eries, Mausoleums (Ord. 069- es and Universities unity Food Services	Skating Rinks	Ь
I Shelters riums, Coliseums, Stadiums eries, Mausoleums (Ord. 069- es and Universities unity Food Services		Ь
riums, Coliseums, Stadiums eries, Mausoleums (Ord. 069- es and Universities unity Food Services	Animal Shelters	SR
eries, Mausoleums (Ord. 069- es and Universities unity Food Services	Auditoriums, Coliseums, Stadiums	Ь
	Cemeteries, Mausoleums (Ord. 069- 10HR)	SR
	Colleges and Universities	Ь
	Community Food Services	Ь
	Courts	۵

<u> </u>	Day Care Centers, Adult (Ord. 008- 09HR; 2-17-09)	SR
ک م	Day Care, Child, Licensed Center (Ord. 008-09HR; 2-17-09)	SR
Ű	Government Offices	Ь
Í	Hospitals	Ь
i O	Individual and Family Services, Not Otherwise Listed	А
Σ	Museums and Galleries	Ь
ď	Post Offices	Ь
۾ <u>ص</u>	Postal Service Processing & Distribution	Ь
ഗ്	Schools, Administrative Facilities	Ь
ഗ്	Schools, Business, Computer and	Ь
Σ	Management Training	
ഗ്	Schools, Fine Arts Instruction	Ь
ഗ്	Schools, Junior Colleges	Ь
Σ̈́I	Schools, Technical and Trade (Except Truck Driving)	Ь
ഗ്	Schools, Truck Driving	Ь
Z	Zoos and Botanical Gardens	SR
Ă	Accounting, Tax Preparation,	Ь
ď	Bookeeping, and Payroll Services	
Ā	Automatic Teller Machines	Ь
Ā	Automobile Parking (Commercial)	Ь
Ā	Automobile Rental or Leasing	Ь
₹ Ū	Automobile Towing, Not Including	Ь
กั	tol age	

Banks, Finance, and Insurance Offices	Ь
Body Piercing Facilities	SR
Building Maintenance Services, Not Otherwise Listed	Ь
Car and Light Truck Washes (See also Truck Washes)	۵
Carpet and Upholstery Cleaning Services	۵
Computer Systems Design and Related	۵
Clothing Alterations/Repairs; Footwear Repairs	۵
Construction, Building, General Contracting, without Outside Storage	۵
Construction, Special Trades, without Outside Storage	۵
Employment Services	Ь
Engineering, Architectural, and Related	Д
Exterminating and Pest Control Services	۵
Funeral Homes and Services	Ь
Furniture Repair Shops and Upholstery	۵
Hotels and Motels	Ъ
Janitorial Services	Ъ
Kennels	SR
Landscape and Horticultural Services	Ь
Laundromats, Coin Operated	Ь

Laundry and Dry Cleaning Services, Non-	Д
Coin Operated	
Legal Services (Law Offices, Etc.)	Ь
Linen and Uniform Supply	Д
Locksmith Shops	Д
Management, Scientific, and Technical Consulting Services	Ф
Massage Therapists	Ь
Medical/Health Care Offices	Ъ
Medical, Dental, or Related Laboratories	Д
Motion Picture Production/Sound Recording	Д
Office Administrative and Support Services, Not Otherwise Listed	Д
Packaging and Labeling Services	Ъ
Pet Care Services (Excluding	Ъ
Veterinary Offices and Kennels)	
Photocopying and Duplicating Services	۵
Photofinishing Laboratories	Ь
Photography Studios	Ь
Picture Framing Shops	Ь
Professional, Scientific, and Technical	Ь
Services, Not Otherwise Listed	
Publishing Industries	Ь
Real Estate and Leasing Offices	Ь
Rental Centers, with Outside Storage	SR
Rental Centers, without Outside	Ь

Storage	
Repair and Maintenance Services, Appliance and Electronics	SR
Repair and Maintenance Services, Automobile, Minor	۵
Repair and Maintenance Services, Home	۵
and Garden Equipment	
Repair and Maintenance Services, Personal and Household Goods	Ъ
Research and Development Services	Ь
Security and Related Services	۵
Tanning Salons	۵
Tattoo Facilities (Ord 010-07HR; 2-20-07) and (Ord No. 054-08HR; 9-16-08)	Ф
Taxidermists	۵
Theaters, Live Performances	Ь
Theaters, Motion Picture, Other Than Drive-Ins	Ь
Theaters, Motion Picture, Drive-Ins	SE
Travel Agencies (without Tour Buses or Other Vehicles)	Ь
Traveler Accommodations, Not Otherwise Listed	Ь
Truck (Medium and Heavy) Washes	Д
Veterinary Services (Non-Livestock, May Include Totally Enclosed Kennels	Ь
Operated in Connection with eterinary Services)	
Watch and Jewelry Repair Shops	Ь

Weight Reducing Centers	Ь
Antique Stores (See Also Used	Ь
Merchandise Shops and Pawn Shops)	
Appliance Stores	Ь
Art Dealers	Ь
Arts and Crafts Supply Stores	Ь
Auction Houses	Ь
Automotive Parts and Accessories	۵
Stores	
Bakeries, Retail	۵
Bars and Other Drinking Places	SR
Bicycle Sales and Repair	Ь
Boat and RV Dealers, New and Used	Ь
Book, Periodical, and Music Stores	Ь
Building Supply Sales with Outside	Ь
Storage	
Building Supply Sales without Outside	Д
Storage	
Camera and Photographic Sales and	۵
Service	
Candle Shops	Д
Candy Stores (Confectionery, Nuts,	Д
Caterers, No On Site Consumption	۵
Clothing, Shoe, and Accessories	Ь
Stores	
Coin, Stamp, or Similar Collectibles	Д
Shops	
Computer and Software Stores	Ь
Convenience Stores (with Gasoline	۵
Pumps)	

Cosmetics, Beauty Supplies, and Perfume Stores Department, Variety or General Perfune Stores Department, Variety or General Perfuct Selling Establishments, Not Otherwise Listed Drugstores, Pharmacies, with Drive-Pruct Drugstores, Pharmacies, without Performic Shopping and Mail Order Performic Shopping and Mail Order Performers. Indoor Flea Markets, Indoor Flea Markets, Outdoor Flea Markets, Outdoor Performal Wear and Costume Rental Performal Wear and Home Furnishings Permiture and Home Furnishings Performiture and Home Furnishings Permiture and Howelty, Souvenir, or Card Shops Gift, Novelty, Souvenir, or Card Shops Perforecy/Food Stores (Not Including Perceny/Food Stores)	Convenience Stores (without Gasoline Pumps)	ط
or General shments, Not cies, with Drive- cies, without and Mail Order or or ctors ty, Not Otherwise ty, Not Otherwise Eturnishings m Supplies, or m Supplies, or ir, or Card Shops cies, without	Cosmetics, Beauty Supplies, and Perfume Stores	Ъ
shments, Not cies, with Drive- cies, with Drive- and Mail Order or or ctors ty, Not Otherwise ty, Not Otherwise Furnishings m Supplies, or m Supplies, or ir, or Card Shops cies, with Drive- sand Mail Order or or or significant Shops or or significant Shops or or significant Shops or or or significant Shops or or or significant Shops or	Department, Variety or General Merchandise Stores	Д
cies, with Drive- cies, without and Mail Order or ctors ty, Not Otherwise ty, Not Otherwise Eurnishings m Supplies, or m Supplies, or iir, or Card Shops cies, without	Direct Selling Establishments, Not Otherwise Listed	۵
and Mail Order and Mail Order or ctors ty, Not Otherwise stume Rental Markets m Supplies, or m Supplies, or iir, or Card Shops (Not Including	Drugstores, Pharmacies, with Drive-Thru	Д
and Mail Order ods Stores or ctors ty, Not Otherwise stume Rental Markets Furnishings m Supplies, or mir, or Card Shops condition of the cond shops condition of the condition of		ط
ods Stores or or ctors ty, Not Otherwise Stume Rental Markets Furnishings m Supplies, or nir, or Card Shops (Not Including	Electronic Shopping and Mail Order Houses	۵
or ctors ty, Not Otherwise stume Rental Markets Furnishings m Supplies, or mir, or Card Shops (Not Including	Fabric and Piece Goods Stores	Ь
or s ctors ty, Not Otherwise Stume Rental Markets Furnishings m Supplies, or nir, or Card Shops (Not Including	Flea Markets, Indoor	Ь
ctors ty, Not Otherwise stume Rental Markets Furnishings m Supplies, or nir, or Card Shops (Not Including	Flea Markets, Outdoor	Ь
ctors ty, Not Otherwise stume Rental Markets Furnishings m Supplies, or nir, or Card Shops (Not Including	Floor Covering Stores	Ь
ty, Not Otherwise stume Rental Markets Furnishings m Supplies, or nir, or Card Shops (Not Including)	Florists	Ь
ty, Not Otherwise stume Rental Markets Furnishings m Supplies, or nir, or Card Shops (Not Including)	Food Service Contractors	Ь
Markets Furnishings m Supplies, or nir, or Card Shops (Not Including)	Food Stores, Specialty, Not Otherwise Listed	Ь
Markets Furnishings m Supplies, or hir, or Card Shops (Not Including	Formal Wear and Costume Rental	Ь
Furnishings m Supplies, or hir, or Card Shops (Not Including	Fruit and Vegetable Markets	Ь
m Supplies, or hir, or Card Shops (Not Including	Furniture and Home Furnishings	Ь
nir, or Card Shops (Not Including	Farm Supplies,	ط
(Not Including	Gift, Novelty, Souvenir, or Card Shops	Ь
	Grocery/Food Stores (Not Including Convenience Stores)	Ь

Hardware Stores	۵
Health and Personal Care Stores, Not Otherwise Listed	Ь
Hobby, Toy, and Game Stores	Ь
Home Centers	Д
Home Furnishing Stores, Not Otherwise Listed	Д
Jewelry, Luggage, and Leather Goods (May Include Repair)	Ь
Liquor Stores	Ь
Manufactured Home Sales	SR
Meat Markets	Ь
Miscellaneous Retail Sales – Where Not Listed Elsewhere, and Where All	Ь
Sales and Services are Conducted within an Enclosed Building	
Motor Vehicle Sales – Car and Truck – New and Used	Ь
Motorcycle Dealers, New and Used	Д
Musical Instrument and Supplies	۵
Stores (May Include Instrument Repair)	
News Dealers and Newsstands	۵
Office Supplies and Stationery Stores	Ь
Optical Goods Stores	Ь
Outdoor Power Equipment Stores	Ь
Paint, Wallpaper, and Window Treatment Sales	Д
Pawnshops	Ь

Ь	Ь	Ь	Ь	۵	Ъ	۵	Ь	Ь	Ь	Р	Ь	Ь	Ь	Ь	Ь	Ь	SR	Ь	SR	SR	SR	Ь	SR
Pet and Pet Supplies Stores	Record, Video Tape, and Disc Stores	ias	Restaurants, Full Service (Dine-In Only)	Restaurants, Limited Service (Delivery, Carry Out)	Restaurants, Limited Service (Drive-Thru)	Restaurants, Snack and Nonalcoholic Beverage Stores	Service Stations, Gasoline	Sporting Goods Stores	Television, Radio or Electronic Sales	Tire Sales	Tobacco Stores	Truck Stops	Used Merchandise Stores	Video Tape and Disc Rental	Warehouse Clubs and Superstores	Apparel, Piece Goods, and Notions	Beer/Wine/Distilled Alcoholic Beverages	Books, Periodicals, and Newspapers	Drugs and Druggists' Sundries	Durable Goods, Not Otherwise Listed	Electrical Goods	Flowers, Nursery Stock, and Florist Supplies	Furniture and Home Furnishings

Groceries and Related Products	Д
Hardware	Ь
Jewelry, Watches, Precious Stones	Ь
Lumber and Other Construction Materials	SR
Machinery, Equipment and Supplies	SR
Market Showrooms (Furniture, Apparel, Etc.)	SR
Motor Vehicles, New Parts and Supplies	SR
Motor Vehicles, Tires and Tubes	SR
Nondurable Goods, Not Otherwise Listed	SR
Paints and Varnishes	SR
Paper and Paper Products	Ь
Plumbing & Heating Equipment and Supplies	SR
Professional and Commercial	Д
Equipment and Supplies	2
Sporting and Recreational Goods and Supplies (Except Sporting Firearms and Ammunition)	Τ.
Sporting Firearms and Ammunition	SR
Tobacco and Tobacco Products	SR
Toys and Hobby Goods and Supplies	Д
Bus Facilities, Interurban	Д
Bus Facilities, Urban	Ь
Charter Bus Industry	Д
Courier Services, Substations	Ь
Limousine Services	Ь

Radio and Television Broadcasting Facilities (Except Towers)	Ь
Radio, Television, and Other Similar	SE
Scenic and Sightseeing Transportation	٩
Taxi Service Terminals	Ь
Utility Company Offices	Ь
Utility Service Facilities (No Outside	Ь
Storage)	
Warehouses (General Storage,	SR
Enclosed,	
Not Including Storage of Any	
Hazardous Materials or Waste as	
Determined by Any Agency of the	
Federal, State or Local Government)	
Warehouses, Self-Storage	SR
Warehouses, Self-Storage	SR
Bakeries, Manufacturing	Ь
Medical Equipment and Supplies	Ь
Printing and Publishing	Ь
Signs	Ь
Sexually Oriented Businesses	SR



Richland County Planning & Development Services Department

Map Amendment Staff Report

PC MEETING DATE: June 1, 2015 RC PROJECT: 15-31MA APPLICANT: Elton Johnson

LOCATION: 6423 Monticello Road

TAX MAP NUMBER: R09401-06-07 ACREAGE: .979 acres

EXISTING ZONING: GC
PROPOSED ZONING: RS-MD

PC SIGN POSTING: May 7, 2015

Staff Recommendation

Approval

Eligibility for Map Amendment Request

Minimum area for zoning map amendment application. No request for a change in zoning classification shall be considered that involves an area of less than two (2) acres, except changes that involve one of the following: (Ord. 038-09HR; 7-21-09).

In accordance with **Section 26-52. Amendments (b) (2) b. 1.** "An extension of the same existing zoning district boundary. (Ord. 038-09HR; 7-21-09)" the subject parcel is eligible for rezoning.

Background

Zoning History

The original zoning as adopted September 7, 1977 was Commercial District (C-3). With the adoption of the 2005 Land Development Code the C-3 District was designated General Commercial District (GC).

Zoning District Summary

The Residential Single Family Medium Density District (RS-MD) is intended as a single family, detached residential district of medium densities, and the requirements for this district are designed to maintain a suitable environment for single family living.

Minimum lot area is 8,500 square feet, or as determined by DHEC. The maximum density standard: no more than one principal dwelling unit may be placed on a lot except for permitted accessory dwellings.

Based upon a gross density calculation*, the maximum number of units for this site is approximately: 5 dwelling units.

*Gross density calculations do not consider site characteristics or land set aside for infrastructure or opens space.

Direction	Existing Zoning	Use
North:	RU/CC-3	Undeveloped
South:	OI	Residence
East:	CC-3	Undeveloped
West:	GC	Nonconforming Motor Vehicles, Used Parts & Supplies

Discussion

Parcel/Area Characteristics

The parcel has access to Monticello Road, a four lane facility with a center turn lane. The subject parcel contains an unoccupied, red-brick, single-family residence previously used as an office (ADS Security) and an assortment of accessory structures. There are sidewalks along both sides of Monticello Road and no streetlights. The surrounding area is primarily characterized by a mix of residential and commercial land uses. Contiguous west of the subject parcel is a nonconforming automobile (used parts & supplies) operation. East of the subject parcel is undeveloped. The CC-3 zoning district is a mostly commercial district within the Crane Creek Master Plan. South of the site is a residential structure, which is zoned Office and Institutional District (OI).

Public Services

The subject parcel is within the boundaries of School District One. Eau Claire High School is located 1.7 miles southeast of the subject parcel on Monticello Road. The Crane Creek fire station (number 18) is located 2.2 miles northeast of the subject parcel on Fairfield Road. Records indicate that the parcel is in the City's water service area. Records indicate that sewer is handled by an onsite septic tank

Plans & Policies

Comprehensive Plan

The updated Richland County Comprehensive Plan, "PUTTING THE PIECES IN PLACE", designates this area as **Neighborhood Medium Density**.

Land Use and Character

Areas include medium-density residential neighborhoods and supporting neighborhood commercial scale development designed in a traditional neighborhood format. These neighborhoods provide a transition from Neighborhood (Low-Density) to more intense Mixed Residential (High-Density) urban environments. Multi-family development should occur near activity centers and within Priority Investment Areas with access to roadways with adequate capacity and multimodal transportation options. Nonresidential development may be considered for location along main road corridors and within a contextually-appropriate distance from the intersection of a primary arterial.

Desired Development Pattern

The primary use within this area is medium density residential neighborhoods designed to provide a mix of residential uses and densities within neighborhoods. Neighborhoods should be connected and be designed using traditional grid or modified grid designs. Non-residential uses should be designed to be easily accessible to surrounding neighborhoods via multiple transportation modes.

Traffic Characteristics

The 2013 SCDOT traffic count (Station # 249) located northwest of the subject parcel on Monticello Road identifies 9,300 Average Daily Trips (ADT's). This segment of Monticello Road is classified as a five lane undivided principal arterial, maintained by SCDOT with a design capacity of 33,600 ADT's. Monticello Road is currently operating at Level of Service (LOS) "A".

There are no planned or programmed improvements for this section of Monticello Road, either through SCDOT or the County Penny Sales Tax program.

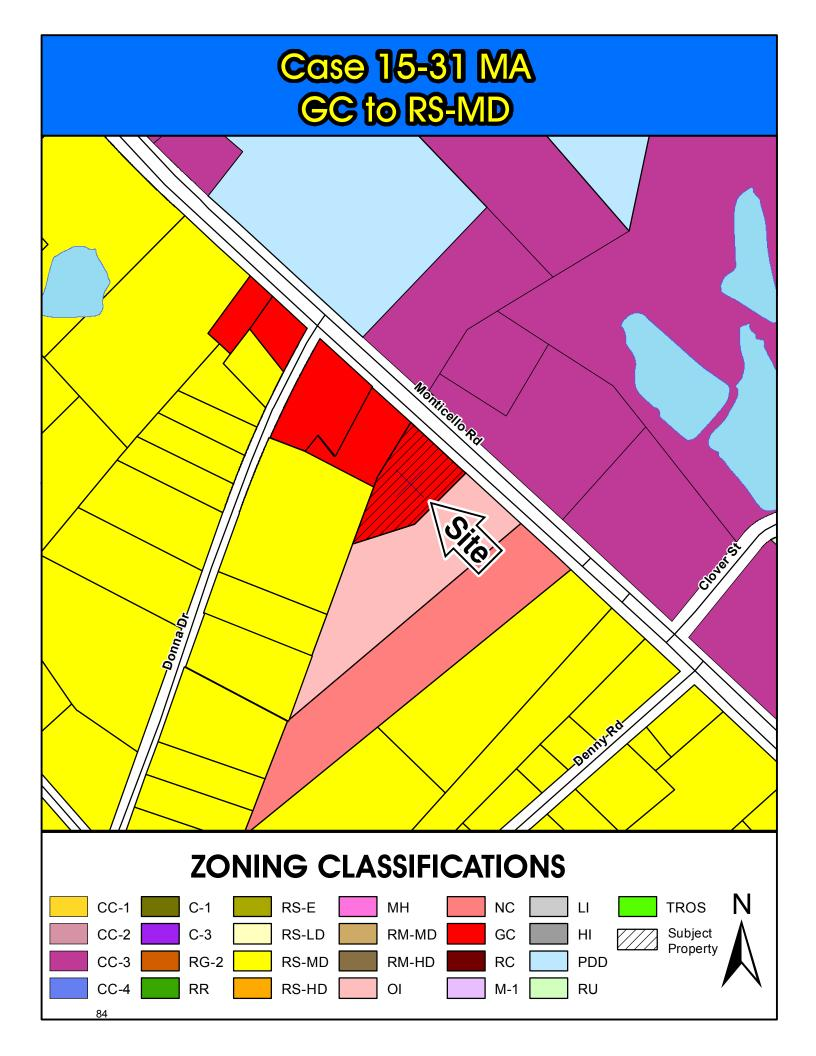
Conclusion

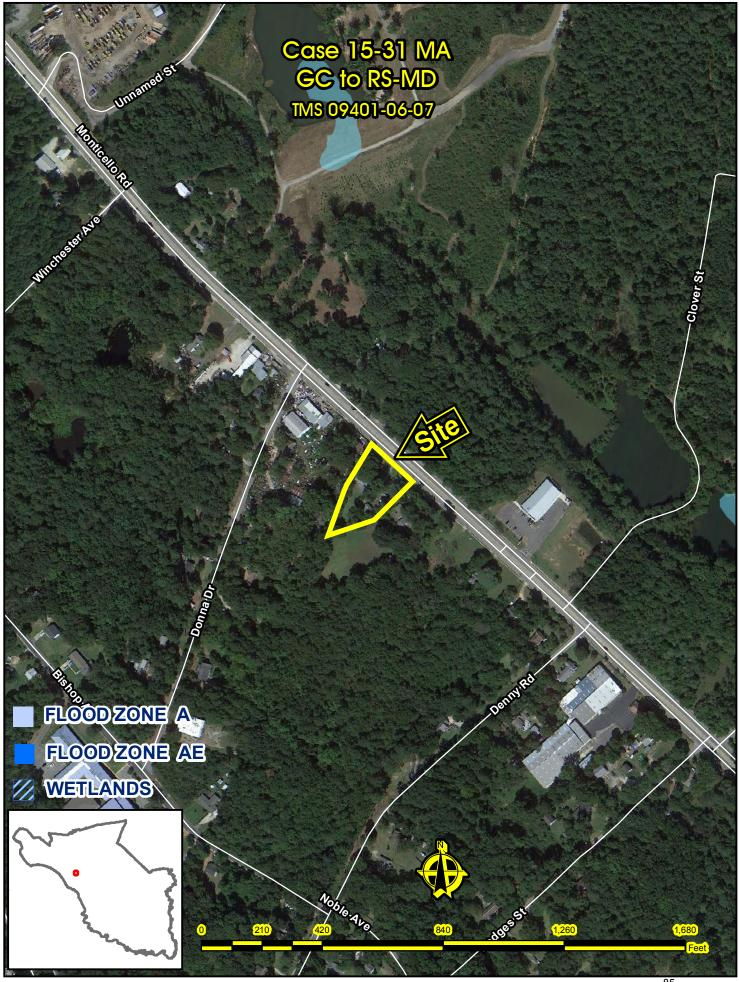
The proposed RS-MD District would be consistent with the objective for the Neighborhood Medium Density designation outlined in the Comprehensive Plan's Land Use Element. Further, staff is of the opinion that the proposed district would be consistent with the existing development pattern along the corridor.

For these reasons, staff recommends **Approval** of this map amendment.

Zoning Public Hearing Date

June 23, 2015.





CASE 15-31 MA From GC to RU

TMS# R09401-06-07

6423 Monticello Rd





Family Medium Density) would permit the introduction of the following uses The zoning change from GC (General Commercial) to RS-MD (Residential Single which were not allowed previously in the original zoning

USE TYPES	၁ဗ	RS-
Residential Uses		
Accessory Dwellings		SR
Single-Family, Detached		Ь
Single-Family, Zero Lot Line, Parallel		SR
Group Homes (9 or Less)		SR

STATE OF SOUTH CAROLINA COUNTY COUNCIL FOR RICHLAND COUNTY ORDINANCE NO. ____-15HR

AN ORDINANCE AMENDING THE RICHLAND COUNTY CODE OF ORDINANCES; CHAPTER 26, LAND DEVELOPMENT; ARTICLE II, RULES OF CONSTRUCTION; DEFINITIONS; SECTION 26-22, DEFINITIONS; SO AS TO ALTER THE DEFINITION OF "SUBDIVISION".

Pursuant to the authority granted by the Constitution and the General Assembly of the State of South Carolina, BE IT ENACTED BY THE RICHLAND COUNTY COUNCIL:

<u>SECTION I.</u> The Richland County Code of Ordinances, Chapter 26, Land Development; Article II, Rules Of Construction; Definitions; Section 26-22, Definitions; the definition of "Subdivision"; is hereby amended to read as follows:

Subdivision. All divisions of a tract or parcel of land into two (2) or more lots, building sites, or other divisions for the purpose, whether immediate or future, of sale, lease or building development. The definition of subdivision includes:

- (a) All division of land involving a new road or change in existing roads.
- (b) Re-subdivision involving a further division or relocation of lot lines of any lot or lots within a subdivision previously made and approved or recorded according to law.
- (c) The alteration of any roads or the establishment of any new roads within any subdivision previously made and approved or recorded according to law.
- (d) Combinations of recorded lots.

The following exceptions are included within this definition only for the purpose of requiring that Richland County have a record of these subdivisions:

- (a) The combination or recombination of portions of previously platted lots where the total number of lots is not increased and the resultant lots are equal to the standards of this chapter.
- (b) The division of land into parcels of five (5) acres or more where no new road is involved and plats of these exceptions must be received as information by the Richland County Planning and Development Services Department.
- (c) The combination or recombination of entire lots of record where no new road or change in existing roads is involved.

<u>SECTION II.</u> The Richland County Code of Ordinances, Chapter 26, Land Development; Article II, Rules Of Construction; Definitions; Section 26-22, Definitions; the definition of "Subdivision, administrative"; is hereby added in appropriate chronological order to read as follows:

Subdivision, administrative. The combination or recombination of portions of previously platted and recorded lots where the total number of lots is not increased and the resultant lots are equal to the applicable site development standards set forth in this chapter; the division of land into parcels of five (5) acres or more where it does not result in the creation of a new roadway or the widening of an existing roadway; the combination or recombination of entire lots of record where no new road or change in existing roads is involved; or the division of a parcel into two (2) lots which do not result in the construction of a new road or the improvement (including, but not limited to, paving and/or widening) of an existing road; or the construction of new water facilities, other than private on-site wells; or the construction of new sewerage facilities, other than roadside swales and culverts; and is not in conflict with any provision or portion of the comprehensive plan, official map, or this chapter.

<u>SECTION III.</u> The Richland County Code of Ordinances, Chapter 26, Land Development; Article II, Rules Of Construction; Definitions; Section 26-22, Definitions; the definition of "Subdivision, major"; is hereby amended to read as follows:

Subdivision, major. Any subdivision that does not meet the criteria for an <u>subdivision</u> exception (see subdivision definition) administrative subdivision or a minor subdivision.

<u>SECTION IV</u>. The Richland County Code of Ordinances, Chapter 26, Land Development; Article IV, Amendments and Procedures; Section 26-54, Subdivision Review and Approval; Subsection (c), Processes; Paragraph (1), Administrative Review"; is hereby amended to read as follows:

- (1) *Administrative review.*
 - a. Applicability. The following types of subdivisions are subject to administrative review in accordance with this section:
 - 1. The combination or recombination of portions of previously platted and recorded lots where the total number of lots is not increased and the resultant lots are equal to the applicable site development standards set forth in this chapter.
 - 2. The division of land into parcels of five (5) acres or more where it does not result in the creation of a new roadway or the widening of an existing roadway.

- 3. The combination or recombination of entire lots of record where no new road or change in existing roads is involved.
- 4. The division of a parcel into two (2) lots which do not result in the construction of a new road or the improvement (including, but not limited to, paving and/or widening) of an existing road; or the construction of new water facilities, other than private on site wells; or the construction of new sewerage facilities, other than on site septic tanks; or the construction of new storm drainage facilities, other than roadside swales and culverts; and is not in conflict with any provision or portion of the comprehensive plan, official map, or this chapter.
- ab. Submittal. Applications for administrative subdivision review shall be filed by the owner of the property or an authorized agent. The application shall be filed with the planning department. All documents/information required on the application must be submitted including the permit fee, as established by Richland County Council. Plats must be prepared by a South Carolina licensed land surveyor.
- be. Staff review. The planning department shall approve or deny the application within thirty (30) days after the submission date of a completed application. If the department does not provide the applicant with a notice of the application's status within thirty (30) days after the submission date of a completed application, then the application shall be deemed approved.
- **<u>cd.</u>** Public notification. No public notification is required for administrative subdivision review.
- <u>de</u>. Formal review. No formal review is required for administrative subdivision review.
- ef. Variances. Requests for variances, unless otherwise specified, shall be heard by the board of zoning appeals under the procedures set forth in Section 26-57 of this chapter. However, variances from the requirements set forth in Article IX. must be approved by the planning commission.
- fg. Appeals.
 - 1. Appeals shall be made to the Richland County Planning Commission, subject to the procedures set forth in Sec. 26-

- 58 and the payment of fees as established by Richland County Council.
- 2. Pursuant to the requirements of Section 6-29-1150 (c) of the South Carolina Code of Laws, any person who may have a substantial interest in the decision of the planning commission may appeal such decision to the circuit court, provided that a proper petition is filed with the Richland County Clerk of Court within thirty (30) days after receipt of the written notice of the decision by the applicant. An appeal shall cease all staff review regarding the subject property. However, a reconsideration request may be heard at the same time as an appeal is pending. Since an appeal to the circuit court must be based on the factual record generated during the subdivision review process, it is the applicant's responsibility to present whatever factual evidence is deemed necessary to support his/her position. In the alternative, also within thirty (30) days, a property owner whose land is the subject of a decision by the planning commission may appeal by filing a notice of appeal with the circuit court accompanied by a request for pre-litigation mediation in accordance with Section 6-29-1150 and Section 6-29-1155 of the South Carolina Code of Laws.

gh. Recordation/approval validity.

- 1. Recordation. A signed and sealed plat for an approved subdivision must be recorded by the applicant, within thirty (30) days of approval, with the Richland County Register of Deeds. The applicant shall provide the planning department with at least one (1) copy of the recorded plat. No building permits or manufactured home setup permits shall be issued until the department receives a copy of the recorded plat of the subject property.
- 2. *Approval validity*. Failure to record a plat within thirty (30) days shall invalidate the plat approval.
- <u>SECTION V</u>. The Richland County Code of Ordinances, Chapter 26, Land Development; Article IV, Amendments and Procedures; Section 26-54, Subdivision Review and Approval; Subsection (c), Processes; Paragraph (2), Minor Subdivision Review"; Subparagraph a.; is hereby amended to read as follows:
 - a. *Applicability*. The minor subdivision review process is required for those divisions of land that do not qualify for administrative

subdivision review, (see above) but which consist of less than fifty (50) lots. A minor subdivision shall not require engineered documents pertaining to design of infrastructure or the dedication of land to the county for open space or other public purpose. If a phased project, with fewer than fifty (50) lots in one or more phases, involves a total of fifty (50) or more lots within five (5) years of the recording of any prior phase, then the project shall be treated as a major subdivision, regardless of the size of the individual phases.

SECTION VI. Severability. If any section, subsection, or clause of this ordinance shall be deemed to be unconstitutional or otherwise invalid, the validity of the remaining sections, subsections, and clauses shall not be affected thereby.

SECTION VII. Conflicting Ordinances Repealed. All ordinances or parts of ordinances in conflict with the provisions of this ordinance are hereby repealed.

providence of this organization and in	is to be a second of the secon
SECTION VIII. Effective Date. This ordinance sh	nall be enforced from and after, 20
	RICHLAND COUNTY COUNCIL
	BY: Torrey Rush, Chair
ATTEST THIS THE DAY	
OF, 2015	
Michelle Onley Clerk of Council	
RICHLAND COUNTY ATTORNEY'S OFFICE	
Approved As To LEGAL Form Only No Opinion Rendered As To Content	
Public Hearing:	

First Reading: Second Reading: Third Reading:

STATE OF SOUTH CAROLINA COUNTY COUNCIL FOR RICHLAND COUNTY ORDINANCE NO. ____-15HR

AN ORDINANCE AMENDING THE RICHLAND COUNTY CODE OF ORDINANCES: LAND DEVELOPMENT; ARTICLE IV. **AMENDMENTS** CHAPTER 26, PROCEDURES: **SECTION** 26-54, **SUBDIVISION REVIEW** AND APPROVAL: SUBSECTION (C), PROCESSES; PARAGRAPH (3), MAJOR SUBDIVISION REVIEW; SUBPARAGRAPH D, BONDED SUBDIVISION PLAT REVIEW AND APPROVAL; CLAUSE 6, RECORDATION; AND SUBPARAGRAPH E, FINAL SUBDIVISION PLAT REVIEW AND APPROVAL; CLAUSE 6, RECORDATION; SO AS TO PROPERLY CROSS-REFERENCE TWO SUBSECTIONS.

Pursuant to the authority granted by the Constitution and the General Assembly of the State of South Carolina, BE IT ENACTED BY THE RICHLAND COUNTY COUNCIL:

<u>SECTION I.</u> The Richland County Code of Ordinances, Chapter 26, Land Development; Article IV, Amendments and Procedures; Section 26-54, Subdivision Review and Approval; Subsection (c), Processes; Paragraph (3), Major Subdivision Review; Subparagraph d., Bonded Subdivision Plat Review And Approval; Clause 6., Recordation; is hereby amended to read as follows:

6. Recordation. Once approved, prior to recordation, the bonded plat must be signed by the land development administrator or his/her designee. The approval of a bonded plat for a major subdivision shall not automatically constitute or affect an acceptance by the county of the dedication of any road, easement, or other ground shown upon the plat. Public acceptance of the lands must be by action of the Richland County Council. A bonded plat for a major subdivision must be recorded by the applicant within thirty (30) days of approval with the Richland County Register of Deeds. The applicant shall provide the planning department with at least five (5) copies of the recorded plat. Except as allowed under Section 26-54(b)(3)e.7. (c)(3)c.6. of this chapter, no building permits or manufactured home setup permits shall be issued until the department receives a copy of the recorded plat of the subject property. If the developer fails to complete the bonded infrastructure improvements and submit a complete application for final subdivision plat approval within the specified time period, the county may proceed to collect the financial surety and assume responsibility for completing the required infrastructure improvements.

<u>SECTION II.</u> The Richland County Code of Ordinances, Chapter 26, Land Development; Article IV, Amendments and Procedures; Section 26-54, Subdivision Review and Approval; Subsection (c), Processes; Paragraph (3), Major Subdivision Review; Subparagraph e., Final Subdivision Plat Review And Approval; Clause 6., Recordation; is hereby amended to read as follows:

6. *Recordation*. Once approved, prior to recordation, the final plat must be signed by the land development administrator or his/her designee. A final

plat for a major subdivision must be recorded by the applicant within thirty (30) days of approval with the Richland County Register of Deeds. The applicant shall provide the planning department with at least five (5) copies of the recorded plat. The approval of a final plat for a major subdivision shall not automatically constitute or affect an acceptance by the county of the dedication of any road, easement, or other ground shown upon the plat. Public acceptance of the lands must be by action of the Richland County Council. Except as allowed under Section 26-54(b)(3)e.7. (c)(3)c.6., or unless an optional bonded plat has already been approved and recorded, no building permits or manufactured home setup permits shall be issued until the department receives a copy of the recorded final plat of the subject property.

<u>SECTION III.</u> <u>Severability</u>. If any section, subsection, or clause of this ordinance shall be deemed to be unconstitutional or otherwise invalid, the validity of the remaining sections, subsections, and clauses shall not be affected thereby.

<u>SECTION IV.</u> <u>Conflicting Ordinances Repealed</u>. All ordinances or parts of ordinances in conflict with the provisions of this ordinance are hereby repealed.

SECTION V. Effective Date. This ordinance shall be enforced from and after _______,

2015.	
	RICHLAND COUNTY COUNCIL
	BY: Torrey Rush, Chair
ATTEST THIS THE DAY	
OF, 2015	
S. Monique McDaniels Clerk of Council	

Public Hearing: First Reading: Second Reading: Third Reading:

STATE OF SOUTH CAROLINA COUNTY COUNCIL FOR RICHLAND COUNTY ORDINANCE NO. ____-15HR

AN ORDINANCE AMENDING THE RICHLAND COUNTY CODE OF ORDINANCES; CHAPTER 26, LAND DEVELOPMENT; SO AS TO ADD TOWNHOUSES AS A PERMITTED USE WITH SPECIAL REQUIREMENTS IN THE RM-MD AND RM-HD ZONING DISTRICTS.

Pursuant to the authority granted by the Constitution and the General Assembly of the State of South Carolina, BE IT ENACTED BY THE RICHLAND COUNTY COUNCIL:

<u>SECTION I.</u> The Richland County Code of Ordinances, Chapter 26, Land Development; Article II, Rules of Construction/Definitions; Section 26-22, Definitions; is hereby amended to include in the appropriate alphabetical order, the following definition:

<u>Townhouse</u>: A single-family dwelling unit attached by fireproof common walls to other similar type units, each unit having an open space for light, air, and access in the front and rear. There shall be not less than three (3) or more than seven (7) such units connected together.

<u>SECTION II.</u> The Richland County Code of Ordinances, Chapter 26, Land Development; Article V, Zoning Districts And District Standards; Section 26-141, Table of Permitted Uses, Permitted Uses with Special Requirements, and Special Exceptions; Subsection (f), Table of Permitted Uses, Permitted Uses with Special Requirements, and Special Exceptions; "Residential Uses" of Table 26-V-2.; is hereby amended to read as follows:

(ORDINANCE CONTINUES ON NEXT PAGE)

	TROS	RU	RR	RS-E	RS-LD	RS-	RS-HD	MH	RM-	RM-	10	NC	RC	CC	M-1	LI	HI
USE TYPES						MD			MD	HD							
Residential Uses																	
Accessory Dwellings		SR	SR	SR	SR	SR	SR		Ь	Ь					SR		
Common Area Recreation and		Ь	Ь	Ь	Ь	Ь	Ь	Ь	Ь	Ь	Ь	Ь	Ь	Ь			
Service Facilities																	
Continued Care Retirement Communities		SE	SE						SR	SR	SR		SR	SR			
Dormitories										Ь	SE			SE			
Dwellings, Conventional or Modular																	
Multi-Family, Not Otherwise									Ь	Ь				Ь			
Listed																	
Single-Family, Detached		Ь	Ь	d	Ь	Ь	Ь	Ь	Ь	Ь							
Single-Family, Zero Lot Line,						SE	SE		SR	SR				SR			
Common																	
Single-Family, Zero Lot Line,				SR	SR	SR	SR		SR	SR							
Parallel																	
<u>Townhouses</u>									$\overline{ m SR}$	$\overline{ m SR}$							
Two-Family									Ь	Ь							
Dwellings, Manufactured Homes on Individual Lots		SR	SR	SR				SR							SE		
Fraternity and Sorority Houses									Ь	Ь	Ь			Ь			
Group Homes (9 or Less)		SR	SR	SR	SR	SR	SR	SR	SR	SR							
Group Homes (10 to 15)		SR								SE	SE	SE	SE	SE			
Manufactured Home Parks								SR									
Rooming and Boarding Houses										SE	SE	SE	SE	Ь			
Special Congregate Facilities											SE			SE			

<u>SECTION III.</u> The Richland County Code of Ordinances; Chapter 26, Land Development; Article VI, Supplemental Use Standards; Section 26-151, Permitted Uses with Special Requirements; Subsection (b), Permitted Uses with Special Requirements Listed by Zoning District; is hereby amended by the insertion of a new paragraph to read as Paragraph "(72) Townhouse – RS-MD, RS-HD", the existing Paragraph (72) is renumbered to read as Paragraph (73), and all remaining paragraphs are renumbered in appropriate chronological order.

<u>SECTION IV.</u> The Richland County Code of Ordinances; Chapter 26, Land Development; Article VI, Supplemental Use Standards; Section 26-151, Permitted Uses with Special Requirements; Subsection (c), Standards; is hereby amended by the insertion of a new paragraph to read as Paragraph "(72) Townhouse", the existing Paragraph (72) is renumbered to read as Paragraph (73), and all remaining paragraphs are renumbered in appropriate chronological order.

(72) *Townhouses*.

- <u>a. Use districts: Residential, Multi-Family, Medium Density;</u>
 <u>Residential, Multi-Family, High Density.</u>
- b. The minimum lot area shall be 1,500 square feet.
- c. The minimum lot width shall be twenty (20) feet.
- d. If parking is provided underneath the structure or in the front yard, the minimum front yard setback shall be twenty (20) feet. The minimum front yard setback shall be ten (10) feet if parking is provided in the rear yard.
- e. The maximum height of structures shall be three (3) stories or forty-five (45) feet.
- f. A side yard setback of at least five (5) feet shall be provided between the end units of a row and a side lot line; however, when the side lot line is a street line or driveway, the side yard setback adjacent to such street shall be at least ten (10) feet.
- The rear yard setback shall be twenty (20) feet; however, when required vehicular parking space is provided in the rear yard, minimum rear yard depth shall be twenty-five (25) feet, provided that no rear yard shall be required for simultaneously constructed units abutting at the rear and sharing for their full width a common nonbearing wall which complies with the building code.
- h. The building foot print of the principle structure shall not cover more than fifty (50%) percent of the lot area.

- i. All common driveways, parking areas, open spaces or other amenities shall have provisions for perpetual maintenance by the property owners association or property owner(s)
- j. No more than seven (7) dwellings shall be constructed or attached together in a continuous row, and no such row shall exceed two hundred (200) feet in length.
- k. An accessory building, excluding carports or garages, shall be permitted in the rear yard provided it does not exceed one hundred (100) square feet in gross floor area and meets the required side yard setback.

<u>SECTION V.</u> The Richland County Code of Ordinances, Chapter 26, Land Development; Article VII, General Development, Site, and Performance Standards; Section 26-173, Off-street Parking Standards; Subsection (c), Number of Spaces Required; "Residential Uses" of Table 26-VII-1.; is hereby amended to read as follows:

	PAR	RKING SPACES REQUIRED				
TYPE OF LAND USE		* (Mid-range to Max	imum must enhance			
	Minimum	water quality	treatment)			
		Mid-range	Maximum **			
Residential Uses						
Accessory Dwellings	One (1) Per Dwelling	N/A	One (1) Per Dwelling			
Boardinghouses	One (1) for Every	Two (2) for Every	One Per Room Plus			
	Two (2) Rooms Plus	Three (3) Rooms Plus	One (1) for the			
	One (1) for the	One (1) for the	Resident Manager			
	Resident Manager	Resident Manager				
Child and Adult Day Care	As for Single-Family		As for Single-Family			
Homes, Family	Dwellings, Plus One	N/A	Dwellings, Plus Two			
	(1) Additional Space		(2) Additional Spaces			
Continued Care	One (1) for Every	One (1) and One-Half	Two (2) for Every			
Retirement Communities	Dwelling Unit Plus	$(1\frac{1}{2})$ for Every	Dwelling Unit Plus			
	One (1) for Every	Dwelling Unit Plus	One (1) for Every			
	Two (2) Employees	One (1) for Every Two	Employee on the			
	on Shift of Greatest	(2) Employees on Shift	Shift of Greatest			
	Employment	of Greatest	Employment			
		Employment				
Dwellings, Two-Family or	Two (2) Spaces for		Three (3) Spaces for			
Single-Family,	Every Dwelling Unit	N/A	Every Dwelling Unit			
<u>Townhouses</u> , or						
Manufactured Homes on						
Individual Lots						
Dwellings, Multi-Family	Two (2) Spaces for	Two and One-Half	Three (3) Spaces for			
	Every Dwelling Unit	(2½) Spaces for Every	Every Dwelling Unit			

		Dwelling Unit	
Manufactured Home	Two (2) Per	Two and One-Half	Three (3) Per
Parks	Manufactured Home	(2½) Per Manufactured	Manufactured Home
		Home	
Special Congregate	One (1) Per Resident		One (1) Per Resident
Facilities	Staff Plus Two (2)	N/A	Staff Plus One (1) for
	for Every Three (3)		Every
	Staff/Volunteers on		Staff/Volunteer on
	Shift of Greatest		Shift of Greatest
	Employment Plus		Employment Plus
	One (1) for Each		One (1) for Each
	Vehicle Used in the		Vehicle Used in
	Operation		Operation

<u>SECTION VI.</u> The Richland County Code of Ordinances, Chapter 26, Land Development; Article VII, General Development, Site, and Performance Standards; Section 26-173, Off-street Parking Standards; Subsection (d), Design of Parking Areas; Paragraph (2), Maneuvering Space; Subparagraph a., General; is hereby amended to read as follows:

a. General. All off-street parking areas, with the exception of parking areas for single-family detached, and two-family dwellings, and townhouses, shall be so designed that vehicles will not be required to back onto a public road when leaving the premises. All parking areas shall be designed so that there is sufficient area for access to all parking spaces and safe maneuvering within the parking area.

<u>SECTION VII.</u> <u>Severability</u>. If any section, subsection, or clause of this ordinance shall be deemed to be unconstitutional or otherwise invalid, the validity of the remaining sections, subsections, and clauses shall not be affected thereby.

<u>SECTION VIII.</u> <u>Conflicting Ordinances Repealed</u>. All ordinances or parts of ordinances in conflict with the provisions of this ordinance are hereby repealed.

<u>SECTION IX.</u> <u>Effective Date</u>. This ordinance shall be enforced from and after _______, 2015.

BY:		
	Torrey Rush, Chair	

RICHLAND COUNTY COUNCIL

ATTEST THIS THE DAY	
OF, 2015	
S. Monique McDaniels	
Clerk of Council	
RICHLAND COUNTY ATTORNEY	"S OFFICE
Approved As To LEGAL Form Only	
No Opinion Rendered As To Content	

Public Hearing: First Reading: Second Reading: Third Reading:

RICHLAND COUNTY GOVERNMENT



Planning and Development Services Department

PLANNING DIRECTOR'S REPORT OF COUNCIL ACTIONS ZONING PUBLIC HEARING April 28, 2015 7:00 PM

Call to Order: Honorable Torrey Rush, Chair

Additions/Deletions to the Agenda: None.

Adoption of the Agenda: Approved unanimously.

Map Amendments:

Case # 15-09 MA, Patrick Palmer, RS-MD to RC (5.23 acres), TMS # 20500-04-27(p), Rimer Pond Road and Longtown East: Council unanimously deferred the public hearing and any action on the rezoning request to the May 26, 2015 Zoning Public Hearing. The Chair requested a copy of the April Planning Commission's minutes. ACTION: PLANNING

Case # 15-11 MA, Mark & Cynthia Harrelson, RS-HD to RU (4.04 acres), TMS # 25002-03-03(p), 4430 Old Leesburg Road: The public hearing was opened and no one spoke. The public hearing was closed. Council unanimously approved the rezoning request and gave first reading to the ordinance. Mr. Jackson requested that staff give him advance notice of any future rezoning requests in his district. ACTION: PLANNING, CLERK OF COUNCIL

Case # 15-14 MA, Jeff Joyner, RU to LI (2.05 acres), TMS # 20300-02-19, 360 Lee Road: The public hearing was opened and no one spoke. The public hearing was closed. Council unanimously denied the rezoning request. ACTION: PLANNING

Case # 15-16 MA, Elias Dib, OI to RM-MD (3.25 acres), TMS # 17216-10-24, Summer Valley Drive: The public hearing was opened and no one spoke. The public hearing was closed. Council unanimously approved the rezoning request and gave first reading to the ordinance. ACTION: PLANNING, CLERK OF COUNCIL

Case # 15-17 MA, Two Notch Commercial Development, MH to GC and NC to GC (1.68 acres), TMS # 22914-02-03 & 09, Two Notch Road and Aubrey Street: The public hearing was opened and no one spoke. The public hearing was closed. Council unanimously approved the rezoning request and gave first reading to the ordinance. ACTION: PLANNING, CLERK OF COUNCIL

Text Amendments:

An Ordinance Amending the Richland County Code Of Ordinances; Chapter 26, Land Development; so as to remain in compliance with the National Flood Insurance Program upon the adoption of the new Flood Insurance Rate Map. The second public hearing was opened and no one spoke. The public hearing was closed. Council unanimously approved the text amendment and gave first reading to the ordinance. Mr. Malinowski stated that he was going to get with staff regarding some questions he had about the ordinance and requested that this item not be put on the consent agenda when it goes to Council for second reading.

Adjournment: Council adjourned at 7:08 p.m.



Development Review Team Project for April 30, 2015 at 10:00 am, 1:00 pm & 2:30 pm

Project #	Development	Location	Council District	Lots/ Units/ Square Feet	Acres
SP15-047	Costco Columbia TMS # R04913-01-01, 04914-01-01, & 02	507 Piney Grove Road DISAID	2 pro	152,886 sf	31.17
SD15-017	Green Hill Parish TMS # R25800-03-40 Sketch Plan	10682 Two Notch Road	9 pro	223 lots	60.91
SP15-049	Sam's Club #4872-00 TMS # R22910-01-15	715 Fashion Drive	9 Pro	136,455 Ved	24.285

Development Review Team Members

Tracy Hegler, Planning Director
Geonard Price, Deputy Planning Director/Zoning Administrator
William Simon, Engineer II—Development Division Manager
Andrea Bolling, Floodplain Administrator
Carroll Williamson, Land Development Administrator
Miranda Spivey, Fire Marshal