RICHLAND COUNTY PLANNING COMMISSION



July 15, 2019

Special Called Meeting

Council Chambers 2020 Hampton Street Columbia, SC 29202

RICHLAND COUNTY PLANNING COMMISSION

Monday, July 15, 2019
Agenda
3:00 PM
2020 Hampton Street
2nd Floor, Council Chambers

Special Called Meeting

Chairman – Stephen Gilchrist Vice Chairman – Heather Cairns

Beverly Frierson • Mettauer Carlisle • Prentiss McLaurin
David Tuttle • Wallace Brown • Jason Branham

- **III. CONSENT AGENDA [ACTION]**
 - a. PRESENTATION OF MINUTES FOR APPROVAL June 2019
 - b. ROAD NAMES
 - c. MAP AMENDMENTS

Case # 19-024 MA

 Taiese and William Macilwinen
 RU to RS-LD (.86 acres)
 121 Rucker Road
 TMS# R01316-01-09
 PDSD Recommendation – Approval Page 1

2. Case # 19-025 MA
Patrick S. Noh
RU to GC (6.26 acres)

District 9
Calvin Jackson

10668 Two Notch Road TMS# R25900-07-01 & R25800-03-04 PDSD Recommendation – Disapproval Page 9

3. Case # 19-026 MA

Paul Elias M-1 to HI (15 acres) 1700 Longwood Road

TMS# R16100-02-02, 16 (Portion of) & 21 (Portion of)

PDSD Recommendation – Approval

Page 17

4. Case # 19-028 MA

Lanier Bowman

RS-LD to OI (.52 acres)

1526 Elmtree Road

TMS# R16414-05-04

PDSD Recommendation - Disapproval

Page 25

District 10
Dalhi Mvers

District 1

Bill Malinowski

District 11

Chakisse Newton

Case # 19-029 MA
 John Sells
 OI to RS-MD (.6 acres)
 1323 Means Avenue
 TMS# R07307-05-07
 PDSD Recommendation – Approval Page 33

District 4
Paul Livingston

Case # 19-030 MA
 Madison Pickrel
 RU to RS-LD (65.41 acres)
 230-258 Sand Farm Trail
 TMS# R20400-01-05, 06, 07, 08, 14, & 15
 PDSD Recommendation – Approval
 Page 41

District 9
Calvin Jackson

Case # 19-031 MA
 Mildred B. Taylor
 M-1 to RS-MD (7.21 acres)
 1216 Killian Loop
 TMS# R14700-06-05 & R14781-04-15
 PDSD Recommendation – Approval
 Page 49

<u>District 7</u> Gwendolyn Kennedy

- **IV. OTHER BUSINESS [ACTION]**
 - A. Planning Commission Retreat
- V. LAND DEVELOPMENT CODE REWRITE [ACTION]
- VI. CHAIRMAN'S REPORT
- VII. PLANNING DIRECTOR'S REPORT

 A. Report of Council
- VIII. ADJOURNMENT

MEETING FORMAT

The Planning Commission uses the consent agenda to approve non-controversial or routine matters by a single motion and vote. If a member of the Planning Commission, the Planning Staff or the general public wants to discuss an item on the consent agenda (at the beginning of the meeting), that item is removed from the consent agenda and considered during the meeting. The Planning Commission then approves the remaining consent agenda items.

Persons wishing to speak on an agenda item are requested to sign the item's sign-in sheet located at the back of County Council Chambers. Meeting attendees are usually given two (2) minutes to speak; the time limit is at the discretion of the Chair of the meeting and may be limited when appropriate.

Speakers' comments should be addressed to the full body. Requests to engage a Commission Member, County staff or applicants in conversation will not be honored. Abusive language is inappropriate.

After persons have spoken, the hearing is closed and brought back to Commission level for discussion and action. There is no further comment permitted from the audience unless requested by the Commission.

ZONING PUBLIC HEARING

The Planning Commission is a recommending body to Richland County Council. Recommendations for "Approval" or "Disapproval" are forwarded to County Council for their consideration at the next Zoning Public Hearing. The Zoning Public Hearing is another opportunity to voice your opinion for or against a rezoning or amendment to the Land Development Code and is open to the public. The County Council Zoning Public Hearing is usually scheduled for the 4th Tuesday of the month at 7:00 p.m. Check the County's website for dates and times.

RICHLAND COUNTY COMMUNITY PLANNING & DEVELOPMENT

2020 Hampton Street Columbia, SC 29204



To: Planning Commission Members, Interested Parties **From**: Alfreda W. Tindal, E9-1-1 Addressing Coordinator

Date: June 18, 2019

Subject: July '2019 Street Name (s) Approval Request List

Pursuant Section 6-29-1200(A) SC Code of Laws requires the Planning Commission to approve street names. Specially, states "...A local planning commission created under the provisions of this chapter shall, by proper certificate, approve and authorize the name of a street or road laid out within the territory over which the commission has jurisdiction..."

The proposed street names have been reviewed and incompliance with Richland County & State Statue Road Naming Standards.

Action Requested: The Planning Commission Board approval of the following street name (s):

Proposed Street Name (s)	Applicant/ Contact	Development Name/Location	Property TMS #	Council District (Honorable)
1 De Cibbe Deed	Datay Cibba Hararaya	Hair Dramants	D26400 02 42	Calvin "Chin" Ingkaan (0)
1. Bo Gibbs Road	Patsy Gibbs Hargrove	Heir Property	R26100-03-13	Calvin "Chip" Jackson (9)
2. Misty Knoll	Mike Dinkins, CEC	N/A	N/A	N/A
3. Morning Mist				
4. Calming Dusk				
5. Graceful Doe				
6. Peaceful Fawn				
7. Cool Haze				
8. Bluewing	Jeremy Lechner, CEC	Townes of Longreen	R17500-03-06	Joyce Dickerson (2)
9. Sharptail				
10. Snipe				
11. Woodcock				
12. Greenwing				



Map Amendment Staff Report

PC MEETING DATE: July 15, 2019 RC PROJECT: 19-024 MA

APPLICANT: Taiese and William MacIlwinen

LOCATION: 121 Rucker Road

TAX MAP NUMBER: R01316-01-09

ACREAGE: .86 acre
EXISTING ZONING: RU
PROPOSED ZONING: RS-LD

PC SIGN POSTING: July 3, 2019

Staff Recommendation

Approval

Eligibility for Map Amendment Request

Section 26-52. Amendments

Minimum area for zoning map amendment application. No request for a change in zoning classification shall be considered that involves an area of less than two (2) acres, except changes that involve one of the following:

(b) (2) b. 4.

4. An extension of the same existing zoning district boundary. (Ord. 038-09HR; 7-21-09)

Background

Zoning History

The original zoning as adopted September 7, 1977 was Rural District (RU).

Zoning History for the General Area

A group of parcels north of the site were rezoned from Rural (RU) to Residential Single-family Low Density (RS-LD) District under case number 08-038MA.

A group of parcels further west of the site with frontage along Rucker Road were rezoned from Rural (RU) to Residential Single-family Low Density (RS-LD) District under case number 04-027MA.

Zoning District Summary

The Residential Single Family Low Density District (RS-LD) is intended as a single family, detached residential district, and the requirements for this district are designed to maintain a

suitable environment for single family living. Non-single family development normally required to provide the basic elements of a balanced and attractive residential area is also permitted. Minimum lot area is 12,000 square feet, or as determined by DHEC, but in no case shall it be less than 12,000 square feet. The maximum density standard: no more than one principal dwelling unit may be placed on a lot except for permitted accessory dwellings.

Based upon a gross density calculation*, the maximum number of units for this site is approximately: 3 dwelling unit.

*In calculating the maximum number of dwelling units, site characteristics, restrictions, land used for installation of infrastructure (which often amounts to 20-30% of the site), or application of open space provisions are not taken into consideration

Direction	Existing Zoning	Use
North:	RU	Lake Murray
South:	RU/RU	Residence / Residence
East:	RU/RU	Residence / Residence
West:	RS-LD	Residence

п	ic	\sim 11	00	in	n
$\boldsymbol{\nu}$	15	ьu	SS	IU	
	_		-		

Parcel/Area Characteristics

The site has frontage along Rucker Road. The site has a residential structure presently. There are no sidewalks or streetlights along this section of Rucker Road. The surrounding and immediate area is primarily characterized by residential uses and zoning districts. West, south and east of the site are single-family residences, zoned RS-LD, RU, and RU, respectively. North of the site is Lake Murray, which has an RU zoning.

Public Services

The Ballentine fire station (station number 20) is located on Broad River Road, approximately 3.21 miles east of the subject parcel. There are no fire hydrants in the immediate area. Records indicate that the parcel is in the City of Columbia's water service area and located in Richland County's sewer service area. Records also indicate that the current structure is on well and septic.

Being within a service area is not a guarantee that services are available to the parcel.

Plans & Policies

The 2015 Richland County Comprehensive Plan, "PUTTING THE PIECES IN PLACE", designates this area as **Neighborhood** (Low-Density).

Land Use and Design

Areas where low-density residential is the primary use. These areas serve as a transition between Rural and Neighborhood (Medium-Density) areas, and are opportunities for low-density traditional neighborhood development and open space developments that preserve open spaces and natural features. Commercial development should be located within nearby Neighborhood Activity Centers, and may be considered for location along main road corridors and within a contextually-appropriate distance from the intersection of a primary arterial. Places of worship and parks are appropriate institutional uses, but should be designed to mitigate

impacts on surrounding neighborhoods. Industrial development with significant community impacts (i.e., noise, exhaust, odor, heavy truck traffic) is discouraged in these areas.

Desired Development Pattern

Lower-density, single-family neighborhood developments are preferred. Open space developments that provide increased densities in trade for the protection of open spaces and recreational areas are also encouraged (see Desired Pattern for Rural areas for more information on open space developments). Residential developments that incorporate more open spaces and protection of natural areas through the use of natural stormwater management techniques, such as swales, are encouraged. Homes in neighborhoods can be supported by small-scale neighborhood commercial establishments located at primary arterial intersections, preferably within Neighborhood Commercial Activity Centers.

Traffic Characteristics

The 2018 SCDOT traffic count (Station (559) located northwest of the subject site Johnson Marina Road identifies 2,500 Average Daily Trips (ADTs). Johnson Marina Road is classified as a two lane undivided major collector, maintained by SCDOT with a design capacity of 8,600 ADTs. This section of Johnson Marina Road is currently operating at Level of Service (LOS) "A"

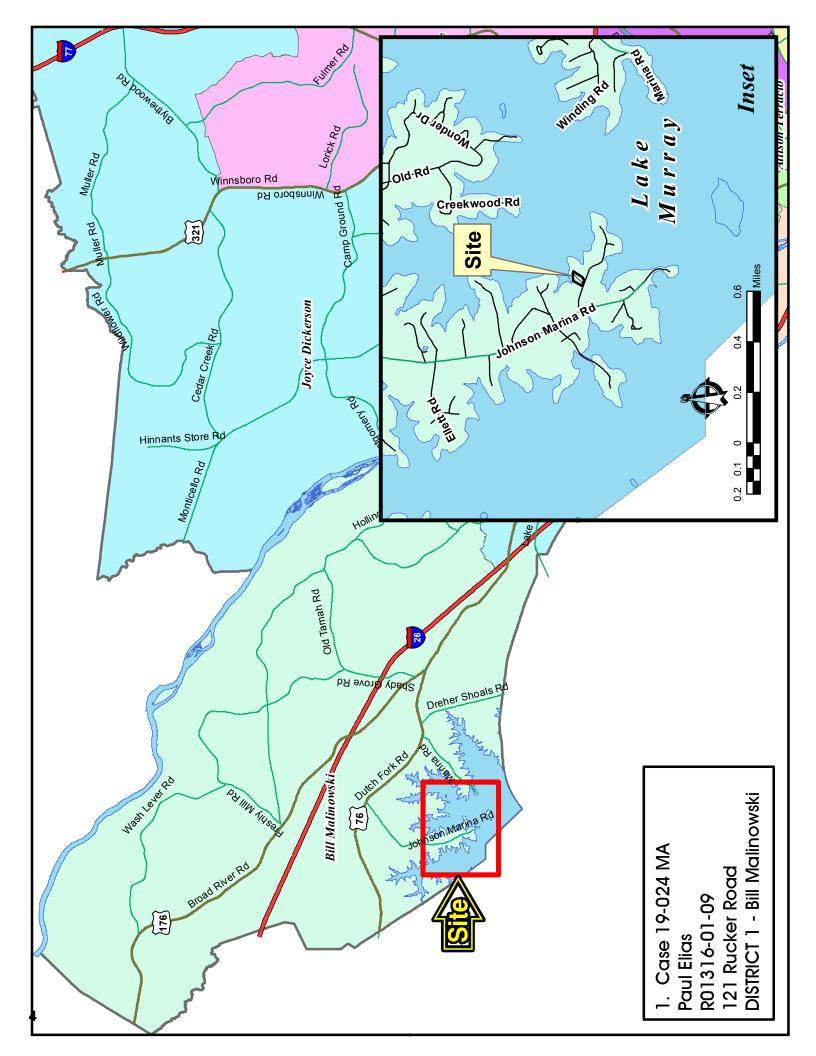
The ADT's are the total volume of traffic passing a point on a roadway during a 24-hour period. ADT's data is collected by SCDOT.

There are no planned or programmed improvements for this section of Johnson Marina Road through the County Penny Sales Tax program. There are programed improvements for the intersection of Johnson Marina Road and Dutch Fork Road through SCDOT.

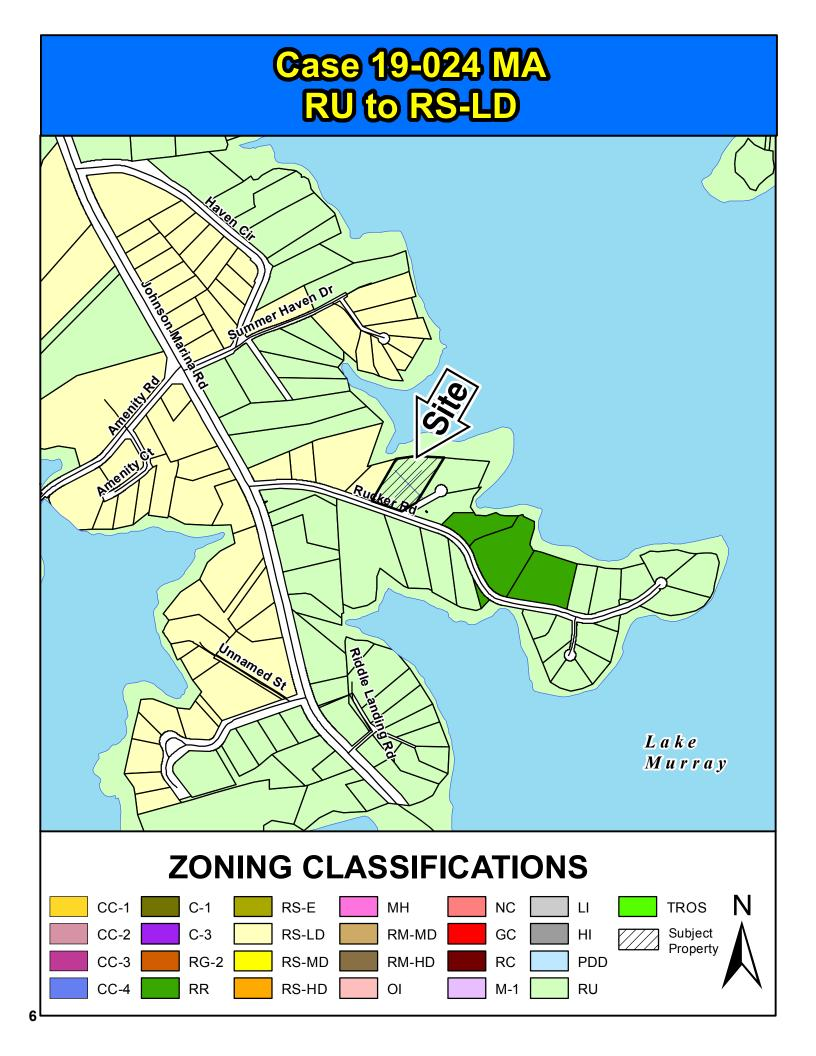
Conclusion

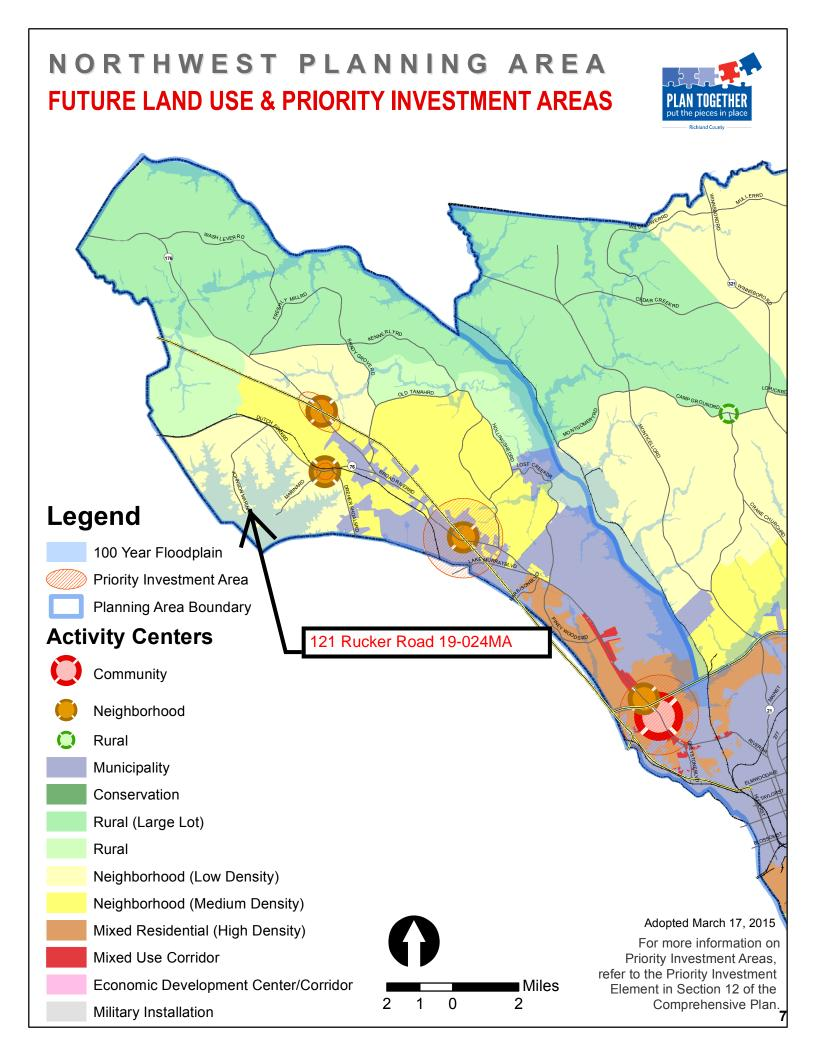
Staff recommends **Approval** of this map amendment. The proposed rezoning would be consistent with the objectives outlined in the Comprehensive Plan. The proposed residential district is in character with the land uses and desired development pattern recommended in the 2015 Comprehensive Plan for the Neighborhood (Low-Density) designation and those of the surrounding area.

Zoning Public Hearing Date











Map Amendment Staff Report

PC MEETING DATE: July 15, 2019
RC PROJECT: 19-025 MA
APPLICANT: Patrick S. Noh

LOCATION: 10668 Two Notch Road

TAX MAP NUMBER: R25900-07-01 and R25800-03-04

ACREAGE: 6.26 acres

EXISTING ZONING: RU PROPOSED ZONING: GC

PC SIGN POSTING: July 3, 2019

Staff Recommendation

Disapproval

Background

Zoning History

The original zoning as adopted September 7, 1977 was Rural District (RU).

Zoning History for the General Area

The Planned Development District (PDD) to the south and east was rezoned under Ordinance Number 065-99HR (case number 99-050MA) and further amended under Ordinance Number 033-14HR (case number 14-09MA).

The Office and Institutional District (OI) parcels north of the subject parcels were rezoned under Ordinance Number 018-07HR (case number 07-01MA).

Zoning District Summary

The General Commercial (GC) District is intended to accommodate a variety of commercial and non-residential uses characterized primarily by retail, office, and service establishments oriented primarily to major traffic arteries or extensive areas of predominantly commercial usage and characteristics.

No minimum lot area, except as required by DHEC. The maximum allowed density for residential uses is sixteen (16) dwelling units per acre.

Based upon a gross density calculation, the maximum number of units for this site is approximately: 100 dwelling units*.

Direction	Existing Zoning	Use
North:	OI/OI	Office/Undeveloped
South:	PDD/ PDD	Undeveloped/Multi-family residential
East:	OI	Agricultural
West:	RU	Undeveloped

Discussion

Parcel/Area Characteristics

The subject site is currently undeveloped. The parcel has frontage along Two Notch Road and Old National Highway. This section of Two Notch Road is a two-lane undivided primary arterial, without sidewalks or streetlights. West of the site Two Notch Road narrows from five lanes to two. Old National Highway is a two-lane local road without sidewalks or streetlights. The general area is characterized by residential and agricultural uses with limited office and institutional uses and Ol zoned properties. There is an undeveloped Ol District property north of the site and a developed Ol District parcel with an office. South of the subject site is a multifamily residential property and an undeveloped tract zoned PDD. East of the site is a property zoned Ol with agricultural uses. West of the site is an undeveloped property zoned RU.

Public Services

The subject parcel is within the boundaries of Richland School District Two. Catawba Trail Elementary School is located approximately .16 miles southeast of the subject parcel on Old National Highway. Records indicate that the parcel is in the City of Columbia's water and Palmetto Utilities sewer service areas. There is a fire hydrant located adjacent to the subject site. The Northeast fire station (number 4) is located 1.4 miles south of the subject parcel on Spears Creek Church Road.

Being within a service area is not a guarantee that services are available to the parcel.

Plans & Policies

The 2015 Richland County Comprehensive Plan, "PUTTING THE PIECES IN PLACE", designates this area as **Neighborhood Medium Density**.

Land Use and Character

Areas include medium-density residential neighborhoods and supporting neighborhood commercial scale development designed in a traditional neighborhood format. These neighborhoods provide a transition from Neighborhood (Low-Density) to more intense Mixed Residential (High-Density) urban environments. Multi-family development should occur near activity centers and within Priority Investment Areas with access to roadways with adequate capacity and multimodal transportation options. Nonresidential development may be considered for location along main road corridors and within a contextually-appropriate distance from the intersection of a primary arterial.

Desired Development Pattern

The primary use within this area is medium density residential neighborhoods designed to provide a mix of residential uses and densities within neighborhoods. Neighborhoods should be connected and be designed using traditional grid or modified grid designs. Non-residential uses should be designed to be easily accessible to surrounding neighborhoods via multiple transportation modes.

Traffic Characteristics

The 2018 SCDOT traffic count (Station #119) located northeast of the subject parcel on Two Notch Road identifies 12,300 Average Daily Trips (ADTs). This segment of Two Notch Road is classified as a two-lane undivided Principal Arterial, maintained by SCODT with a design capacity of 14,600 ADTs. This section of Two Notch Road is currently operating at Level of Service (LOS) "C".

The 2018 SCDOT traffic count (Station # 120) located west of the subject parcel on Two Notch Road identifies 19,500 Average Daily Trips (ADT's). This section of Two Notch Road is classified as five lane undivided Principal Arterial road, maintained by SCDOT with a design capacity of 33,600 ADT's. This section of Two Notch Road is currently operating at Level of Service (LOS) "B".

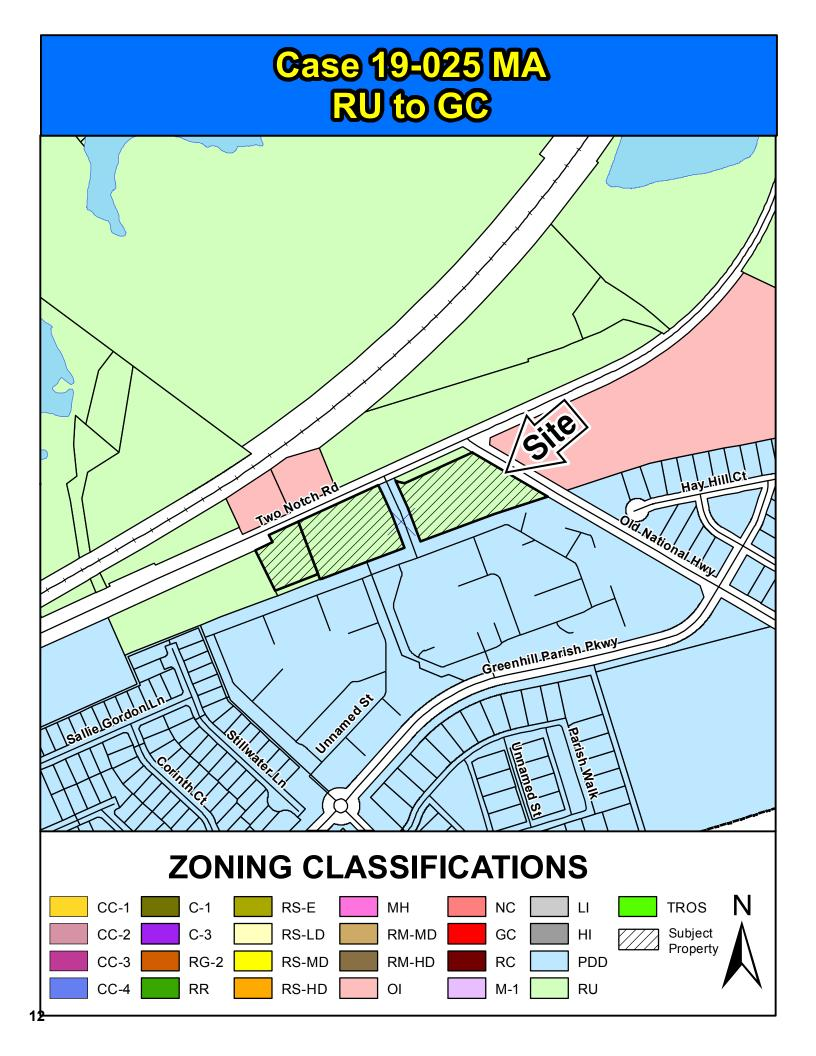
There are no planned or programmed improvements for this section of Two Notch Road or Old National Highway through the SCDOT or the County Penny Sales Tax program.

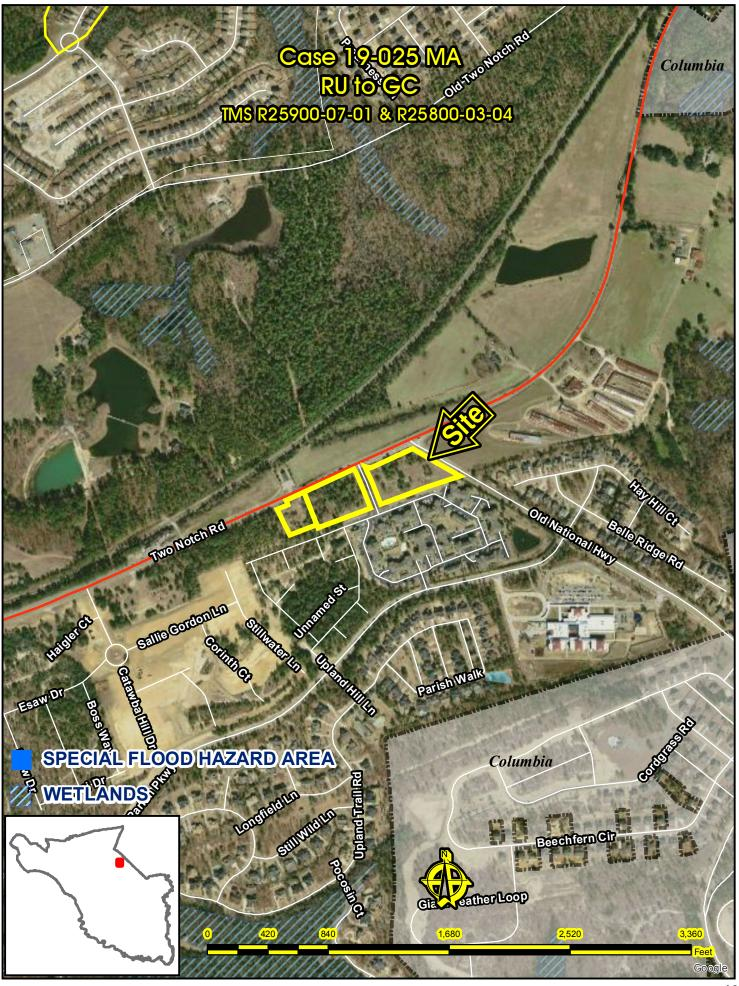
Conclusion

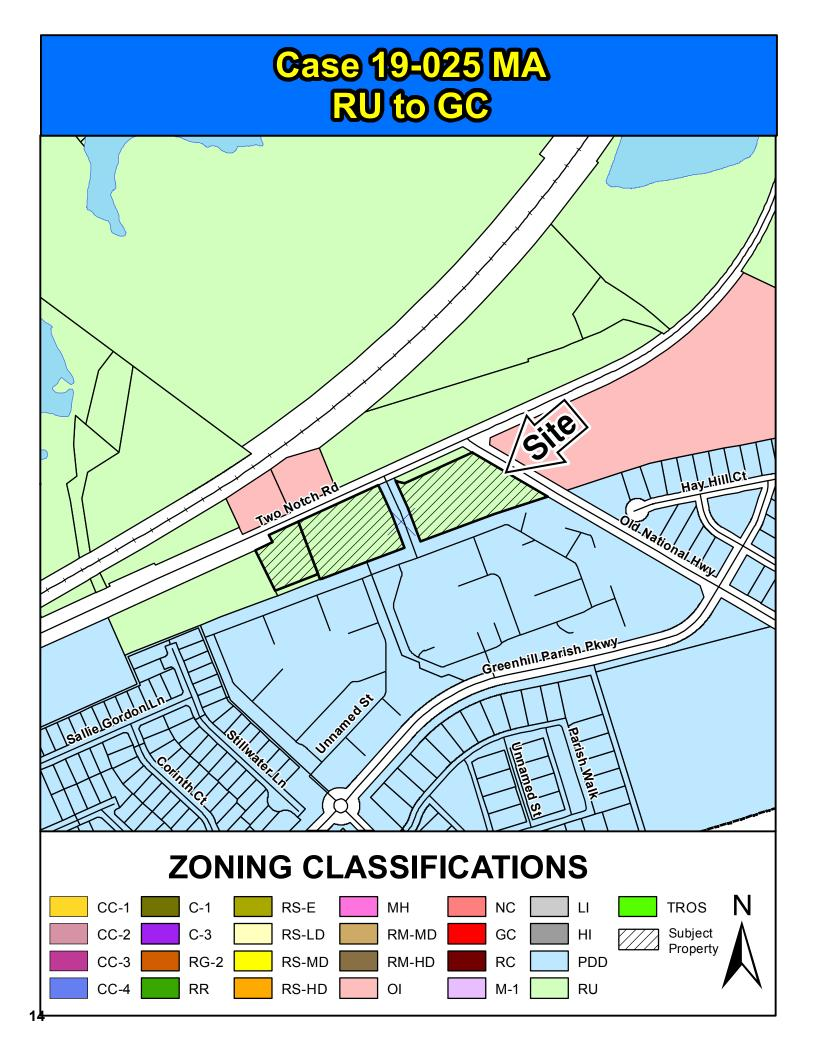
Staff recommends **Disapproval** of this map amendment, as the proposed rezoning would not be consistent with the objectives outlined in the Comprehensive Plan.

The subject parcels are not located at a traffic junction along an arterial road and are not within a contextually-appropriate distance from the intersection of a primary arterial. The Plan also discourages "...strip commercial development or fragmented 'leapfrog' development patterns along corridors." Approval of the rezoning request would be inconsistent with the character of the existing, surrounding uses in the area, as the proposed request to GC could be viewed as an encroachment of incompatible land uses with the existing adjacent residential and office commercial uses nearby due to the intensity and scale of uses allowed under the GC district.

Zoning Public Hearing Date



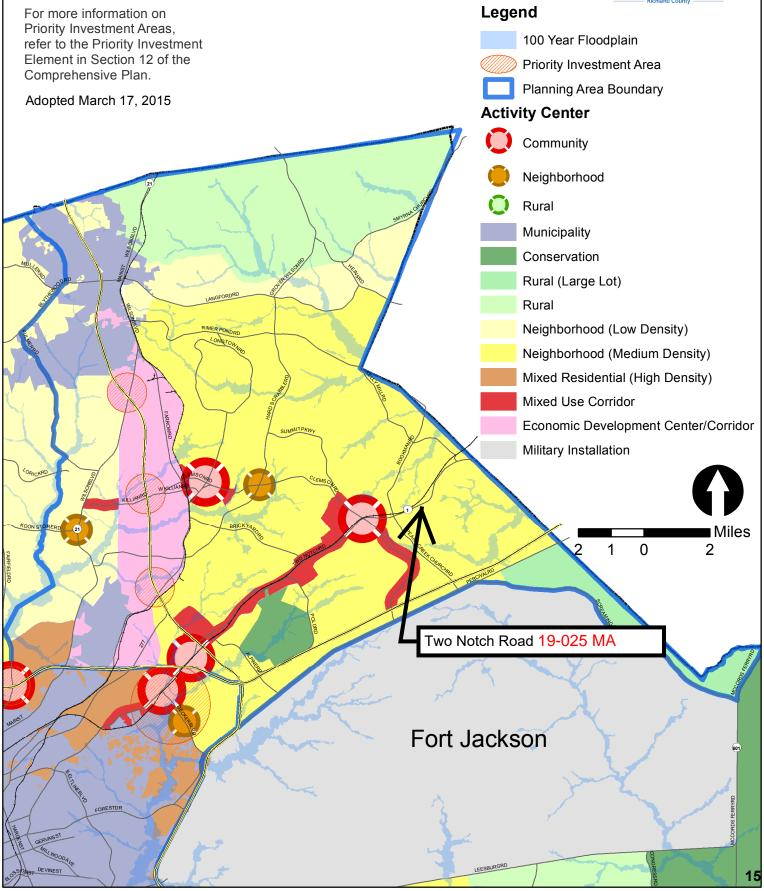




NORTHEAST PLANNING AREA

FUTURE LAND USE & PRIORITY INVESTMENT AREAS







Map Amendment Staff Report

PC MEETING DATE: July 15, 2019
RC PROJECT: 19-026 MA
APPLICANT: Paul Elias

LOCATION: Longwood Road

TAX MAP NUMBER: R16100-02-02, 16 (Portion of) & 21 (Portion of)

ACREAGE: 15 acres
EXISTING ZONING: M-1
PROPOSED ZONING: HI

PC SIGN POSTING: July 3, 2019

Staff Recommendation

Approval

Background

Zoning History

The original zoning as adopted September 7, 1977 was Light Industrial District (M-1).

Zoning District Summary

The M-1 District is intended to accommodate wholesaling, distribution, storage, processing, light manufacturing, and general commercial or agricultural uses. Certain related structures and uses required to serve the needs of such uses are permitted outright or are permitted with special requirements and/or special exceptions.

Direction	Existing Zoning	Use
North:	M-1	Undeveloped
South:	M-1 / M-1	Vacant warehouse / Undeveloped
East:	M-1	Undeveloped
West:	M-1 / RU	Undeveloped / Undeveloped

Discussion

Parcel/Area Characteristics

The site is comprised of numerous parcels in various stages of developed. Majority of the subject parcels are non-developed with a few non-residential structures associated with site construction and previous agricultural and industrial uses. The general area is comprised of developing industrial property (China Jushi), industrial uses including warehousing, transportation, manufacturing, and processing, undeveloped property, Alvin S Glenn Detention Center, and sparse residential on the fringes. The subject site has frontage along Longwood

Road. Longwood Road is an undivided two-lane major collector. The Shop Road extension further north will be a four-lane divided minor arterial. North of the site is the developing China Jushi facilities zoned M-1. East of the site is undeveloped property and zoned M-1. South is undeveloped and limited residential zoned RU and M-1. Further west of the site is Bluff Road park, undeveloped properties, commercial, and sparse residential uses zoned M-1 and HI.

Public Services

The Industrial Park fire station (station number 3) is located on The Boulevard, approximately 2 miles west of the subject parcel. Annie Burnside Elementary School is located about 2.2 miles north of the subject parcel on Patterson Road. Records indicate that the parcel would require septic sewage system or a private water. Sewer and water are also likely available through the City of Columbia.

Being within a service area is not a guarantee that services are available to the parcel.

Plans & Policies

The 2015 Richland County Comprehensive Plan, "PUTTING THE PIECES IN PLACE", designates this area as **Economic Development Center/Corridor**.

Land Use and Design

Concentrated areas of high quality employment facilities, integrated with or adjacent to complementary retail and commercial uses and/or medium-and high-density residential uses. This category encourages development of manufacturing, industrial, flex space, and office uses in locations that will minimally affect surrounding properties. Commercial and residential uses are secondary to employment uses.

Desired Development Pattern

Master planned industrial and business parks should include a mix of uses within single developments, including employment, convenience commercial and dining, and housing. These mixed-use employment "campuses" provide opportunities for employees to conveniently shop and dine during normal business hours. Smaller scale, single-use employment developments located along major roads should be designed to appropriately buffer manufacturing and industrial uses from adjacent properties. Secondary commercial and residential uses should be located along primary road corridors proximate to employment centers.

Traffic Characteristics

The 2018 SCDOT traffic count (Station #239) located west of the subject parcel on Bluff Road identifies 10,300 Average Daily Trips (ADT's). This section of Bluff Road is classified as a two lane undivided minor arterial, maintained by SCDOT with a design capacity of 10,800 ADT's. This segment of Bluff Road is currently operating at Level of Service (LOS) "C".

The 2018 SCDOT traffic count (Station #685) located east and north of the subject parcel on Longwood Road identifies 600 Average Daily Trips (ADT's). This section of Longwood Road is classified as a two lane undivided major collector, maintained by SCDOT with a design capacity of 8,600 ADT's. This segment of Bluff Road is currently operating at Level of Service (LOS) "A".

The ADT's are the total volume of traffic passing a point on a roadway during a 24-hour period. ADT's data is collected by SCDOT.

An Alternative Transportation enhancement project is currently underway for this section of Bluff Road from Windy Road to Carswell Road. This project will be installing bike lanes and

sidewalks along this section of Bluff Road. It is currently in the design/development phase with an undetermined completion date.

The Richland Penny currently is undertaking construction for the Shop Road Extension Phase 1 project. This will create a four-lane divided highway between Pineview Road and Longwood Road.

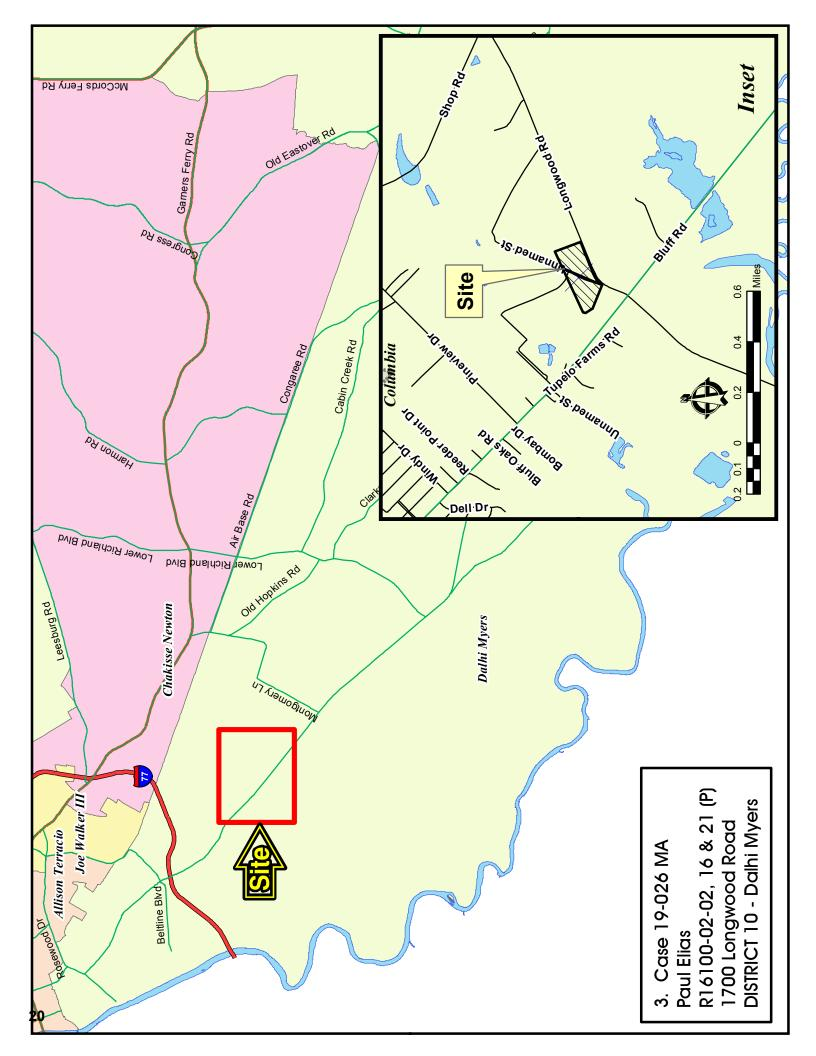
There are no planned or programed improvements for this section of Longwood Road through the County Penny Sales Tax program or through SCDOT.

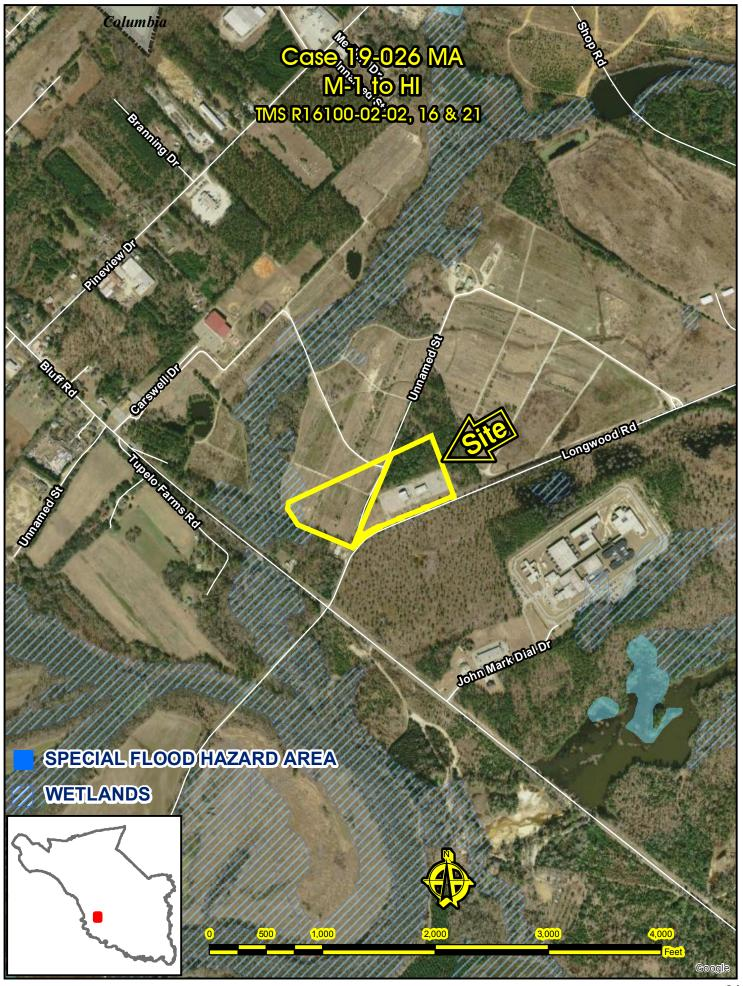
Conclusion

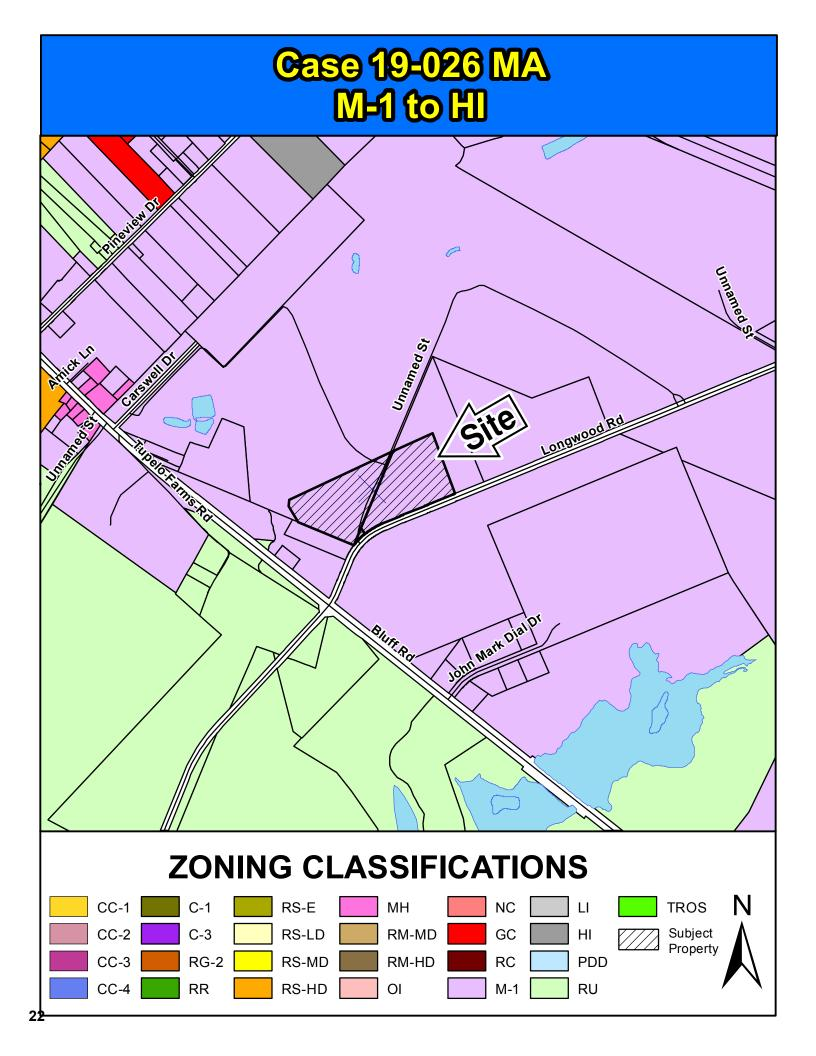
The proposed map amendment is consistent with the objectives of the 2015 Comprehensive Plan, as the plan encourages development of manufacturing, industrial, flex space, and office uses that will minimally affect surrounding properties. The proposed zoning district would be similar in character with the existing zoning districts in the immediate area. Additionally, further policy guidance under the Economic Development Center/Corridor future land use designation notes "industrial and business parks are the preferred land use for these areas" where the subject site is part of the Pineview Industrial Park.

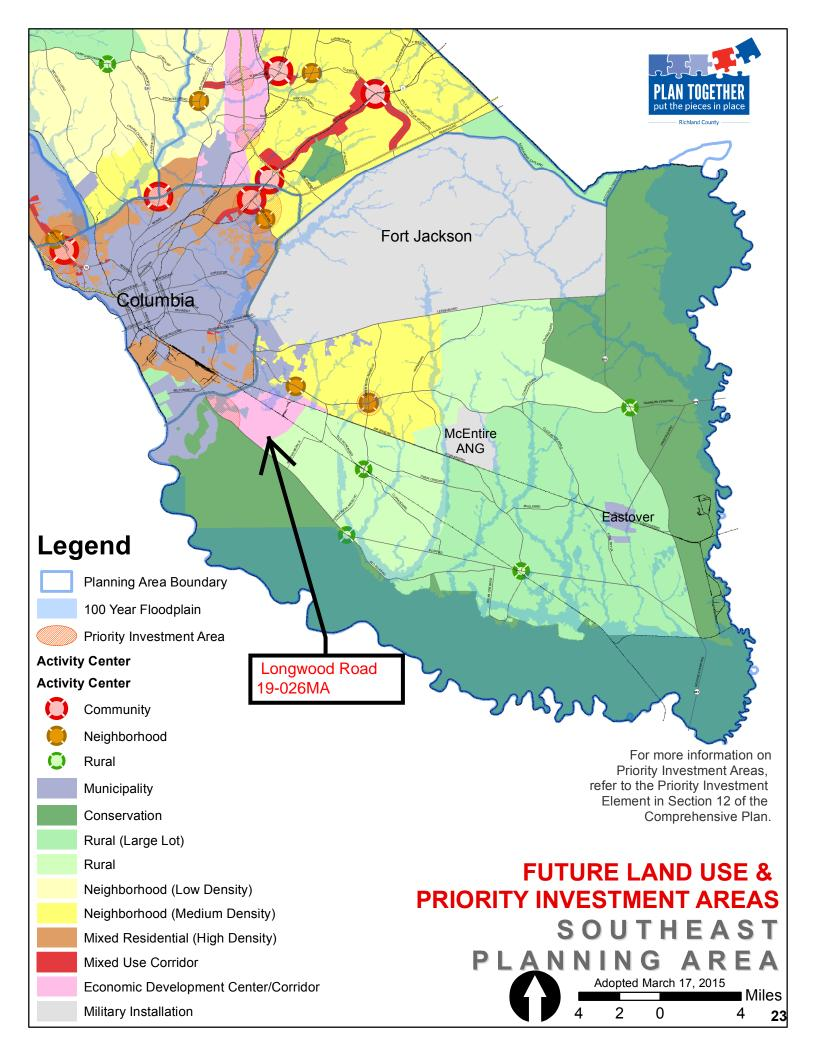
For these reasons, staff recommends **Approval** of this map amendment

Zoning Public Hearing Date











Map Amendment Staff Report

PC MEETING DATE: July 15, 2019 19-028MA RC PROJECT:

APPLICANT: Lanier Bowman

LOCATION: 1526 Elmtree Road

TAX MAP NUMBER: R16414-05-04 ACREAGE: .52 acres **EXISTING ZONING:** RS-LD PROPOSED ZONING: OI

PC SIGN POSTING: July 3, 2019

Staff Recommendation

Disapproval

Eligibility for Map Amendment Request

Section 26-52. Amendments

Minimum area for zoning map amendment application. No request for a change in zoning classification shall be considered that involves an area of less than two (2) acres, except changes that involve one of the following:

(b) (2) b. 3.

3. An addition of OI zoning contiguous to an existing commercial or residential zoning district. (Ord. 038-09HR; 7-21-09)

Background

Zoning History

The original zoning as adopted September 7, 1977 was Residential Single-family Low Density District (RS-LD).

Zoning History for the General Area

A request to rezone a parcel north of the subject site along Leesburg Road from General Commercial (GC) to Residential Single-family Low Density District (RS-LD) under case number 18-045MA was withdrawn.

A parcel north of the subject site with frontage on Leesburg Road and Patterson Road was rezoned from Residential Single-family Low Density District (RS-LD) to Office and Institutional (OI) under case number 05-016MA.

A parcel northwest of the site with frontage on Leesburg Road was rezoned from Residential Single-family Low Density District (RS-LD) to Office and Institutional (OI) under case number 95-016MA.

Two parcels northwest of the site with frontage on Leesburg Road were rezoned Residential Single-family Low Density District (RS-LD) to Office and Institutional (OI) under case number 98-054MA.

A parcel north of the site with frontage on Leesburg Road was rezoned from Residential Single-family Low Density District (RS-LD) to Neighborhood Commercial (NC) District under case number 05-092MA.

Three parcels north of the site with frontage on Leesburg Road were rezoned to General Commercial (GC) District under case numbers 94-022MA, 96-024MA and 00-033MA.

Zoning District Summary

The OI District is intended to accommodate office, institutional, and certain types of residential uses in an area whose characteristics are neither general commercial nor exclusively residential in nature. Certain related structures and uses required to serve the needs of the area are permitted outright or are permitted as special exceptions subject to restrictions and requirements intended to best fulfill the intent of this chapter.

Direction	Existing Zoning	Use
North:	RS-LD	Residence
South:	RS-LD	Residence
East:	RS-LD	Place of Worship
West:	RS-LD	Residence

Discussion

Parcel/Area Characteristics

The subject parcel is a typical residential lot containing a residential structure with about a hundred (100) feet of frontage along Elmtree Road. Elmtree Road is a two-lane local road without sidewalks or streetlights and is characterized by single-family residential uses. The adjacent properties are all zoned RS-LD, with residences to the north, west, and south. A place of worship is located immediately east of the subject parcel.

Public Services

The subject parcel is within the boundaries of Richland School District One. Annie Burnside Elementary School is located approximately 0.37 miles south of the subject parcel along Patterson Road. Records indicate water and sewer service is provided by the City of Columbia. There are fire hydrants located approximately 0.11 miles northwest and southwest of the subject parcel on Patterson Road. The Atlas Road fire station (Station number 8) is located approximately 0.94 miles south of the subject site on Atlas Road.

Being within a service area is not a guarantee that services are available to the parcel.

Plans & Policies

The 2015 Richland County Comprehensive Plan, "PUTTING THE PIECES IN PLACE", designates this area as **Neighborhood Medium Density**.

Land Use and Character

Areas include medium-density residential neighborhoods and supporting neighborhood commercial scale development designed in a traditional neighborhood format. These neighborhoods provide a transition from Neighborhood (Low-Density) to more intense Mixed Residential (High-Density) urban environments. Multi-family development should occur near activity centers and within Priority Investment Areas with access to roadways with adequate capacity and multimodal transportation options. Nonresidential development may be considered for location along main road corridors and within a contextually-appropriate distance from the intersection of a primary arterial.

Desired Development Pattern

The primary use within this area is medium density residential neighborhoods designed to provide a mix of residential uses and densities within neighborhoods. Neighborhoods should be connected and be designed using traditional grid or modified grid designs. Non-residential uses should be designed to be easily accessible to surrounding neighborhoods via multiple transportation modes.

Traffic Characteristics

The 2018 SCDOT traffic count (Station #255) located north of the subject parcel on Leesburg Road identifies 25,100 Average Daily Trips (ADTs). Leesburg Road is classified as a four-lane undivided minor arterial, maintained by SCDOT with a design capacity of 24,800 ADTs. This section of Lower Richland Blvd is currently operating at Level of Service (LOS) "D".

The 2018 SCODT traffic count (Station #367) located southeast of the subject parcel on Hazelwood Road/Fairmont Road identifies 4,300 ADTs. Hazelwood Road/Fairmont Road is classified as a two-lane undivided major collector maintained by SCDOT with a design capacity of 8,600 ADTs. This section of Hazelwood Road/Fairmont Road is currently operating at LOS "B"

The ADT's are the total volume of traffic passing a point on a roadway during a 24-hour period. ADT's data is collected by SCDOT.

There are a variety of improvements planned or programmed for this section of Leesburg Road and others within the general proximity of the subject parcel through SCDOT and the Richland County Penny Sales Tax.

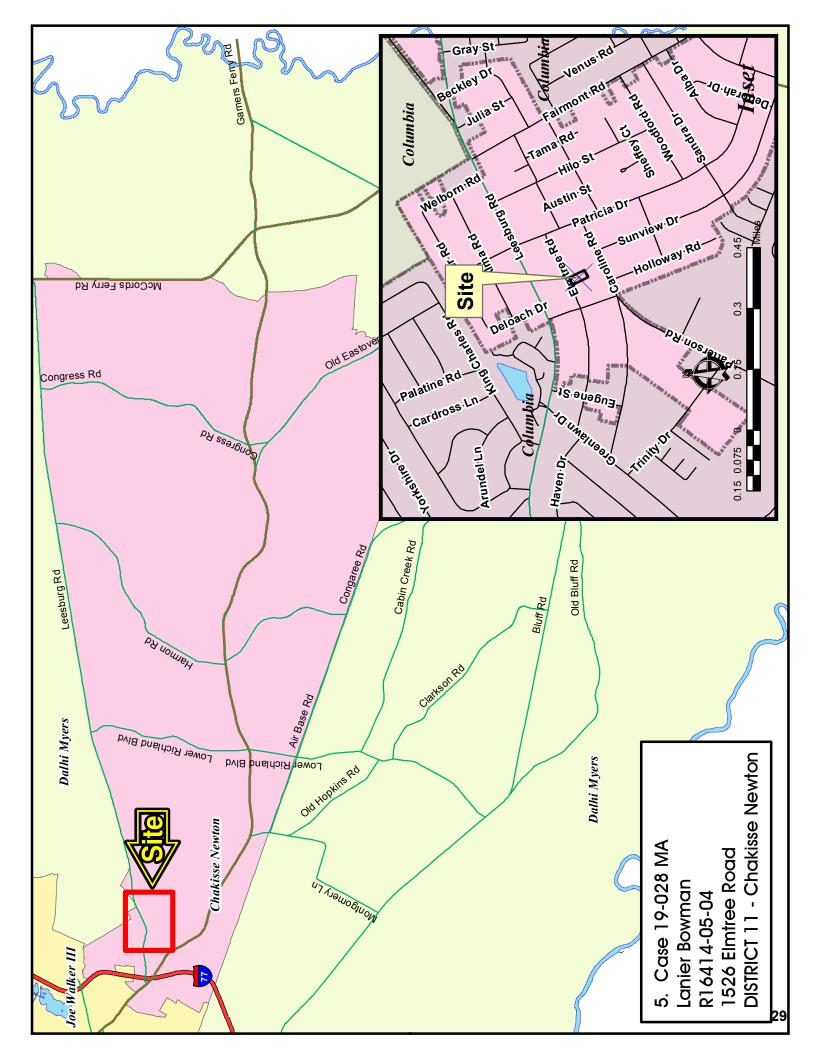
- SCDOT Widening & New Location Widening Project, Leesburg Road from Fairmont to Lower Richland Boulevard
 - Will include sidewalks and bike lanes as part of the Penny Program along Leesburg Road
- SCDOT Operational & Safety Intersection Improvement, Leesburg Road at Patricia Drive
 - Will include sidewalks and bike lanes as part of the Penny Program along Leesburg Road
- SCDOT Rehab & Resurfacing Rehabilitation of Roadway Pavement, Patricia Drive

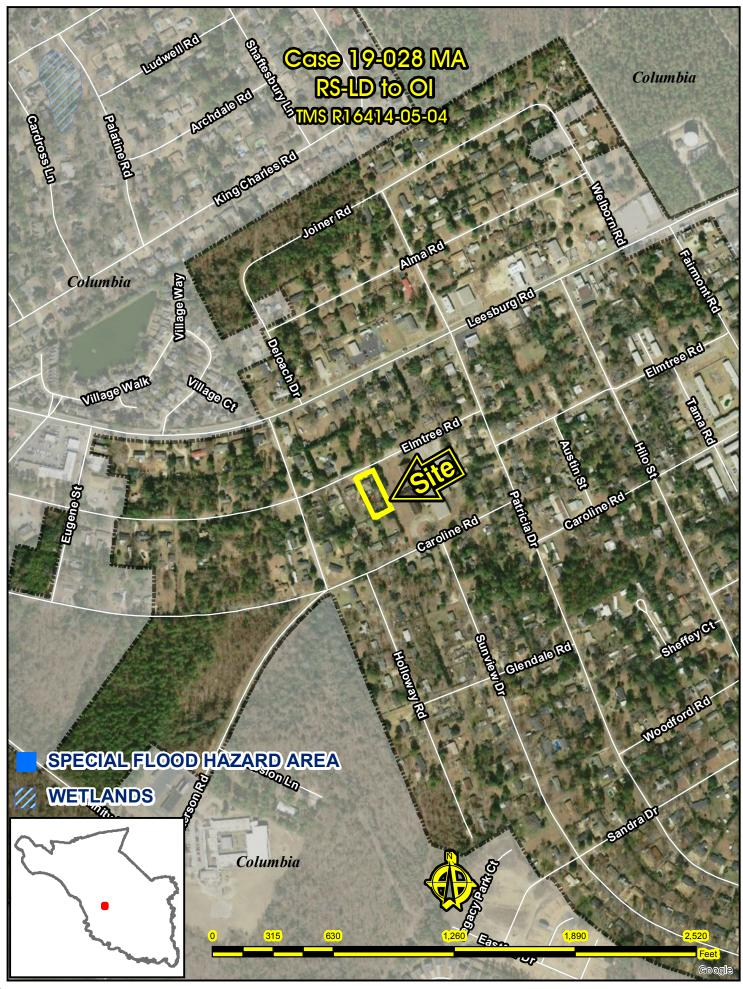
Conclusion

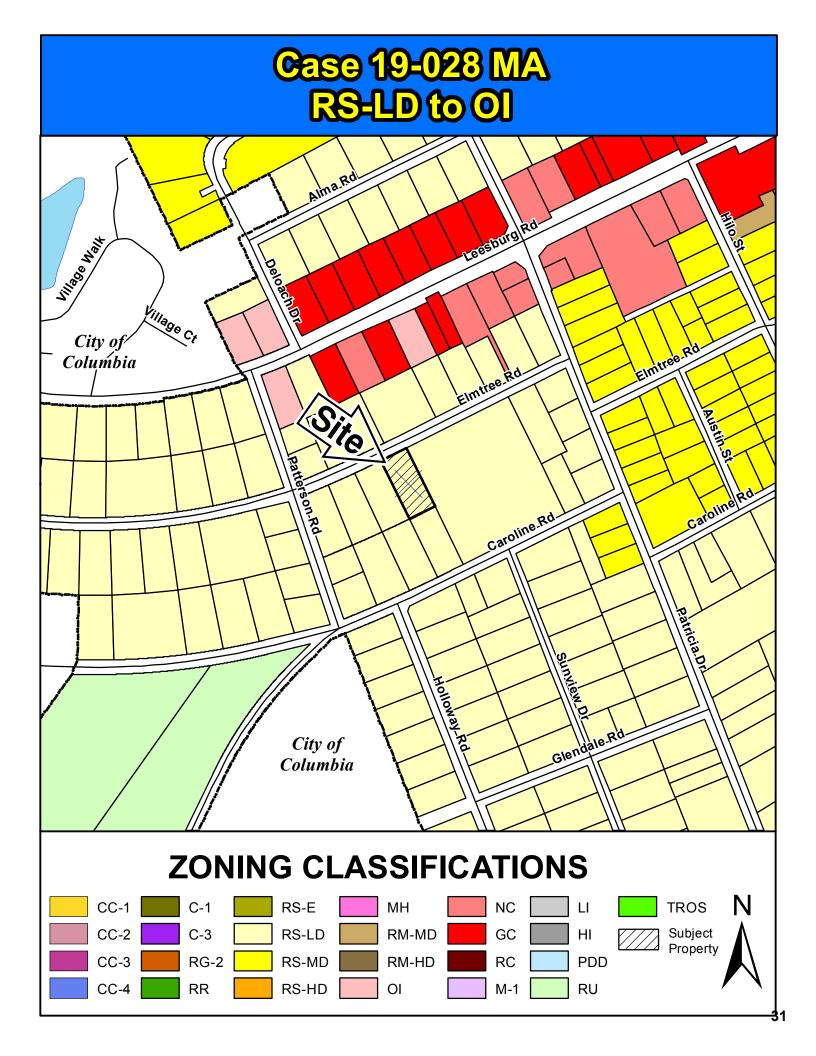
Staff recommends **Disapproval** of this map amendment, as the proposed rezoning would be inconsistent with the objectives outlined in the Comprehensive Plan for the Neighborhood (Medium-Density) future land use designation.

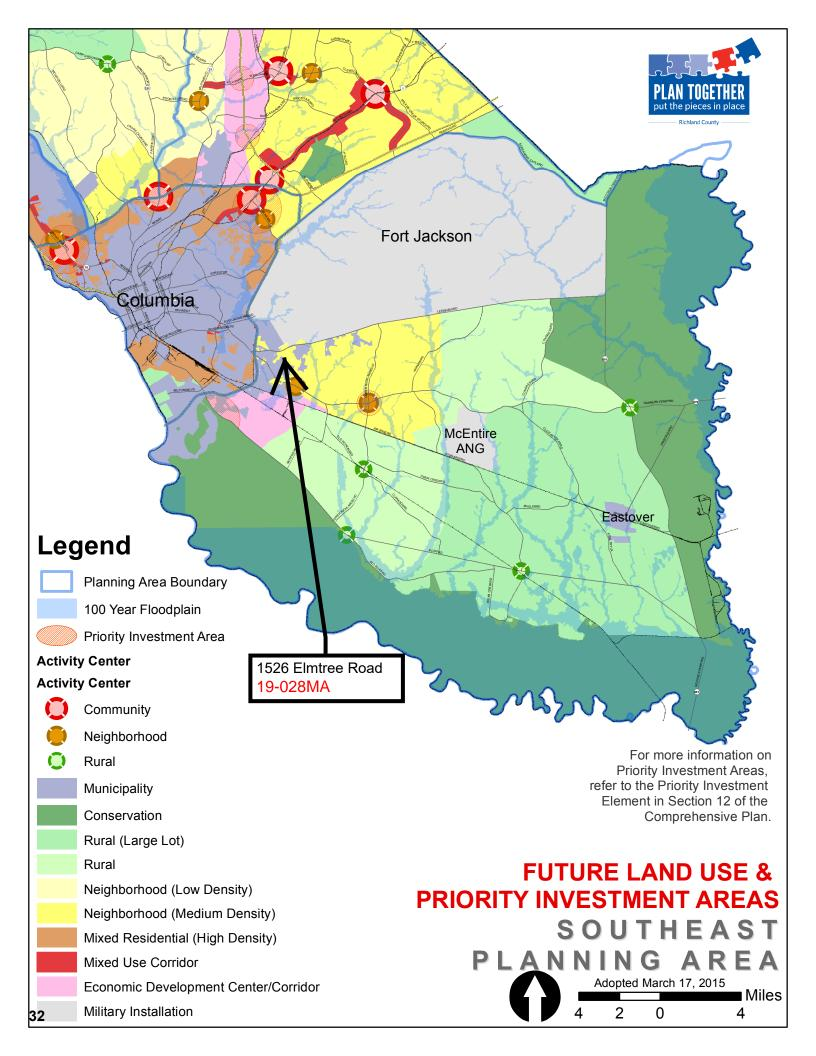
The proposed zoning district would not be consistent with the recommendations of the Comprehensive Plan where, "Nonresidential development may be considered for location along main road corridors and within a contextually-appropriate distance from the intersection of a primary arterial." Additionally, the uses allowed under the OI district would be out of character with the surrounding, residential uses and could be considered encroachment of incompatible land uses.

Zoning Public Hearing Date











Richland County Planning & Development Services Department

Map Amendment Staff Report

PC MEETING DATE: July 15, 2019
RC PROJECT: 19-029MA
APPLICANT: John Sells

LOCATION: 1323 Means Avenue

TAX MAP NUMBER: TMS# R07307-05-07

ACREAGE: .6 acres EXISTING ZONING: OI

PROPOSED ZONING: RS-MD

PC SIGN POSTING: July 3, 2019

Staff Recommendation

Approval

Eligibility for Map Amendment Request

Section 26-52. Amendments

Minimum area for zoning map amendment application. No request for a change in zoning classification shall be considered that involves an area of less than two (2) acres, except changes that involve one of the following:

(b) (2) b. 4.

4. An extension of the same existing zoning district boundary. (Ord. 038-09HR; 7-21-09)

Background

Zoning History

The original zoning for the subject parcel as adopted September 7, 1977 was Office and Institutional (OI) District.

Zoning History for the General Area

There have been no recent map amendments in the general area.

Zoning District Summary

The Residential Single-Family Medium Density District (RS-MD) is intended as a single family, detached residential district of medium densities, and the requirements for this district are designed to maintain a suitable environment for single family living.

Minimum lot area is 8,500 square feet, or as determined by DHEC. The maximum density standard: no more than one principal dwelling unit may be placed on a lot except for permitted accessory dwellings.

Based upon a gross density calculation*, the maximum number of units for this site is approximately: 3 dwelling units.

*In calculating the maximum number of dwelling units, site characteristics, restrictions, land used for installation of infrastructure (which often amounts to 20-30% of the site), or application of open space provisions are not taken into consideration.

Direction	Existing Zoning	Use
North:	RS-MD / OI	Residence / Drinking establishment
South:	RS-MD / GC	Residence / Air Conditioning Sales Store
East:	RS-MD	Residences
West:	OI / GC	Residence / Drinking establishment

Discussion

Parcel/Area Characteristics

The subject parcel is currently undeveloped. It has frontage along Means Avenue and Greenville Circle. Both are local roads without sidewalks and limited streetlights. The general area is characterized by commercial and office uses along Broad River Road, with single-family residential uses as you move off of Broad River. The immediate area is characterized by residences zoned RS-MD with frontage along Greenville Circle and commercial and office uses zoned GC and OI along Broad River Road.

Public Services

The subject parcel is within the boundaries of Richland School District One. Saint Andrews Middle School is located approximately 0.2 miles west of the subject site on Arrowwood Road. The Saint Andrews fire station (station number 6) is located about 1.3 miles north of the subject site on Briargate Circle. There is a fire hydrant immediately adjacent to the subject parcel on Means Avenue. Water and sewer service would be provided through the City of Columbia.

Plans & Policies

The 2015 Richland County Comprehensive Plan, "PUTTING THE PIECES IN PLACE", designates this area as Mixed Residential (High Density).

The subject parcel falls within **Priority Investment Area 4 (Broad River and Bush River)**, which consists of a larger commercial corridor with opportunities for redevelopment. This area is intended as a high activity area with many opportunities to redevelop aging commercial centers and revitalize surrounding neighborhoods. Investments should include partnerships with the City of Columbia for redevelopment of Dutch Square Mall and St. Andrews areas and to provide necessary infrastructure investments to foster redevelopment.

Land Use and Character

Areas include much of the urban and suburban developed areas in the County as well as edge areas adjacent to other jurisdictions. These are densely developed urban and suburban areas, or opportunities for dense suburban development. Mixed residential areas include the full range

of uses supportive of neighborhood, community, and regional commercial and employment needs. Residential single-family, multifamily, office and institutional, general and neighborhood commercial, and recreational uses are appropriate for this area. Some light industrial uses are also found today in these areas, but additional industrial development with significant community impacts is discouraged, unless the area is identified specifically for these uses. Schools, churches, parks, and other institutional uses help support the full service nature of Mixed Residential areas.

Desired Development Pattern

Developments should reinforce the guiding principle of making neighborhoods and communities in Richland County more livable. Mixed Residential areas should provide a mix of housing opportunities within individual developments, preferably organized around a neighborhood center or public space. To the extent possible, commercial and office development should be located in Activity Centers and in Mixed Use Corridors. High density residential uses should be located proximate to or incorporated within Activity Centers, increasing existing and future opportunities for transit service to these locations. Grid and modified grid development patterns are preferred over curvilinear and cul-de-sac designs to support connectivity.

Broad River Road Community and Corridor Neighborhood Master Plan

Transition Mixed-use District

The Transition Mixed-use District is characterized by medium-density, neighborhood-scaled mixed of uses located in 2 to 3 story buildings. The district generally encompasses areas within ½-mile walking radius of the "redevelopment nodes". This district is envisioned to be redeveloped with mid-rise buildings between 2-4 stories in height, with emphasis on creating a diverse stock of housing units such as town homes, garden apartments, and duplexes fitting with the appropriate architectural character, scale, and density of the surrounding neighborhoods. This district is not intended for detached single-family residential development in the future. Neighborhood commercial uses may include coffee shops, bakeries, grocery stores, convenience stores, small urgent care and medical clinics, day-care centers, and pocket parks.

Traffic Characteristics

The 2018 SCDOT traffic count (station #183) located west of the subject parcel along Broad River Road identifies 32,300 Average Daily Trips (ADT). This section of Broad River Road is classified as a five-lane undivided Primary Arterial maintained by SCDOT with a design capacity of 33,600 ADTs. This section of Broad River Road is operating at Level of Service (LOS) "C".

The ADT's are the total volume of traffic passing a point on a roadway during a 24-hour period. ADT's data is collected by SCDOT.

The Richland Penny currently has proposed bike lanes for this section of Broad River Road. It is currently in the design phase.

There are no planned or programmed improvements to this section of Broad River Road through SCDOT.

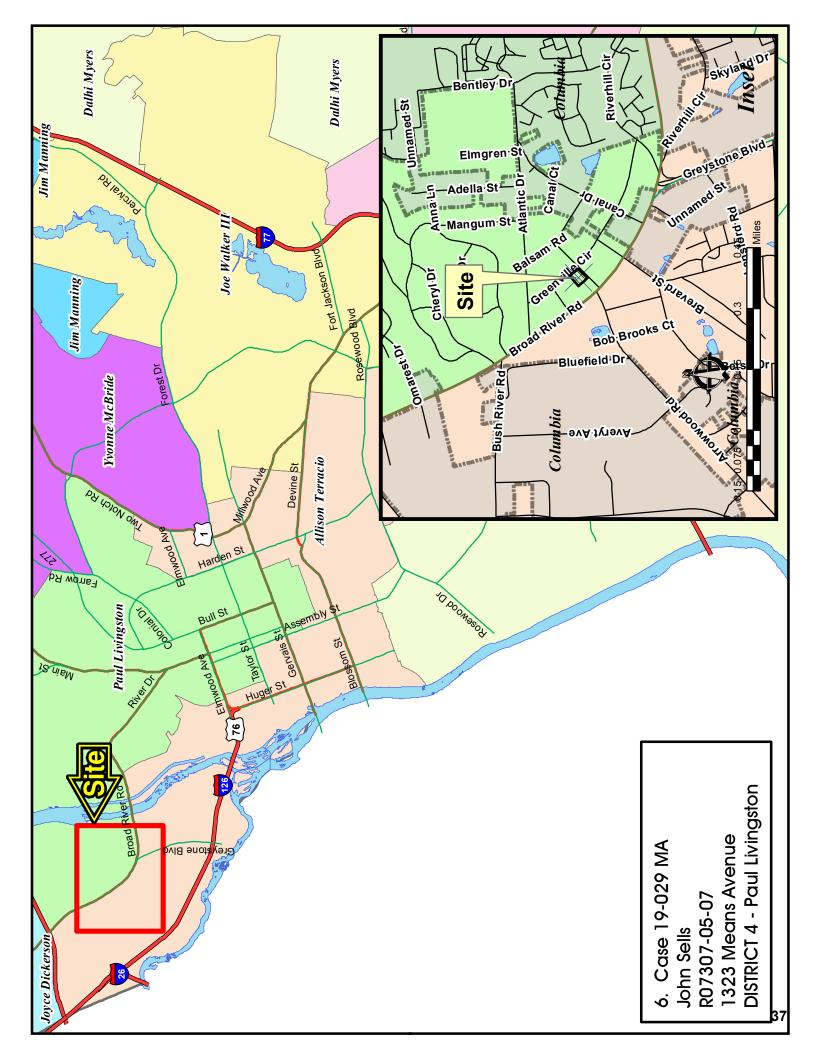
Conclusion

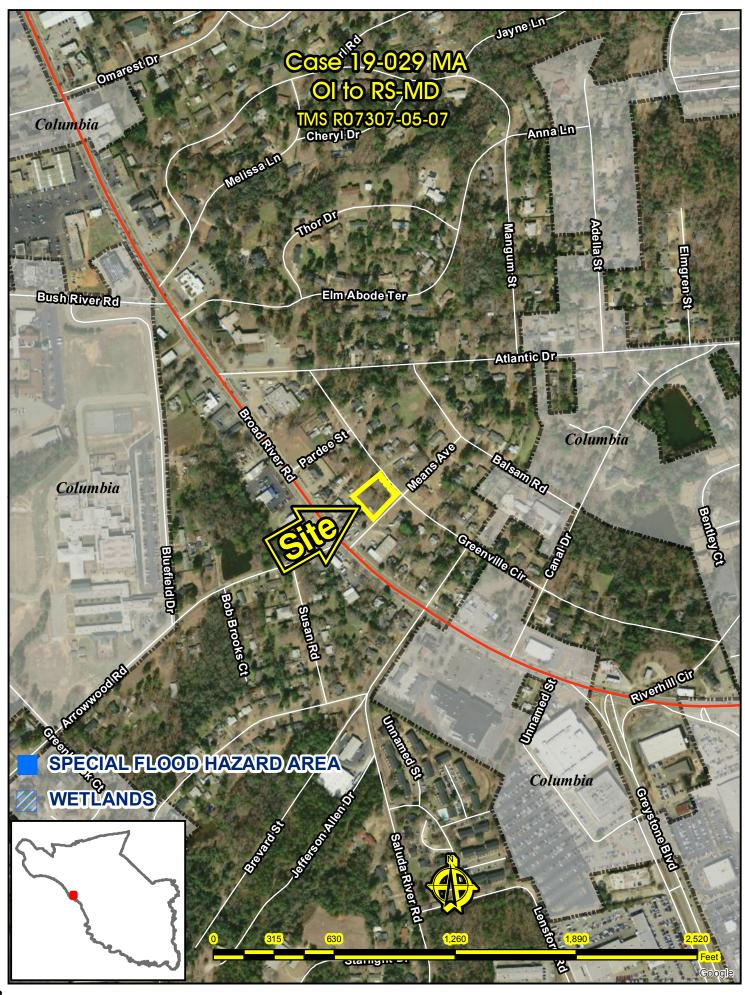
Staff recommends **Approval** of this map amendment, as the proposed rezoning would be consistent with the objectives outlined in the Comprehensive Plan. According to the plan, "residential single-family, multifamily, office and institutional, general and neighborhood commercial, and recreational uses are appropriate..." in the Mixed Residential future land use designation. In addition, the requested zoning district would be compatible with the uses and zoning districts found within the immediate area.

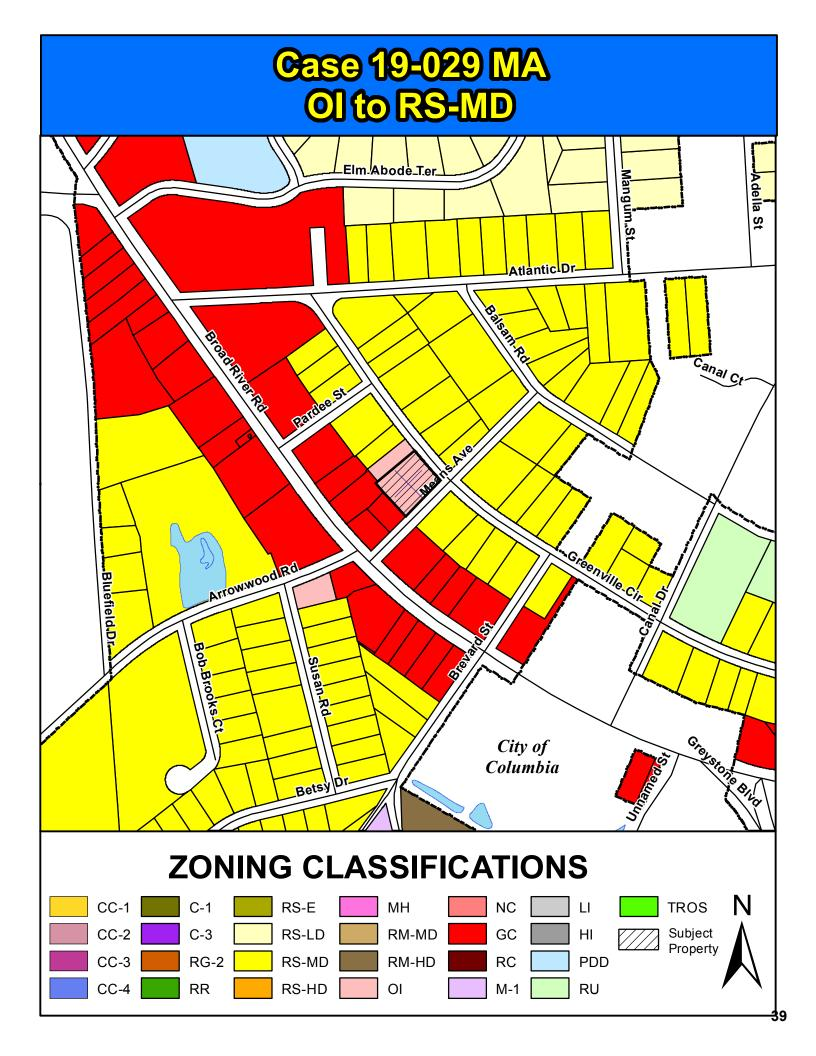
While the Broad River Road Community and Corridor Plan calls for non-detached single-family housing within the Transition Mixed-use District, staff believes the proposed rezoning is in character with the overall objectives and goals for infill development not found along a major corridor.

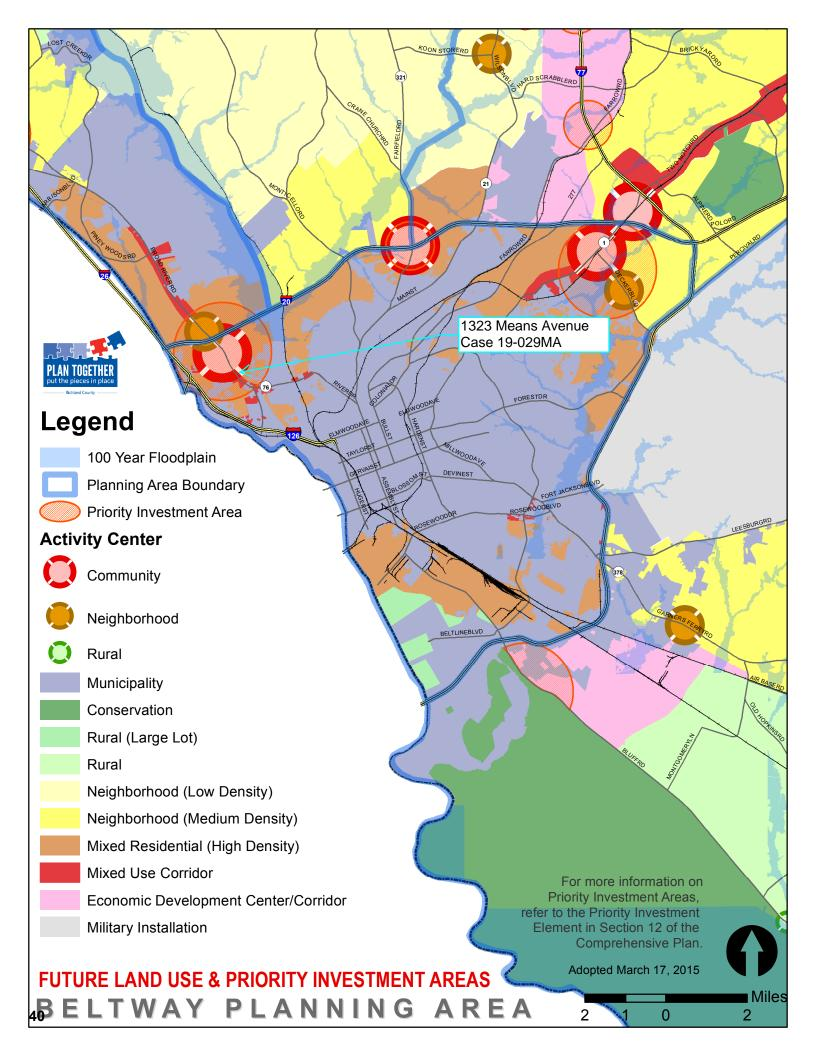
Zoning Public Hearing Date

July 23, 2019.











Richland County Planning & Development Services Department

Map Amendment Staff Report

PC MEETING DATE: July 15, 2019 RC PROJECT: 19-030MA

APPLICANT: Madison Pickrel

LOCATION: 230-258 Sandfarm Trail

TAX MAP NUMBER: R20400-01-05 through 08, 14, & 15

ACREAGE: 65.41 acres

EXISTING ZONING: RU
PROPOSED ZONING: RS-LD

PC SIGN POSTING: July 3, 2019

Staff Recommendation

Approval

Background

Zoning History

The original zoning for the subject parcel as adopted September 7, 1977 was Rural (RU) District.

Zoning History for the General Area

The Residential Single-family Low Density District (RS-LD) parcels north of the subject parcels with frontage on Sandfarm Trail were rezoned from Rural District (RU) to RS-LD under case number 08-016MA.

The PDD parcels east of the site were rezoned to Planned Development District (PDD) under case number 85-60MA.

Zoning District Summary

The Residential Single-Family Low Density District (RS-LD) is intended as a single-family, detached residential district, and the requirements for this district are designed to maintain a suitable environment for single family living. Non-single family development normally required to provide the basic elements of a balanced and attractive residential area is also permitted.

Minimum lot area is 12,000 square feet, or as determined by DHEC. The maximum density standard: no more than one principal dwelling unit may be placed on a lot except for permitted accessory dwellings.

Based upon a gross density calculation*, the maximum number of units for this site is approximately: 237 dwelling units.

*In calculating the maximum number of dwelling units, site characteristics, restrictions, land used for installation of infrastructure (which often amounts to 20-30% of the site), or application of open space provisions are not taken into consideration.

Direction	Existing Zoning	Use		
North:	RS-LD	Developing Residential Subdivision (The Falls)		
South:	PDD	Residential Subdivision (Highlands)		
East:	PDD / RU	Developing Residential Subdivision (The Falls) / Residence		
West:	TROS	Windermere Golf Course		

Discussion

Parcel/Area Characteristics

The subject parcels are primarily non-developed, wooded lots with limited structures. The parcels have frontage along Sandfarm Trail, a private unpaved road. The general area consists of residential subdivisions, two larger tracts in the process of being developed, a golf course, some undeveloped property, and limited commercial development as part of PDDs. The immediate area consists of two parcels adjoining the subject sites along Sandfarm Trail with residences zoned RU. North of the subject parcels is a large tract in the process of development for a residential subdivision (The Falls) zoned RS-LD. South of the subject parcels is a residential subdivision (Highlands) zoned PDD. East of the subject parcels is another part of The Falls developing residential subdivision zoned PDD. West of the subject parcels is part of the Windermere golf course zoned TROS.

Public Services

The subject parcel is within the boundaries of Richland School District Two. Ridge View High School is about 1.05 miles south located along Hard Scrabble Road. The Elders Pond Fire Station (station number 34) is located about 2 miles south of the subject parcels on Hard Scrabble Road. The subject parcels fall within the service area for the City of Columbia for water and sewer.

Being within a service area is not a guarantee that services are available to the parcel.

Plans & Policies

The 2015 Richland County Comprehensive Plan, "PUTTING THE PIECES IN PLACE", designates this area as **Neighborhood Medium Density**.

Land Use and Character

Areas include medium-density residential neighborhoods and supporting neighborhood commercial scale development designed in a traditional neighborhood format. These neighborhoods provide a transition from Neighborhood (Low-Density) to more intense Mixed Residential (High-Density) urban environments. Multi-family development should occur near activity centers and within Priority Investment Areas with access to roadways with adequate capacity and multimodal transportation options. Nonresidential development may be considered for location along main road corridors and within a contextually-appropriate distance from the intersection of a primary arterial.

Desired Development Pattern

The primary use within this area is medium density residential neighborhoods designed to provide a mix of residential uses and densities within neighborhoods. Neighborhoods should be

connected and be designed using traditional grid or modified grid designs. Non-residential uses should be designed to be easily accessible to surrounding neighborhoods via multiple transportation modes.

Traffic Characteristics

The 2018 SCDOT traffic count (station #436) located east of the subject parcel along Hard Scrabble Road identified 6,400 Average Daily Trips (ADT). This section of Hard Scrabble Road is currently classified as a two-lane minor arterial maintained by SCDOT with a design capacity of 10,800 ADTs. This section of Hard Scrabble Road is operating at Level of Service (LOS) "C".

The ADT's are the total volume of traffic passing a point on a roadway during a 24-hour period. ADT's data is collected by SCDOT.

Current and program improvements include the widening of Hard Scrabble Road from two to four travel lanes and adding a center merge/turn lane. The project will extend from Farrow Road to Kelly Mill Road. Sidewalks, bicycle lanes, and intersection improvements are included. This project is being managed by the South Carolina Department of Transportation (SCDOT) in partnership with the Richland Penny.

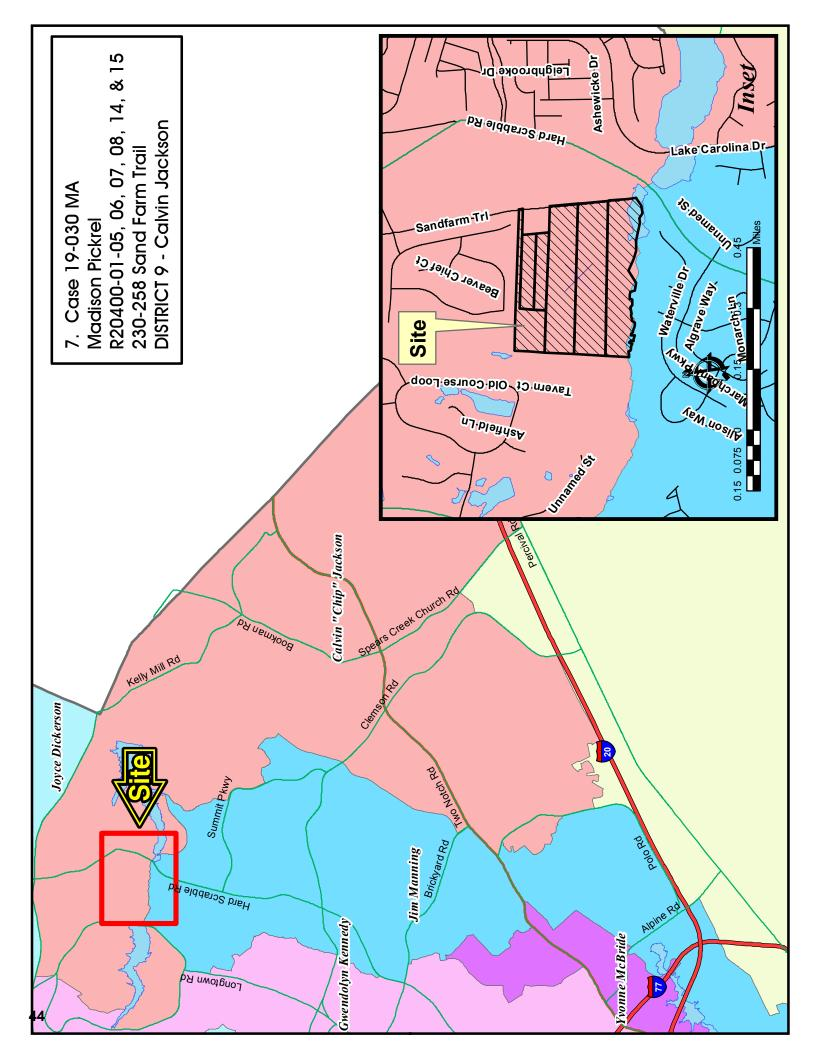
The widening of Hard Scrabble Road will not change the functional classification from Minor Arterial.

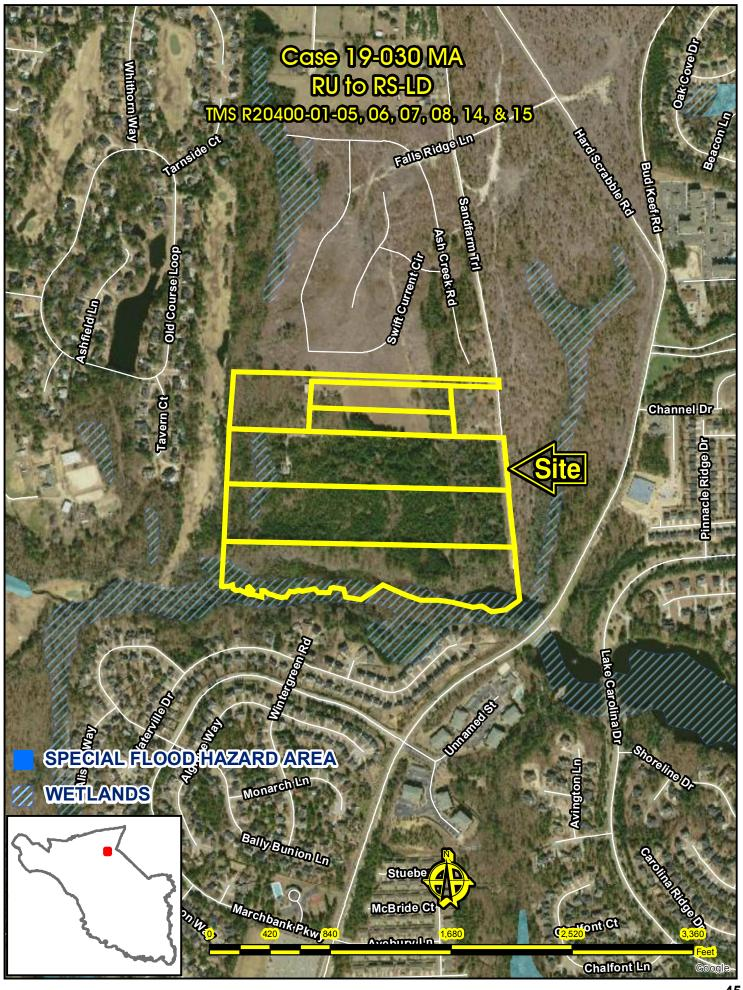
Conclusion

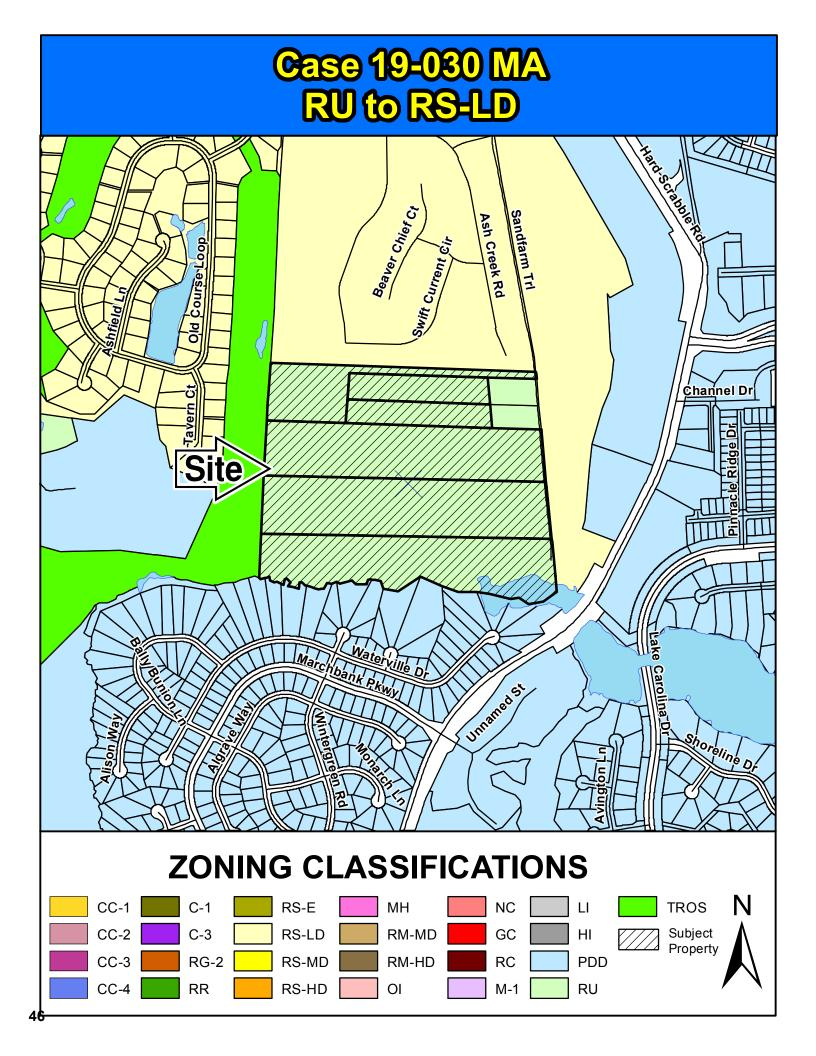
Staff recommends **Approval** of this map amendment. The rezoning to RS-LD is consistent with the recommendations of the Comprehensive Plan. The Neighborhood (Medium Density) future land use designation recommends a desired development pattern where "the primary use within this area is medium density residential neighborhoods designed to provide a mix of residential uses and densities within neighborhoods."

Zoning Public Hearing Date

July 23, 2019



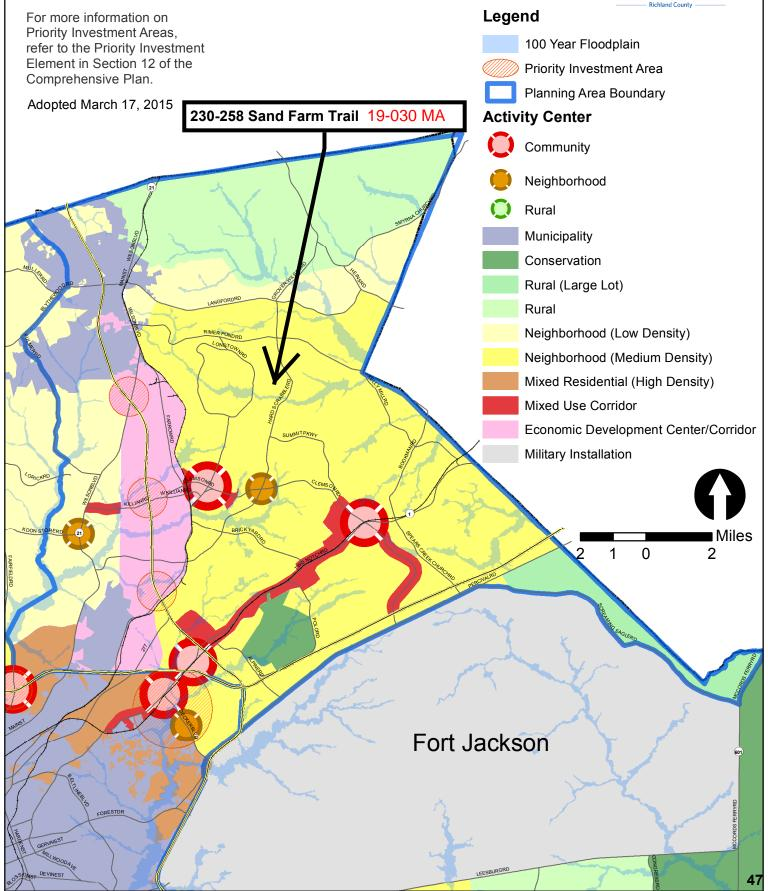




NORTHEAST PLANNING AREA

FUTURE LAND USE & PRIORITY INVESTMENT AREAS







Richland County Planning & Development Services Department

Map Amendment Staff Report

PC MEETING DATE: July 15, 2019 RC PROJECT: 19-031MA

APPLICANT: Mildred B. Taylor

LOCATION: 1216 Killian Loop

TAX MAP NUMBER: R14700-06-05 & R14781-04-15

ACREAGE: 7.21 acres

EXISTING ZONING: M-1
PROPOSED ZONING: RS-MD

PC SIGN POSTING: July 3, 2019

Staff Recommendation

Approval

Background

Zoning History

The original zoning as adopted September 7, 1977 was Light Manufacturing District (M-1).

Zoning History for the General Area

The RU parcels with frontage along Killian Road and Lib Lucas Road are being considered for rezoning to General Commercial (GC) under case number 19-20MA. The Planning Commission recommended approval at their June 2019 meeting.

The GC parcels south of the site were rezoned from Rural District (RU) and Light Industrial (M-1) to General Commercial (GC) under case number 06-09MA (Ord. No. 068-06HR).

The GC parcels south of the site were rezoned from Light Industrial (M-1) to General Commercial (GC) under case number 06-41MA (Ord. No. 096-06HR).

The GC parcels south of the site were rezoned from Light Industrial (M-1) to General Commercial (GC) under case number 07-32MA (Ord. No. 067-07HR).

The GC parcel south of the site was denied rezoning from Light Industrial (M-1) to General Commercial under case number 07-40MA.

Zoning District Summary

The Residential Single-Family Medium Density District (RS-MD) is intended as a single family, detached residential district of medium densities, and the requirements for this district are designed to maintain a suitable environment for single family living.

Minimum lot area is 8,500 square feet, or as determined by DHEC. The maximum density standard: no more than one principal dwelling unit may be placed on a lot except for permitted accessory dwellings.

Based upon a gross density calculation*, the maximum number of units for this site is approximately: 36 dwelling units.

*In calculating the maximum number of dwelling units, site characteristics, restrictions, land used for installation of infrastructure (which often amounts to 20-30% of the site), or application of open space provisions are not taken into consideration.

Direction	Existing Zoning	Use
North:	RU / RU	Residences / Undeveloped
South:	RU	Undeveloped
East:	M-1	Undeveloped
West:	RU / RU	Residences / Undeveloped

_						
I)	is	CI	18	9	ın	n

Parcel/Area Characteristics

The subject site is primarily non-developed, with a residential and accessory structures. The site has frontage along Killian Loop Road. This section of Killian Loop Road is a two lane local road without sidewalks or streetlights. The general area is characterized by residential lots of at least one (1) acre or greater. Several large tracts of undeveloped property exist near the subject site. East and south of the subject site are undeveloped properties zoned M-1 and RU, respectively. West and north of the subject site are properties zoned RU with residences and a larger undeveloped tract.

Public Services

The subject parcel is within the boundaries of Richland School District Two. Longleaf Middle Schools is located approximately 1.75 miles northeast of the subject parcel on Longreen Parkway. Records indicate that the parcel is in the City of Columbia's water and sewer service areas. There is a fire hydrant located 0.5 miles south of the subject site on Killian Road. The Killian fire station (station number 27) is located on Farrow Road, approximately 1.43 miles southeast of the subject parcel.

Being within a service area is not a guarantee that services are available to the parcel.

Plans & Policies

The 2015 Richland County Comprehensive Plan, "PUTTING THE PIECES IN PLACE", designates this area as **Economic Development Center/Corridor**.

Land Use and Design

Concentrated areas of high quality employment facilities, integrated with or adjacent to complementary retail and commercial uses and/or medium- and high-density residential uses. This category encourages development of manufacturing, industrial, flex space, and office uses in locations that will minimally affect surrounding properties. Commercial and residential uses are secondary to employment uses.

Desired Development Pattern

Master planned industrial and business parks should include a mix of uses within single developments, including employment, convenience commercial and dining, and housing. These mixed-use employment "campuses" provide opportunities for employees to conveniently shop and dine during normal business hours. Smaller scale, single-use employment developments located along major roads should be designed to appropriately buffer manufacturing and industrial uses from adjacent properties. Secondary commercial and residential uses should be located along primary road corridors proximate to employment centers.

The subject parcel falls within **Priority Investment Area 7 (I-77 Killian Road Interchange)**, which consists of a commercial and industrial node within the economic development corridor. The PIA is intended as a regional corridor that offers a prime location for future industrial and business park users, as well as for visiting tourists. Investments should ensure that adequate infrastructure is in place to support future economic development efforts.

Traffic Characteristics

The 2018 SCDOT traffic count (Station #443) located east of the subject parcel on Killian Road identifies 12,100 Average Daily Trips (ADT). Killian Road is classified as a two lane undivided minor arterial along majority of this section, maintained by SCDOT with a design capacity of 10,800 ADTs. This portion of Killian Road is currently operating at Level of Service (LOS) "D".

The ADT's are the total volume of traffic passing a point on a roadway during a 24-hour period. ADT's data is collected by SCDOT.

There are no planned or programmed improvements for this section of Killian Road through the SCDOT or the County Penny Sales Tax program.

Conclusion

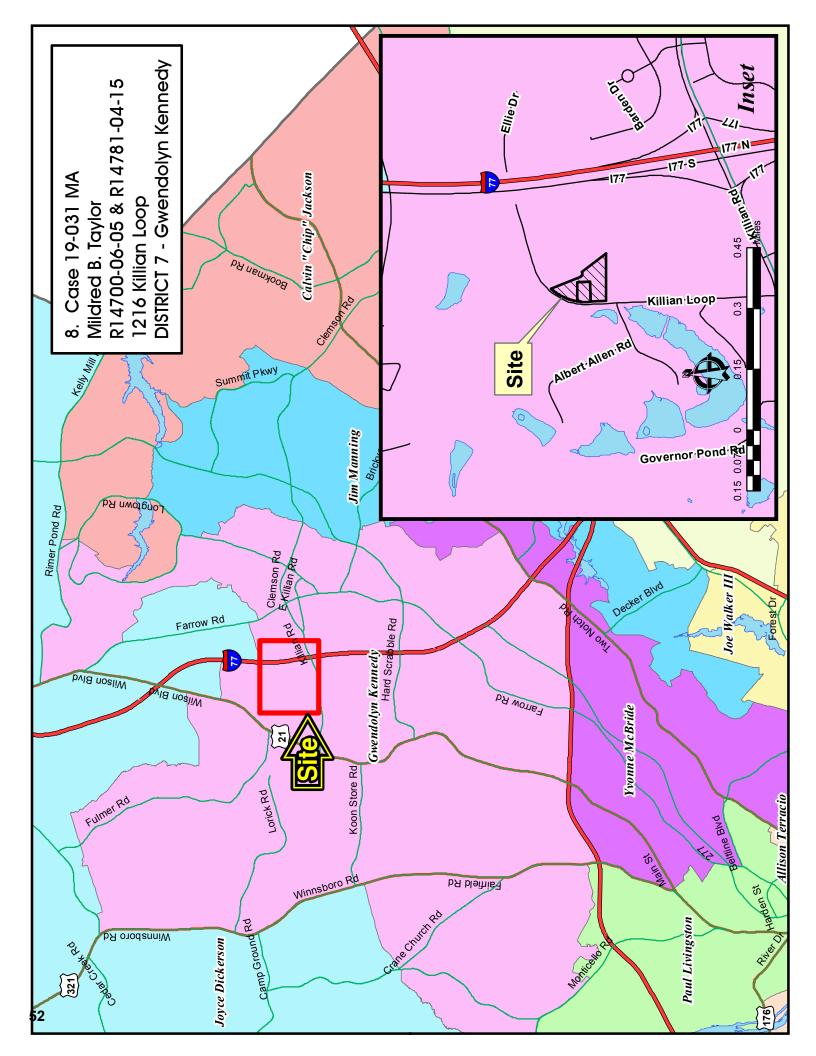
Staff recommends **Approval** of this map amendment, as the proposed rezoning would be consistent with the objectives outlined in the Comprehensive Plan for residential uses within the Economic Development Center/Corridor future land use designation.

The Economic Development Center/Corridor future land use designation recommends a land use character of "concentrated areas of high quality employment facilities, integrated with or adjacent to complementary retail and commercial uses and/or medium- and high density residential uses" where "commercial and residential uses are secondary to employment uses."

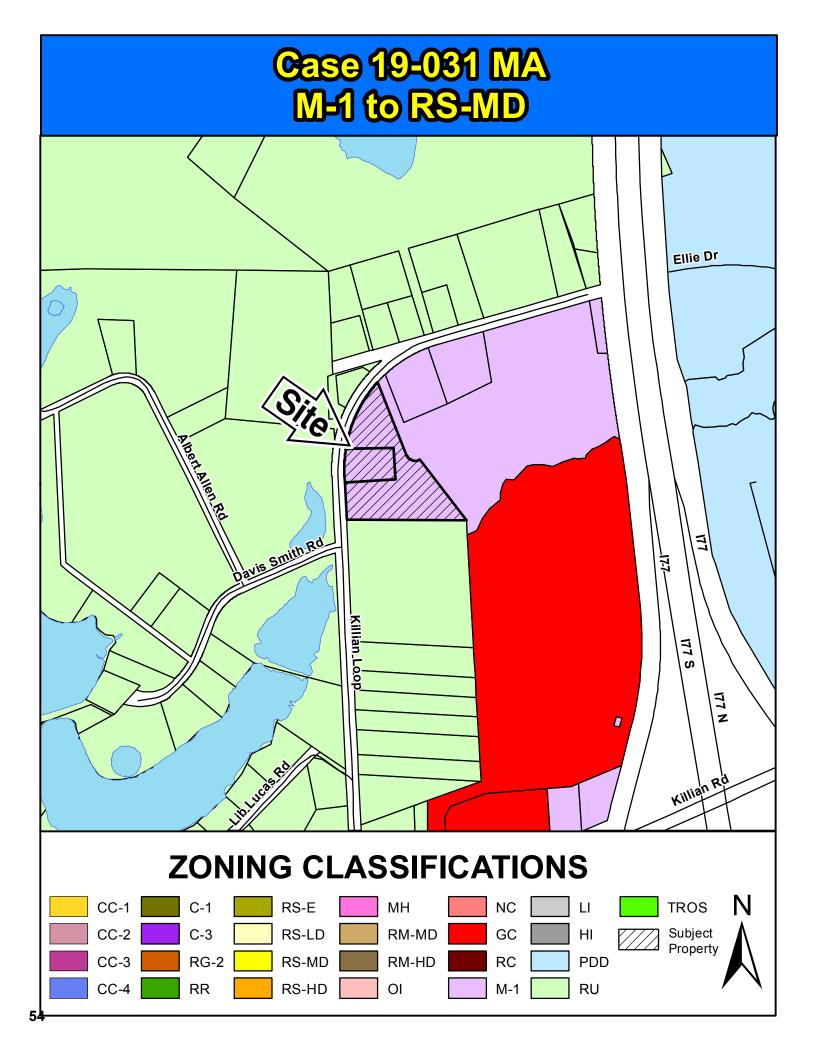
While, the subject site's location within PIA 7, per its listed intent, generally does not support a rezoning to RS-MD or another single-family district without the supporting employment and/or industrial uses, the proposed request to RS-MD would be in character with the nearby residential uses proximate to nearby employment and commercial per the future land use designation.

Zoning Public Hearing Date

July 23, 2019.



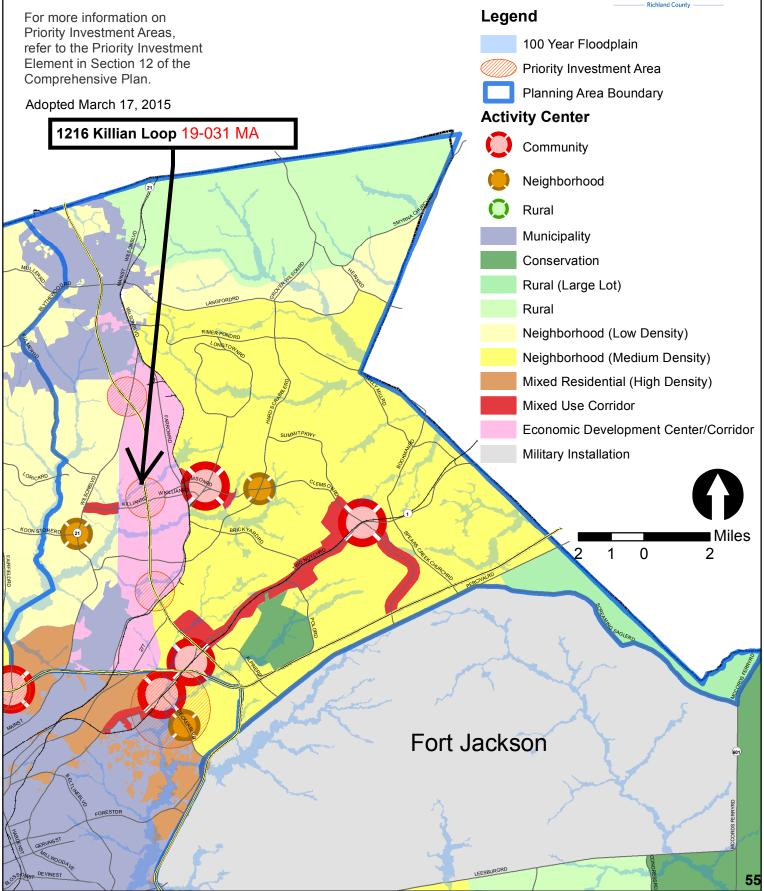




NORTHEAST PLANNING AREA

FUTURE LAND USE & PRIORITY INVESTMENT AREAS





RICHLAND COUNTY COUNCIL ZONING PUBLIC HEARING



Tuesday, June 25, 2019
Agenda
7:00 pm
2020 Hampton Street
2nd Floor, Council Chambers

I.	I. STAFF: Clayton Voignier			
II.	CALL TO	ORDER	Honorable Paul Livingston Chair of Richland County Council	
III.	ADDITION	IS / DELETIONS TO THE AGENDA		
IV.	ADOPTIO	N OF THE AGENDA		
v.	MAP AME	NDMENTS		
	a. MA	P AMENDMENTS [ACTION]		
	1.	Case # 19-002 MA Sukhjinder Singh RU to NC (2.9 acres) 3500 Hard Scrabble Road TMS# R20100-04-08 [First Reading] Planning Commission – Disapproval (6 - 0) PDSD Recommendation – Disapproval Council unanimously approved the rezoning reques	<u>District 7</u> Gwendolyn Kennedy	
	2.	Case # 19-006 MA Charlotte Huggins RU to GC (2.8 acres) 10510 Garners Ferry Road TMS# R30600-02-16 & R30600-02-08 (Portion of) [First Reading] Planning Commission – Approval (6 - 0) PDSD Recommendation – Disapproval Council unanimously disapproved the rezoning requ	<u>District 11</u> Chakisse Newton uest.	

3. Case # 19-011 MA

Ki O. Kwon

RU to OI (4.61 acres)

4026 Hard Scrabble Road

TMS# R20100-02-46

[First Reading]

Planning Commission – Disapproval (7 - 1)

PDSD Recommendation – Disapproval

Council unanimously approved the rezoning request.

District 8

Jim Manning

VI. OPEN PUBLIC HEARING

a. MAP AMENDMENTS [ACTION]

4. Case # 19-014 MA

Margaret Chichester

RU to RC (2.2 acres)

2869 Congaree Road

TMS# R32404-01-01 (Portion of)

Planning Commission – Approval (7 - 0)

PDSD Recommendation – Approval

Council unanimously approved the rezoning request.

5. Case # 19-015 MA

David Parr

RU to RS-MD (14.70 acres)

Golden Rod Court

TMS# R12800-01-23

Planning Commission – Approval (4 - 3)

PDSD Recommendation – Disapproval

Council unanimously approved the rezoning request.

6. Case # 19-017 MA

Kevin E. Wimberly

RS-MD to RM-MD (37.12 acres)

Rabon Road

TMS# R17213-05-37

Planning Commission – Approval (7 - 0)

PDSD Recommendation – Approval

Council unanimously approved the rezoning request.

7. Case # 19-018 MA

Jervonta Walker

OI to GC (.4 acres)

1606 Horseshoe Drive

TMS# R17011-02-16

Planning Commission – Approval (7 - 0)

PDSD Recommendation – Approval

Council unanimously approved the rezoning request.

8. Case # 19-019 MA

Sherri Latosha McCain

RS-MD to OI (1.25 acres)

250 Rabon Road

TMS# R17116-01-06

Planning Commission – Approval (8 - 0)

PDSD Recommendation – Disapproval

Council unanimously deferred the rezoning request.

9. Case # 19-020 MA

James M. McKenzie

RU/RU to GC (3.78 acres)

245 Killian Road

TMS# R14781-01-34 & 54

Planning Commission – Approval (5 - 3)

PDSD Recommendation – Approval

Council unanimously approved the rezoning request.

District 10

Dalhi Myers

District 2

Joyce Dickerson

District 7

Gwendolyn Kennedy

District 7

Gwendolyn Kennedy

District 7

Gwendolyn Kennedy

District 7

Gwendolyn Kennedy

10. Case # 19-021 MA

David B. Grant

M-1 to HI (5.02 acres)

1200 Atlas Way

TMS# R16200-01-08

Planning Commission – Approval (8 - 0)

PDSD Recommendation – Approval

Council unanimously approved the rezoning request.

11. Case # 19-022 MA

Robert F. Fuller

TROS/RU to RS-LD (185.29 acres)

Langford Road

TMS# R23400-05-05 & 06

Planning Commission – Disapproval (6 - 1)

PDSD Recommendation – Approval

Council approved the rezoning request.

12. Case # 19-023 MA

Jeff Ruble

M-1 to HI (318.57 acres)

Bluff Road and Longwood Road

TMS# R16100-02-02,04,07,16 & 20

Planning Commission – Approval (8 - 0)

PDSD Recommendation – Approval

Council unanimously deferred the rezoning request.

VI. OTHER BUSINESS

VII. ADJOURNMENT

District 10 Dalhi Myers

District 2

Joyce Dickerson

District 10
Dalhi Myers