# RICHLAND COUNTY PLANNING COMMISSION



## October 5, 2020 3 pm

## Virtual Meeting

https://www.youtube.com/user/richlandonline/videos

#### RICHLAND COUNTY PLANNING COMMISSION



#### Thursday, October 5, 2020 Agenda 3:00 PM Zoom Meeting

#### https://www.youtube.com/user/richlandonline/videos

Chairman – Stephen Gilchrist Vice Chairman – Heather Cairns

Christopher Yonke • Mettauer Carlisle • Gary Dennis Bryan Grady • Terrence Taylor • Jason Branham • Beverly Frierson

- I. PUBLIC MEETING CALL TO ORDER ......Stephen Gilchrist, Chairman
- II. PUBLIC NOTICE ANNOUNCEMENT ......Stephen Gilchrist, Chairman
- **III. CONSENT AGENDA [ACTION]** 
  - a. PRESENTATION OF MINUTES FOR APPROVAL September 2020
  - b. ROAD NAMES
  - c. MAP AMENDMENTS
    - Case # 20-022 MA
       Bryan DeBruin
       RU to RS-E (308.24 acres)
       Nina Lee Drive, and 9216 and 9260 Wilson Blvd
       TMS# R14600-03-27, 42, and 44
       Staff Recommendation: Approval
       Page 1

<u>District 7</u> Gwendolyn Kennedy

Case # 20-027 MA
 Robert F. Fuller
 RU to RC (3.05 acres)
 302 Connie Wright Road
 TMS# 04200-06-65
 Staff Recommendation: Disapproval
 Page 9

<u>District 1</u> Bill Malinowski

3. Case # 20-028 MA
Jake Nidiffer
RU to HI (19.57 acres)
3771 McCords Ferry Road
TMS# 39100-02-44
Staff Pacammandation: Disapp

<u>District 10</u> Dalhi Myers

Staff Recommendation: Disapproval

Page 17

4. Case # 20-029 MA
Dave R. Brock
M-1/RM-MD to LI
1804 Shop Road
TMS# 13604-01-01
Staff Recommendation: Approval
Page 25

District 10
Dalhi Myers

5. Case # 20-030 MA
David W. Toner
GC to LI (2.25 acres)
8805 Two Notch Road
TMS# 19902-04-12
Staff Recommendation: Disapproval
Page 33

<u>District 7</u> Gwendolyn Kennedy

- **IV. OTHER BUSINESS [ACTION]**
- V. CHAIRMAN'S REPORT
- VI. PLANNING DIRECTOR'S REPORT

  A. Report of Council

  Page 41
- VII. ADJOURNMENT



#### Map Amendment Staff Report

PC MEETING DATE: October 5, 2020 RC PROJECT: 20-022 MA APPLICANT: Bryan DeBruin

LOCATION: Nina Lee Drive, 9216 and 9260 Wilson Blvd

TAX MAP NUMBER: R14600-03-27, 42, and 44

ACREAGE: 308.24
EXISTING ZONING: RU
PROPOSED ZONING: RS-E

PC SIGN POSTING: 21 September 2020

#### **Staff Recommendation**

#### **Approval**

#### **Background**

#### **Zoning History**

The original zoning as adopted September 7, 1977 was Rural District (RU).

The subject site was rezoned under case number 06-038MA to Planned Development District (PDD). The PDD District lapsed and the property reverted to the original zoning of RU.

#### Zoning History for the General Area

The RS-MD west of the site was rezoned from D-1 under case number 03-053MA.

The GC north and east of the site were rezoned from M-1 under case numbers 06-041MA and 07-032MA.

The RC north of the site was rezoned from RU under case number 14-021MA.

The MH south of the site was rezoned from RS-1 under case number 83-044MA.

The RU south of the site was rezoned from RS-1 under case number 94-017MA.

#### **Zoning District Summary**

The RS-E District is intended to be used for single-family detached dwelling units on large "estate" lots. The requirements for this district are designed to provide for a low to medium density rural setting for residential development in areas that separate more urban communities from the truly rural portions of Richland County.

Minimum lot area: 20,000 square feet, or as determined by DHEC, but in no case shall it be less than 20,000 square feet. Maximum density standard: no more than one (1) principal dwelling unit may be placed on a lot, except for permitted accessory dwellings. However, see the special requirement provisions for single-family zero lot line dwellings at Section 26-151(c) of this chapter. (Ord. 028-09HR; 5-19-09).

Based upon a gross density calculation, the maximum number of units for this site is approximately: 671 dwelling units.

Direction	Existing Zoning	Use
North:	RU / M-1	Residence / Undeveloped
South:	RU / RS-LD	Undeveloped / Residences / Residential Subdivisions (Lake Elizabeth Estates and Fairlawn)
East:	RU / RS-MD	Undeveloped / Residential Subdivision (Jasmine Place)
West:	RU / RM-HD	Residences / Place of Worship / Cemetery / Undeveloped

#### Discussion

#### Parcel/Area Characteristics

The subject site is comprised of three parcels. The smallest of the three parcels contains a residence with accessory structures. The medium sized parcel is undeveloped with wetlands and some previous cleared areas. The largest parcel is undeveloped with floodplains and creeks running along and through it. Site appears to have previously been used for forestry activities. The site has access and frontage along Wilson Boulevard. This section of Wilson Boulevard is a two-lane undivided minor arterial without sidewalks and streetlights. The subject site also has access along Prestley Drive off Nina Lee Drive. The site is currently undeveloped. The general area is comprised of rural residences, single family dwellings and undeveloped parcels.

#### **Public Services**

The subject parcel is within the boundaries of Richland School District One. W.J. Keenan High School is located approximately 1.58 miles south of the subject parcel on Pisgah Church Road. Records indicate that the parcel is in the City of Columbia's water service area. Sewer would be through the City of Columbia, private, septic, or other system. There is a fire hydrant located east of the site. The Kilian fire station (station number 27) is located on Farrow Road, approximately 2.77 miles east of the subject site.

Being within a service area is not a guarantee that services are available to the parcel.

#### **Plans & Policies**

The 2015 Richland County Comprehensive Plan, "PUTTING THE PIECES IN PLACE", designates this area as **Neighborhood Activity Center** and **Neighborhood (Low-Density)**.

#### Neighborhood Activity Center

A Neighborhood Activity Center should provide the commercial and institutional uses necessary to support the common day-to- day demands of the surrounding neighborhood for goods and services. The Neighborhood Activity Center should also supply limited local office space

demanded by neighborhood businesses, and may provide medium-density housing for the neighborhood, conveniently located near the center's shopping and employment. A grocery store or drug store will normally be the principal establishment in neighborhood activity centers, but could also include restaurants, coffee shops, dry cleaners, small banking facilities, and other convenience retail.

#### Neighborhood (Low-Density)

#### Land Use and Design

Areas where low-density residential is the primary use. These areas serve as a transition between Rural and Neighborhood (Medium-Density) areas, and are opportunities for low-density traditional neighborhood development and open space developments that preserve open spaces and natural features. Commercial development should be located within nearby Neighborhood Activity Centers, and may be considered for location along main road corridors and within a contextually-appropriate distance from the intersection of a primary arterial. Places of worship and parks are appropriate institutional uses, but should be designed to mitigate impacts on surrounding neighborhoods. Industrial development with significant community impacts (i.e., noise, exhaust, odor, heavy truck traffic) is discouraged in these areas.

#### **Desired Development Pattern**

Lower-density, single-family neighborhood developments are preferred. Open space developments that provide increased densities in trade for the protection of open spaces and recreational areas are also encouraged (see Desired Pattern for Rural areas for more information on open space developments). Residential developments that incorporate more open spaces and protection of natural areas through the use of natural stormwater management techniques, such as swales, are encouraged. Homes in neighborhoods can be supported by small-scale neighborhood commercial establishments located at primary arterial intersections, preferably within Neighborhood Commercial Activity Centers.

#### **Traffic Characteristics**

The 2019 SCDOT traffic count (Station #135) located north of the subject site on Wilson Boulevard identifies 8,500 Average Daily Trips (ADTs). Wilson Boulevard is classified as a two lane undivided minor arterial road, maintained by SCDOT with a design capacity of 10,800 ADTs. This portion of Wilson Boulevard is currently operating at Level of Service (LOS) "C".

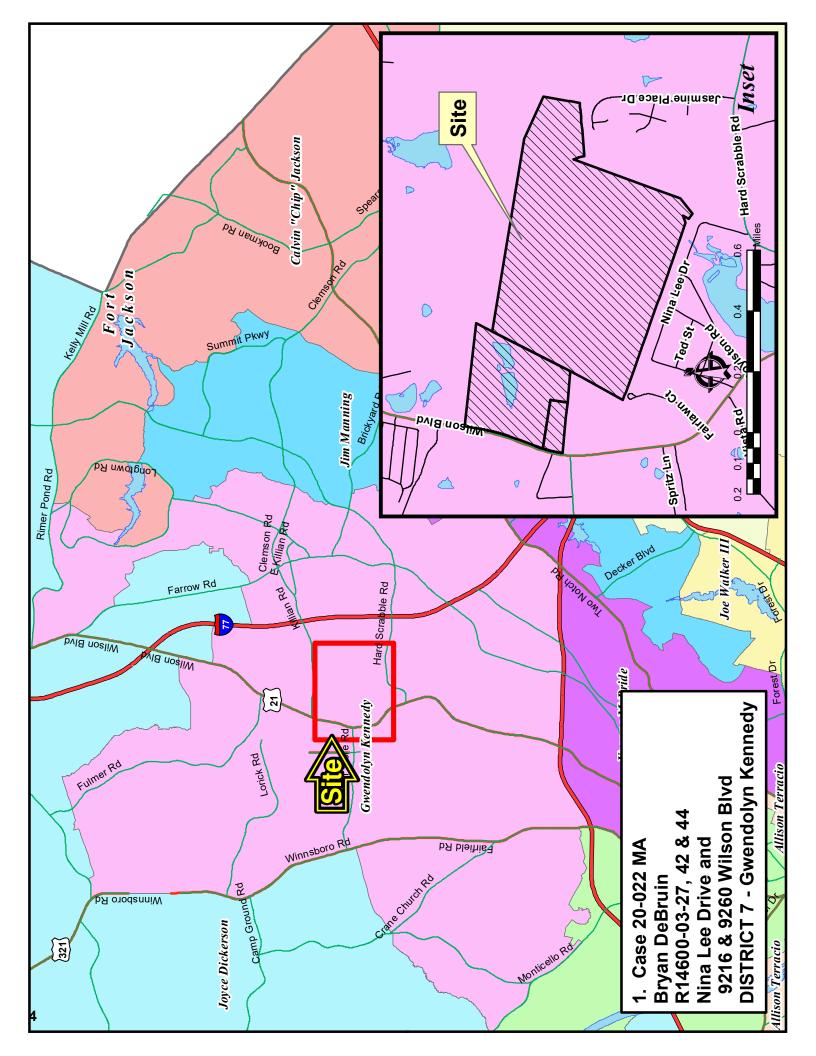
There are no planned or programmed improvements for this section of Wilson Boulevard through the County Penny Sales Tax program or SCDOT. The Penny completed intersection improvements for Wilson Boulevard and Killian Road. The scope included improvements to the intersection angle, adding turn lanes to each approach, and signalizing the intersection.

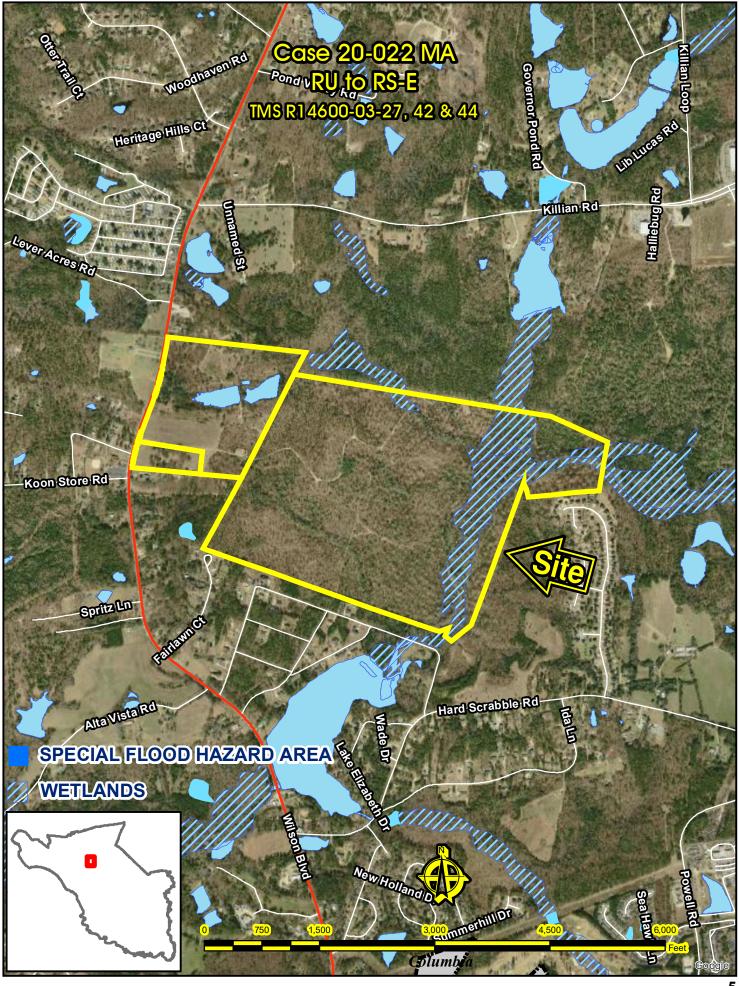
#### Conclusion

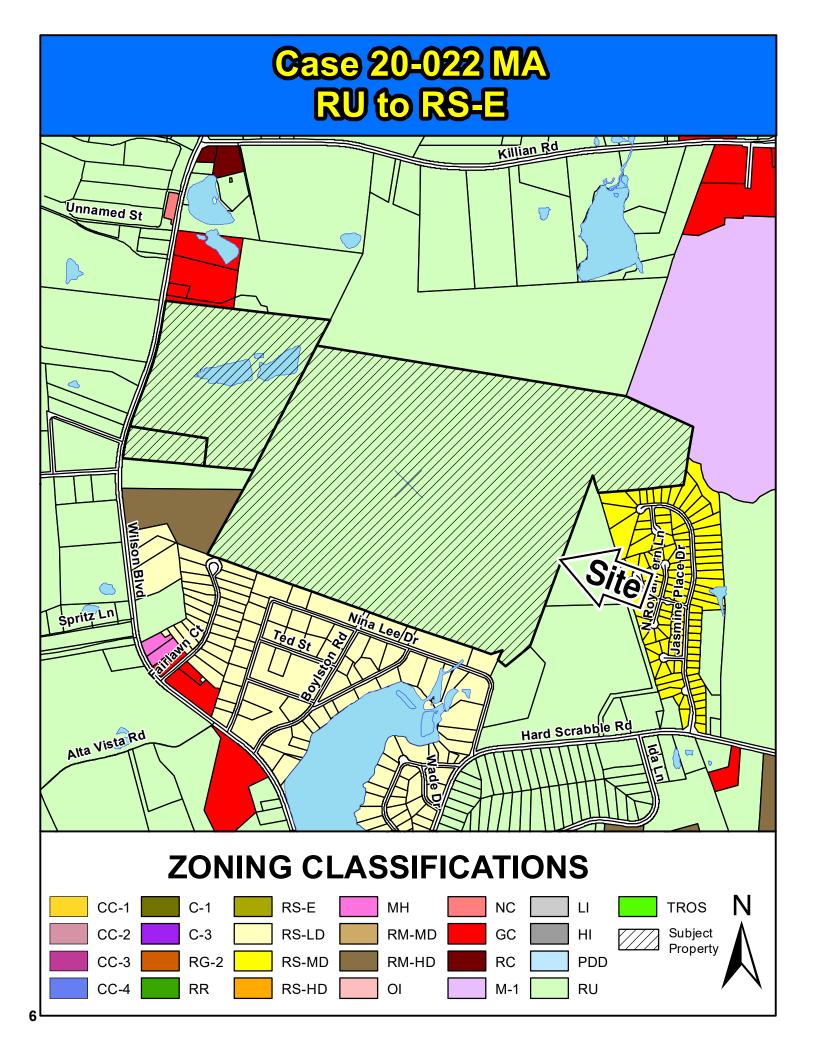
Staff recommends **Approval** of this map amendment as it would be consistent with the objectives outlined in the Comprehensive Plan.

The Plan recommends "low-density residential" as the primary use, where the areas "serves as a transition between Rural and Neighborhood (Medium-Density) areas, and are opportunities for low-density traditional neighborhood development and open space developments that preserve open spaces and natural features." The RS-E district would allow for development consistent with these objectives.

#### **Zoning Public Hearing Date**



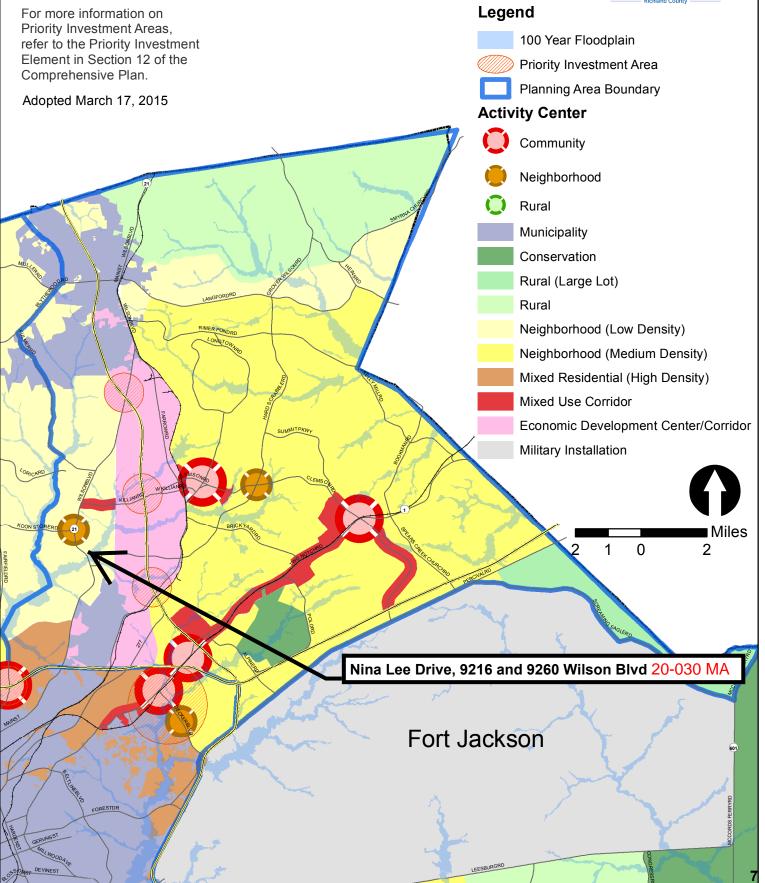




### NORTHEAST PLANNING AREA

#### **FUTURE LAND USE & PRIORITY INVESTMENT AREAS**







#### Map Amendment Staff Report

PC MEETING DATE: October 5, 2020 RC PROJECT: 20-027 MA APPLICANT: Robert F. Fuller

LOCATION: 302 Connie Wright Road

TAX MAP NUMBER: R04200-06-65 ACREAGE: 3.05 acres

EXISTING ZONING: RU PROPOSED ZONING: RC

PC SIGN POSTING: September 21, 2020

#### **Staff Recommendation**

#### Disapproval

#### Background

#### Zoning History

The original zoning as adopted September 7, 1977 was RU District.

#### **Zoning District Summary**

The RC District recognizes the need to provide for areas within Richland County where residents of the more isolated agricultural and rural residential districts and residents located beyond the limits of service of the municipalities can receive certain convenience merchandising and services. It is intended to be a flexible district allowing a mixture of uses in order to accommodate commercial and service activities oriented primarily to serving the needs of persons who live in nearby areas. The RC District is proposed to be within or adjacent to residential neighborhoods where large commercial uses are inappropriate, but where small neighborhood oriented businesses are useful and desired. This district is further designed to be located at or near intersections of arterial and/or major collector roads so as to prevent the spreading of commercial uses down the major corridors or into the surrounding countryside.

Direction	Existing Zonin	g Use
North:	RU	Residence
South:	RU / RU	Residence / Manufactured Home
East:	RU	Residence
West:	RU	Residence

#### Discussion

#### Parcel/Area Characteristics

The site has frontage along Connie Wright Road, a two-lane local road. There are no sidewalks or streetlights along this section of Connie Wright Road. The site has commercial structure on it. The surrounding area is characterized by residential uses and the area is zoned Rural District.

#### **Public Services**

The Ballentine fire station (station number 20) is located on 10727 Broad River Road, approximately 1.77 miles southwest of the subject parcel. The River Springs Elementary School is located .42 miles east of the subject parcel on Connie Wright Road. Records indicate that the parcel is located within the City of Columbia's water service area. Records also indicate that the parcel is located within Richland County's sewer service area.

Being within a service area is not a guarantee that services are available to the parcel.

#### Plans & Policies

The 2015 Richland County Comprehensive Plan, "PUTTING THE PIECES IN PLACE", designates this area as **Neighborhood** (**Medium Density**).

#### **Land Use and Character**

Areas include medium-density residential neighborhoods and supporting neighborhood commercial scale development designed in a traditional neighborhood format. These neighborhoods provide a transition from Neighborhood (Low-Density) to more intense Mixed Residential (High-Density) urban environments. Multi-family development should occur near activity centers and within Priority Investment Areas with access to roadways with adequate capacity and multimodal transportation options. Nonresidential development may be considered for location along main road corridors and within a contextually-appropriate distance from the intersection of a primary arterial.

#### **Desired Development Pattern**

The primary use within this area is medium density residential neighborhoods designed to provide a mix of residential uses and densities within neighborhoods. Neighborhoods should be connected and be designed using traditional grid or modified grid designs. Non-residential uses should be designed to be easily accessible to surrounding neighborhoods via multiple transportation modes.

#### Traffic Characteristics

The 2019 SCDOT traffic count (Station #484) located south of the subject parcel on Koon Road identifies 8,000 Average Daily Trips (ADTs). This section of Koon Road is classified as a two lane undivided collector road, maintained by SCDOT with a design capacity of 8,600 ADTs. This segment of Koon Road is currently operating at Level of Service (LOS) "C".

The ADTs are the total volume of traffic passing a point on a roadway during a 24-hour period. ADTs data is collected by SCDOT.

There are no planned or programmed improvements for this section of Koon Road through the County Penny Sales Tax program or through SCDOT

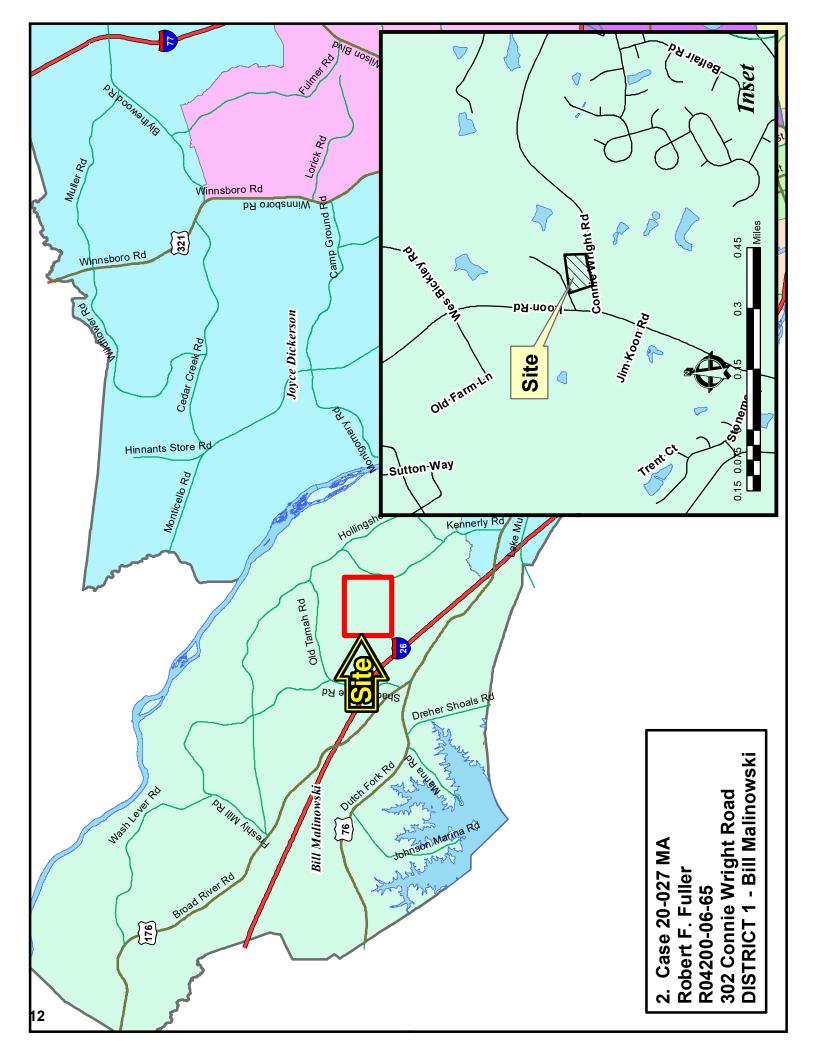
#### Conclusion

The proposed rezoning does not meet the objectives or desired development pattern of the Comprehensive Plan for the Neighborhood (Medium Density) future land use designation. The proposed request permits uses that would be inconsistent with the recommended land uses of the Comprehensive Plan, as well as uses that would not be in character with the existing residential uses and zoning districts in the immediate area. In addition, the subject site is in conflict with the Comprehensive Plan's recommendations to limit nonresidential development to main road corridors and within a contextually-appropriate distance from the intersection of a primary arterial.

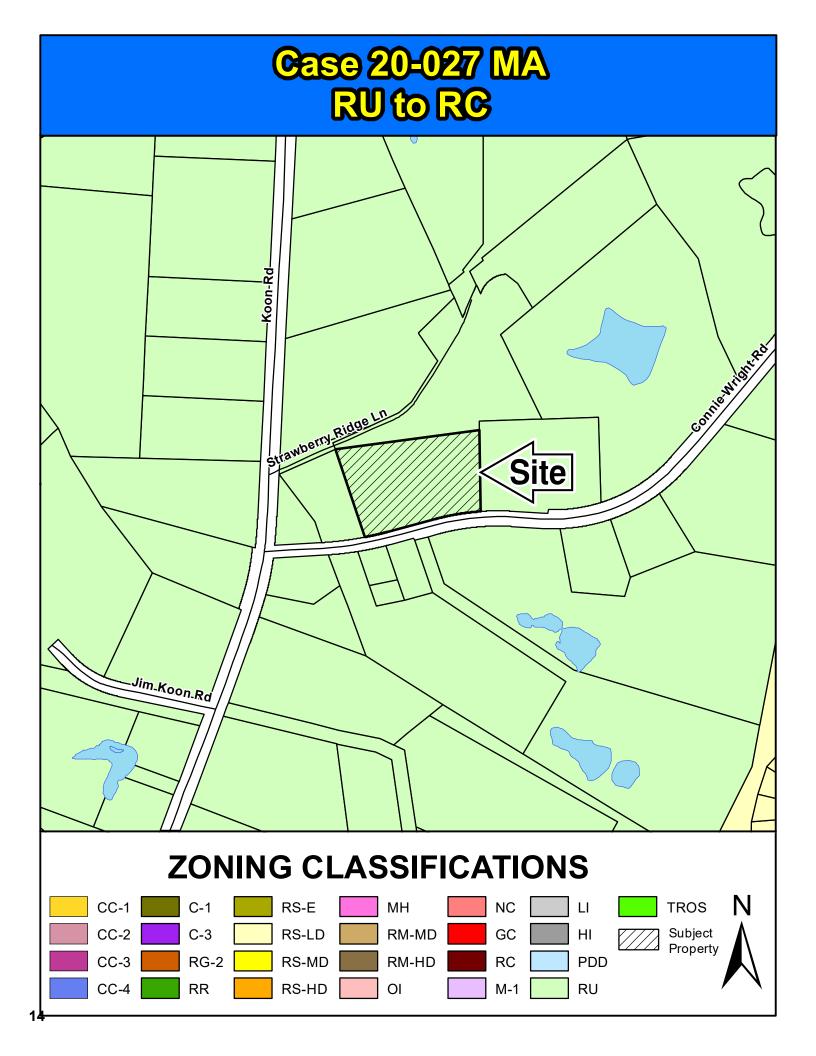
For these reasons, staff recommends **Disapproval** of this map amendment.

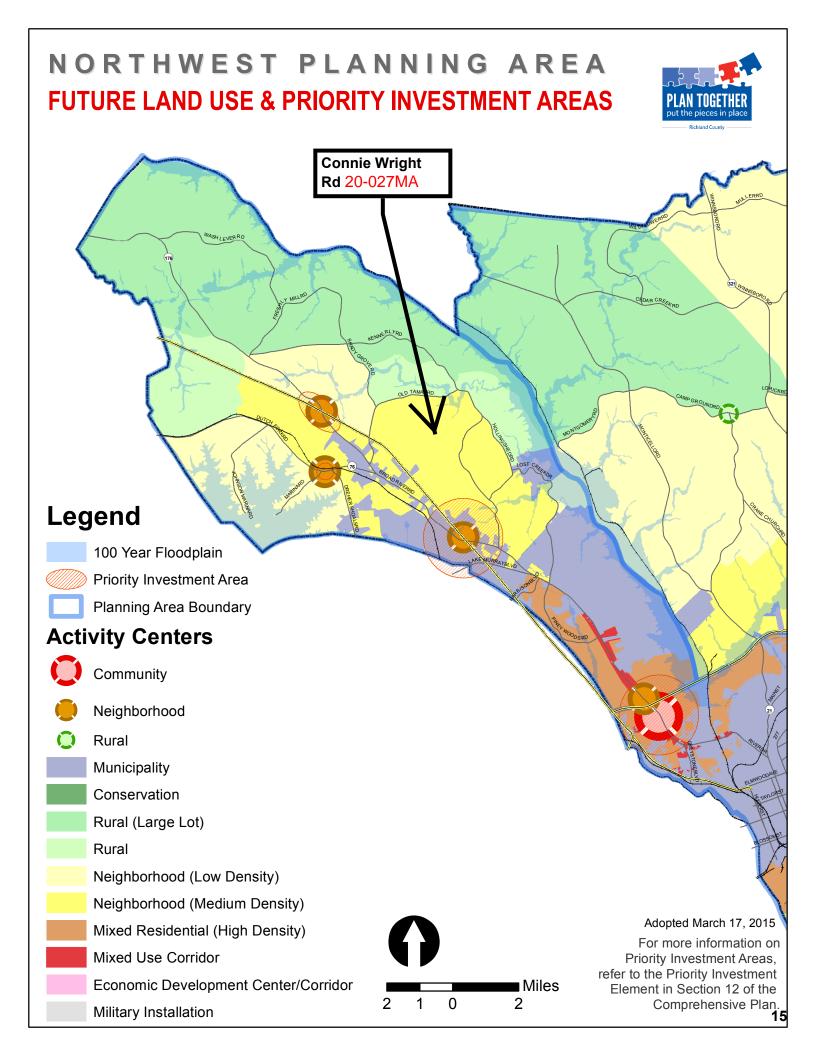
#### **Zoning Public Hearing Date**

October 27, 2020.











#### Map Amendment Staff Report

PC MEETING DATE: October 5, 2020 RC PROJECT: 20-028 MA APPLICANT: Jake Nidiffer

LOCATION: 3771 McCords Ferry Road

TAX MAP NUMBER: R39100-02-44 ACREAGE: 19.57 acres

EXISTING ZONING: RU PROPOSED ZONING: HI

PC SIGN POSTING: September 21, 2020

#### **Staff Recommendation**

#### Disapproval

#### **Background**

#### Zoning History

The original zoning as adopted September 7, 1977 was Rural District (RU).

#### Zoning History for the General Area

There have been no recent map amendment cases within the general area.

#### **Zoning District Summary**

The HI District is intended to accommodate primarily those uses of a manufacturing and industrial nature, and secondly, those uses that are functionally related thereto, such as distribution, storage, and processing. General commercial uses are allowed, but are considered incidental to the predominantly industrial nature of this district.

Direction	Existing Zoning	Use
North:	RU	Residential / Undeveloped
South:	RU	Residential / Undeveloped
East:	RU	Residential / Undeveloped
West:	RU	Residential / Agricultural

#### Discussion

#### Parcel/Area Characteristics

The site has frontage along McCords Ferry Road. The subject property has an abandoned structure on site. There are no sidewalks or streetlights along this section of McCords Ferry Road. The surrounding area is characterized by large, undeveloped parcels, scattered residential uses and a place of worship to the east.

#### **Public Services**

The subject parcel is within the boundaries of Richland School District One. The Eastover fire station (station number 28) is located on Henry Street, approximately 2.15 miles southwest of the subject parcel. Records indicate that water is provided by well and sewer would be provided by septic tank.

Being within a service area is not a guarantee that services are available to the parcels.

#### **Plans & Policies**

The 2015 Richland County Comprehensive Plan, "PUTTING THE PIECES IN PLACE", designates this area as Conservation.

#### Land Use and Character

Environmentally sensitive development that supports agricultural, horticultural, forestry, and related working lands uses, educational and research practices, recreational areas, and natural open spaces. This includes Harbison State Forest, Sesquicentennial State Park, Clemson Extension, and Congaree National Park.

#### **Desired Development Pattern**

Limited development using low-impact designs to support environmental preservation, tourism, recreation, research, education, and active working lands uses. Subdivision of land for commercial and residential development is discouraged within these areas.

#### Lower Richland Neighborhood Master Plan

#### **Cowasee Conservation Corridor**

The Cowasee Conservation Corridor is the area of bottomland forest and lowlands adjacent to the Wateree and Congaree rivers in the eastern and southern portions of the Planning Area. This area is part of the Southeastern Floodplains and Low Terraces ecoregion and corresponds closely with the floodplain. Forested wetlands, oxbow lakes, streams, and creeks crisscross this unique natural resource.

Residential development in the Cowasee Corridor should be limited to very low densities. Any new development should be consistent with the existing low density development pattern that exists in the area today.

#### Traffic Characteristics

The 2019 SCDOT traffic count (Station # 199) located north of the subject parcel on McCords Ferry Road identifies 4,100 Average Daily Trips (ADTs). McCords Ferry Road is classified as a two-lane undivided principal arterial, maintained by SCDOT with a design capacity of 16,800 ADTs. This segment of Garners Ferry Road is currently operating at Level of Service (LOS) "A".

The 2019 SCDOT traffic count (Station # 197) located south of the subject parcel on McCords Ferry Road identifies 3,300 Average Daily Trips (ADTs). McCords Ferry Road is classified as a two-lane undivided principal arterial, maintained by SCDOT with a design capacity of 16,800 ADTs. This segment of Garners Ferry Road is currently operating at Level of Service (LOS) "A".

There are no planned or programmed improvements for this section of Garners Ferry Road through SCDOT or the County Penny Sales Tax program.

#### Conclusion

The primary intent of the HI District is to accommodate uses of a manufacturing and industrial nature, and secondly, uses that are functionally related thereto, such as distribution, storage, and processing.

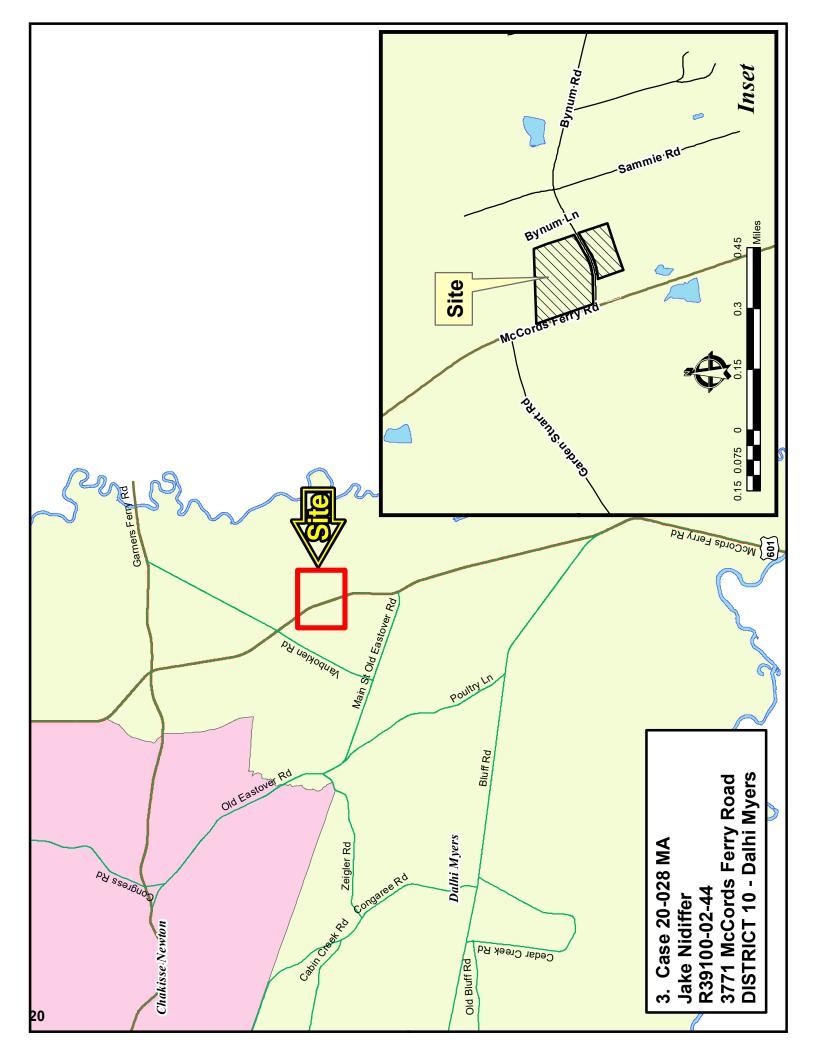
Staff is of the opinion that the proposed rezoning would be inconsistent with the recommendations of the 2015 Comprehensive Plan, as industrial uses are not supported by the desired development pattern. Approval of the requested zoning would be out of character with the existing uses in the area.

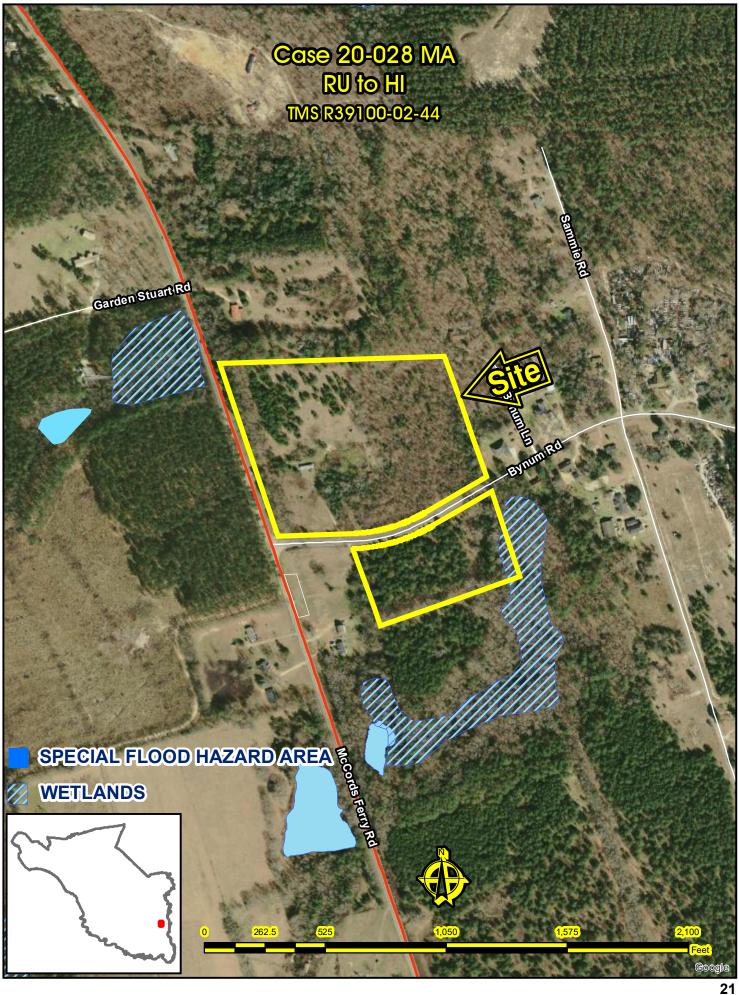
Likewise, the request to rezone from RU to HI is inconsistent with the recommendations of the Lower Richland master plan for the Cowasee Corridor, which looks to protect the natural and environmental character through low-intensity uses.

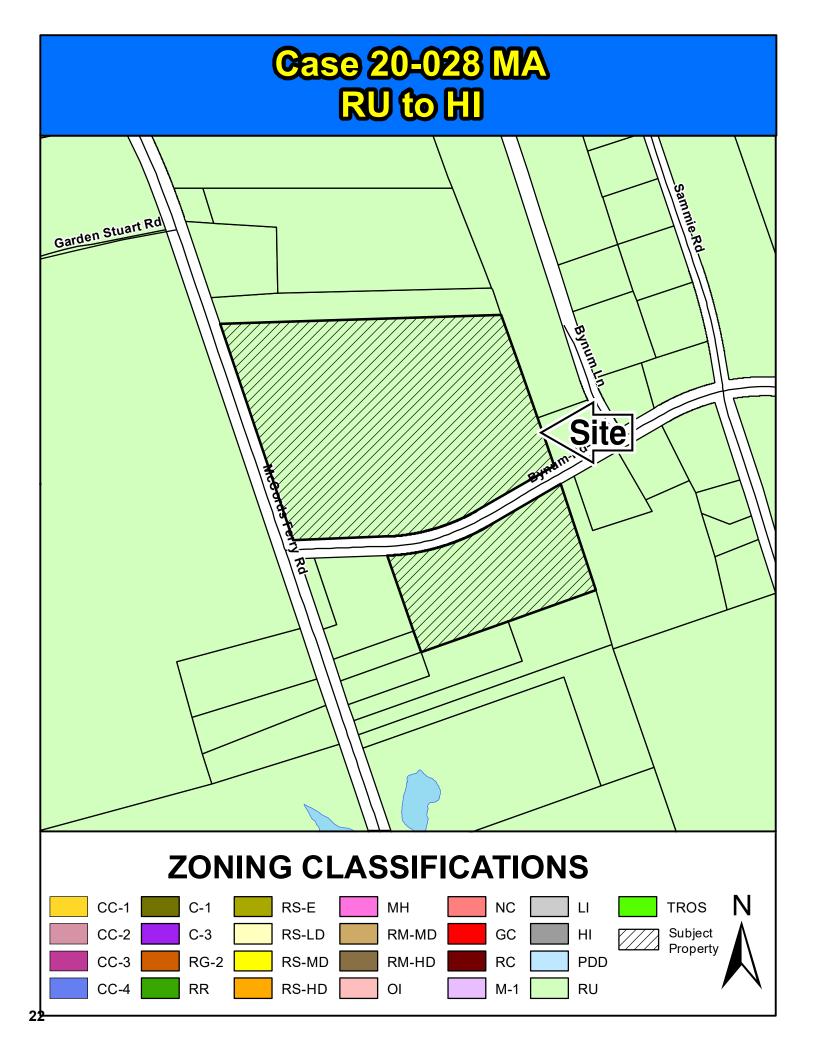
For these reasons, staff recommends **Disapproval** of this map amendment.

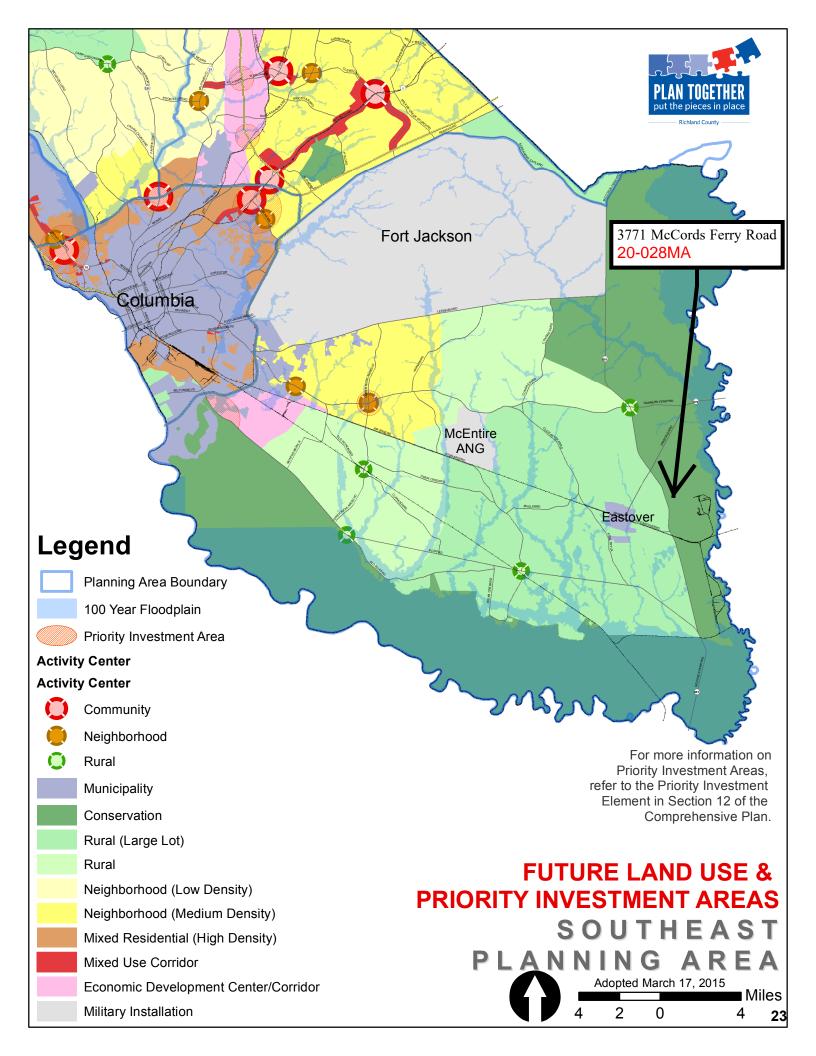
#### **Zoning Public Hearing Date**

October 27, 2020.











#### Map Amendment Staff Report

PC MEETING DATE: October 5, 2020 RC PROJECT: 20-029 MA APPLICANT: Dave R. Brock

LOCATION: 1804 Shop Road

TAX MAP NUMBER: R13604-01-01

ACREAGE: 2 acres

EXISTING ZONING: RM-MD/M-1

PROPOSED ZONING: LI

PC SIGN POSTING: September 21, 2020

#### **Staff Recommendation**

#### **Approval**

#### **Background**

#### **Zoning History**

The original zoning as adopted September 7, 1977 was Light Industrial (M-1) District and Residential Multi-family Medium Density (RG-1) District. With the adoption of the 2005 Land Development Code the RG-1 District was designated Residential Multi-family Medium Density (RM-MD) District.

#### **Zoning District Summary**

The Light Industrial (LI) District is intended to accommodate wholesaling, distribution, storage, processing, light manufacturing, and general commercial uses. Such uses are usually controlled operations, relatively clean, quiet, and free of objectionable or hazardous elements, such as smoke, noise, odor or dust. In addition, such uses usually operate and/or have storage within open or enclosed structures; and generating no nuisances.

Direction	Existing Zoning	Use
North:	RM-MD / M-1	Undeveloped / Warehousing
South:	RM-MD / RM-MD / RM- MD	Undeveloped / Undeveloped
East:	M-1	Warehousing & Processing
West:	M-1 / RM-MD / RM-MD	Retail / Undeveloped / Residence

#### Discussion

#### Parcel/Area Characteristics

The subject parcel has frontage along Shop Road and Sands Street. Shop Road is a two-lane undivided minor arterial maintained by SCDOT without sidewalks or streetlights. Sands Street is a two-lane undivided minor arterial maintained by SCDOT without sidewalks or streetlights. The general area is characterized by residential, commercial, residential and undeveloped uses.

#### **Public Services**

The Industrial Park fire station (station number 3) is located on The Boulevard, approximately 1.45 miles west of the subject parcel. Annie Burnside Elementary School is located 2 miles north of the subject parcel on Patterson Road. Records indicate that the parcel is in the City of Columbia's water and sewer service area.

Being within a service area is not a guarantee that services are available to the parcel.

#### Plans & Policies

The 2015 Richland County Comprehensive Plan, "PUTTING THE PIECES IN PLACE", designates this area as Mixed Residential.

#### Land Use and Design

Areas include much of the urban and suburban developed areas in the County as well as edge areas adjacent to other jurisdictions in the County. These are densely developed urban and suburban areas, or opportunities for dense suburban development. Mixed residential areas include the full range of uses supportive of neighborhood, community, and regional commercial and employment needs. Residential single-family, multi-family, office and institutional, general and neighborhood commercial, and recreational uses are appropriate for this area. Some light industrial uses are also found today in these areas, but additional industrial development with significant community impacts (i.e., noise, exhaust, odor, heavy truck traffic) is discouraged, unless the area is identified specifically for these uses. Schools, churches, parks, and other institutional uses help support the full service nature of Mixed Residential areas.

#### **Desired Development Pattern**

Developments should reinforce the guiding principle of making neighborhoods and communities in Richland County more livable. Mixed Residential areas should provide a mix of housing opportunities within individual developments, preferably organized around a neighborhood center or public space. To the extent possible, commercial and office development should be located in Activity Centers and in Mixed Use Corridors. High density residential uses should be located proximate to or incorporated within Activity Centers, increasing existing and future opportunities for transit service to these locations. Grid and modified grid development patterns are preferred over curvilinear and cul-de-sac designs to support connectivity.

#### Traffic Characteristics

The 2019 SCDOT traffic count (Station # 361) located west of the subject parcel on Shop Road identifies 11,900 Average Daily Trips (ADTs). Shop Road is classified as a two lane undivided minor arterial by SCDOT with a design capacity of 10,800 ADTs. This segment of Shop Road is currently operating at Level of Service (LOS) "D".

SCDOT has a programmed Widening & New Location project for this section of Shop Road. The Widening project entails expanding the current two lanes to five lanes. It is currently in the

design/development phase. The Penny will also be completing bike lanes, sidewalks, and/or mutli-use paths as part of the widening project.

#### Conclusion

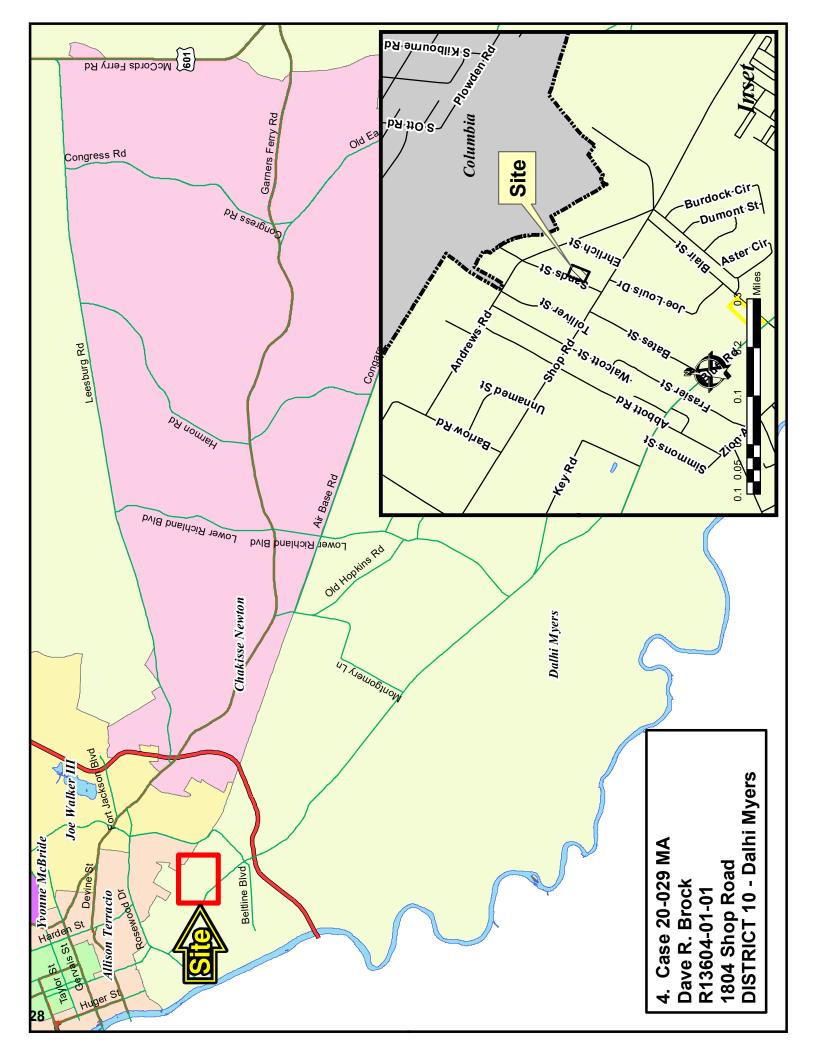
Staff is of the opinion that the request is consistent with the objectives for non-residential development within the Mixed Residential future land use designation.

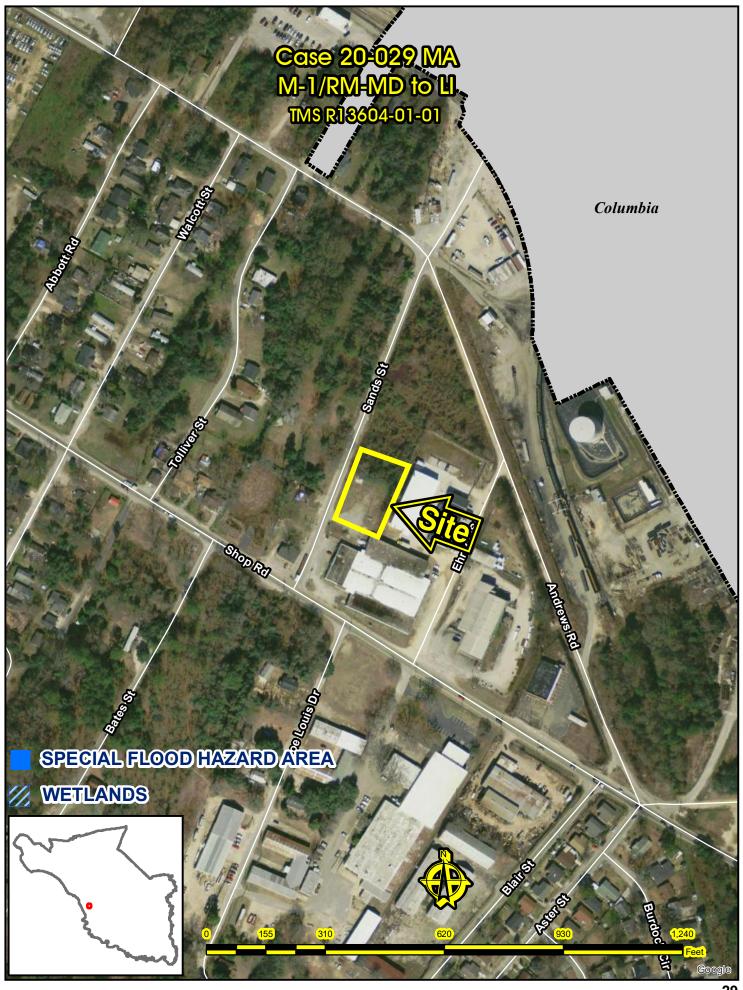
The Plan recommends light industrial uses within this designation except, but discourages "industrial development with significant community impacts (i.e., noise, exhaust, odor, heavy truck traffic), unless the area is identified specifically for these uses." The uses allowed within the LI district are those without significant community impacts and generate no nuisances. Additionally, the requested zoning would be in character with the existing industrial uses and development in the surrounding area.

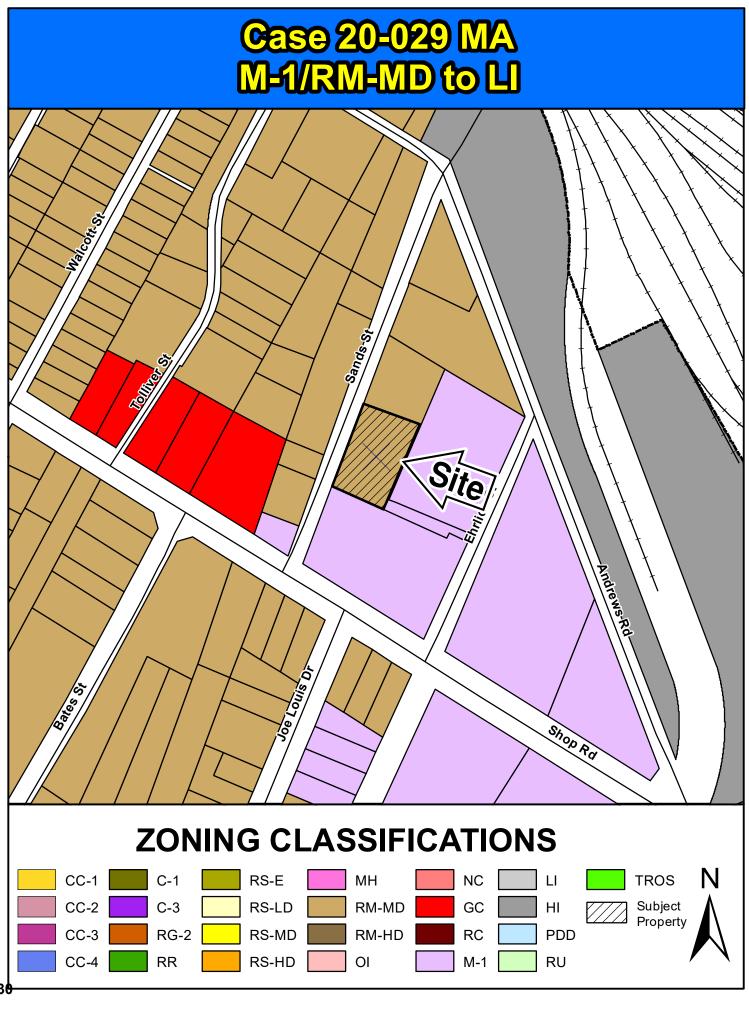
For these reasons, staff recommends **Approval** of this map amendment.

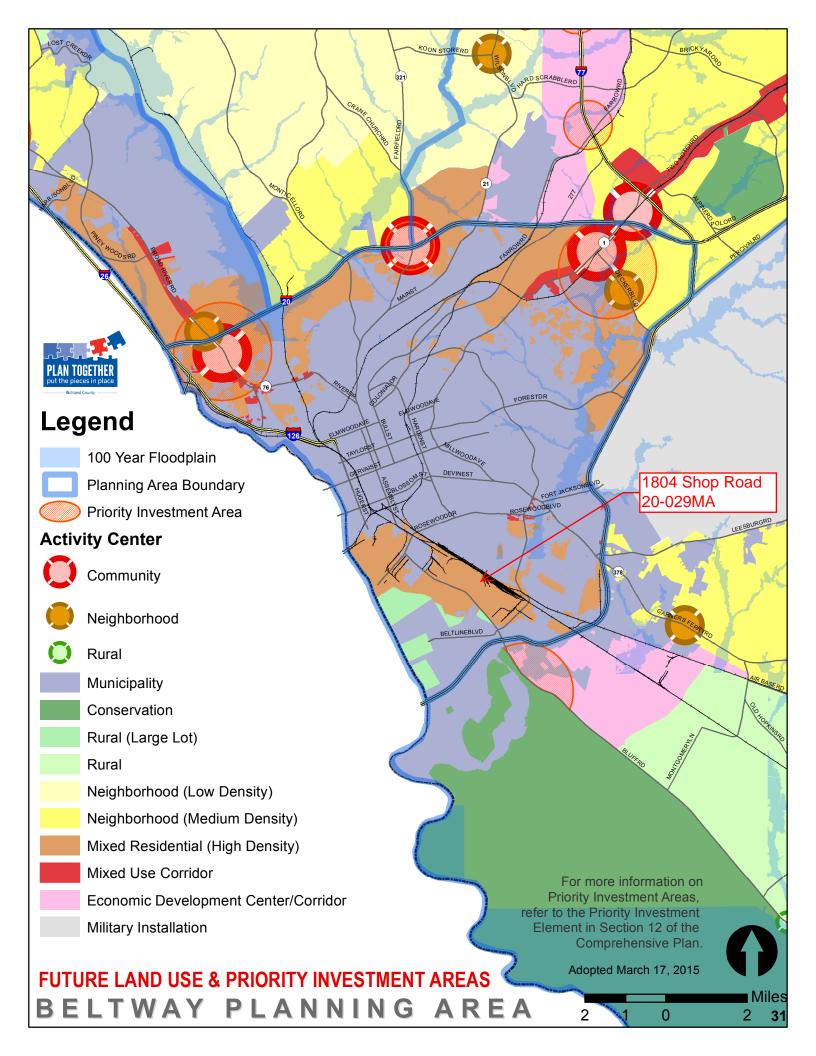
#### **Zoning Public Hearing Date**

October 27, 2020.











# Richland County Planning & Development Services Department

## Map Amendment Staff Report

PC MEETING DATE: October 5, 2020 RC PROJECT: 20-030 MA APPLICANT: David W. Toner

LOCATION: 8805 Two Notch Road

TAX MAP NUMBER: R19902-04-12 ACREAGE: 2.24± acres

EXISTING ZONING: GC PROPOSED ZONING: LI

PC SIGN POSTING: September 21, 2020

#### **Staff Recommendation**

#### Disapproval

#### Background

#### **Zoning History**

The original zoning as adopted September 7, 1977 was General Commercial (C-3) District. With the adoption of the 2005 Land Development Code the C-3 District was designated General Commercial (GC) District.

#### **Zoning District Summary**

The Light Industrial (LI) District is intended to accommodate wholesaling, distribution, storage, processing, light manufacturing, and general commercial uses. Such uses are usually controlled operations, relatively clean, quiet, and free of objectionable or hazardous elements, such as smoke, noise, odor or dust. In addition, such uses usually operate and/or have storage within open or enclosed structures; and generating no nuisances.

Direction	Existing Zoning	Use
North:	RS-HD / RS-MD	Undeveloped / Residences
South:	GC	Retail / Offices
East:	GC	Retail / Offices
West:	GC	Retail / Offices

#### Discussion

## Parcel/Area Characteristics

The subject parcel has frontage along Two Notch Road. Two Notch Road is a five-lane undivided primary arterial maintained by SCDOT with sidewalks and limited streetlights. The subject site contains multiple commercial structures and has a current use as a lumber yard and

building supply facility. There are other structures commercial structures currently on property. The general area is characterized by commercial retail and office uses, with residential uses moving away from Two Notch Road.

#### **Public Services**

The subject parcel is within the boundaries of Richland School District Two. Windsor Elementary School is located about 0.46 miles east of the parcels on Dunbarton Drive. The Jackson Creek fire station (station number 32) is located on Two Notch Road, approximately 0.7 miles northeast of the subject parcel. A fire hydrant is located adjacent to the site. Records indicate water and sewer is provided by the City of Columbia.

Being within a service area is not a guarantee that services are available to the parcel.

#### **Plans & Policies**

The 2015 Richland County Comprehensive Plan, "PUTTING THE PIECES IN PLACE", designates this area as Mixed-Use Corridor.

#### Land Use and Design

Areas include established commercial, office, and medium-density residential developments located along principal arterial roads, and exclude established single-family residential subdivisions that may be located in the corridor. Mixed-use corridor areas should provide a vertical and horizontal mix of suburban scale retail, commercial, office, high-density residential, and institutional land uses. Open spaces and parks are also important uses within Mixed-Use Corridors. These corridors are punctuated by higher intensity development located at "nodes" called Activity Centers where the highest density and integration of mixed uses occurs.

#### **Desired Development Pattern**

Suburban commercial corridors should be transformed over time from traditional strip commercial development to Mixed-Use Corridors connecting Activity Centers. Between Activity Centers, corridors should be redeveloped to convert single story, single use developments on individual lots to multi-story, mixed use formats that organize uses in a pedestrian-friendly format.

#### Traffic Characteristics

The 2019 SCDOT traffic count (Station # 115) located south of the subject parcel on Two Notch Road identifies 38,300 Average Daily Trips (ADTs). Two Notch Road is classified as a five lane undivided primary arterial, maintained by SCDOT with a design capacity of 33,600 ADTs. This segment of Two Notch Road is currently operating at Level of Service (LOS) "D".

SCDOT has an Operational & Safety project programmed for this section of Two Notch Road. These include safety improvements (unspecified) for this section of Two Notch Road and is in the design/development phase. The Richland Penny has programmed a bikeway and sidewalk project along this section of Two Notch Road. The sidewalk project is currently in the design phase.

#### Conclusion

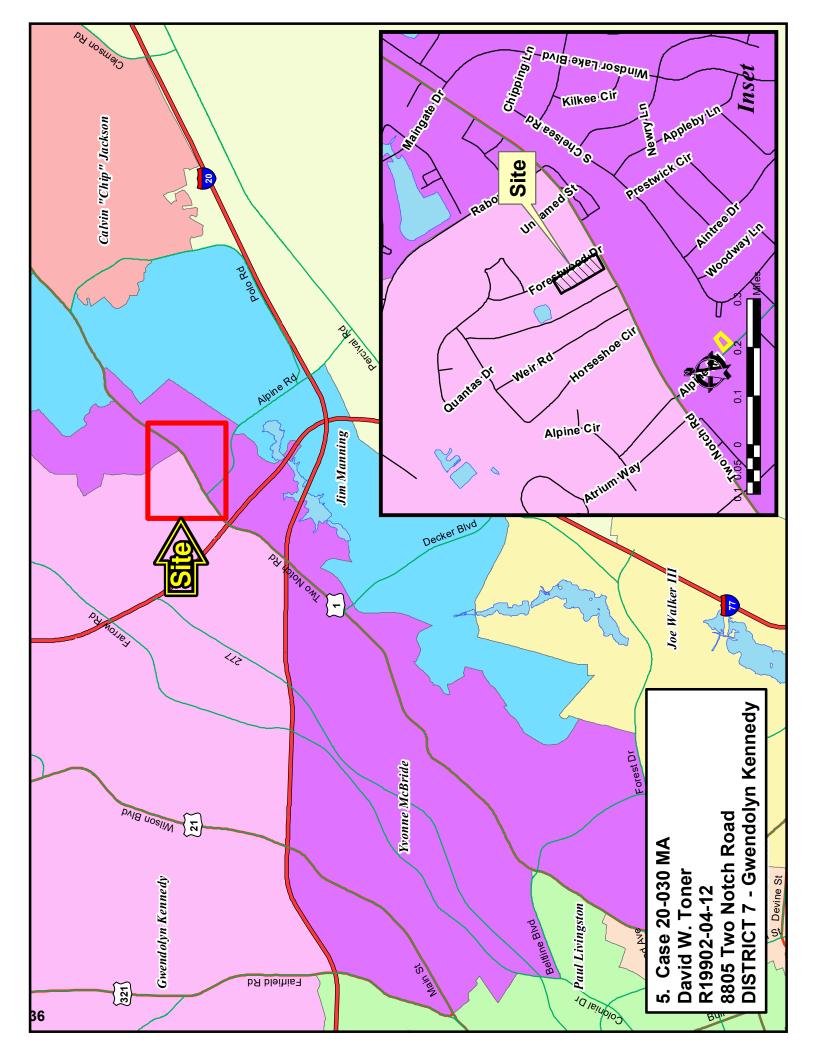
Staff recommends **Disapproval** of this map amendment as the request would be inconsistent with the objectives outlined in the Comprehensive Plan.

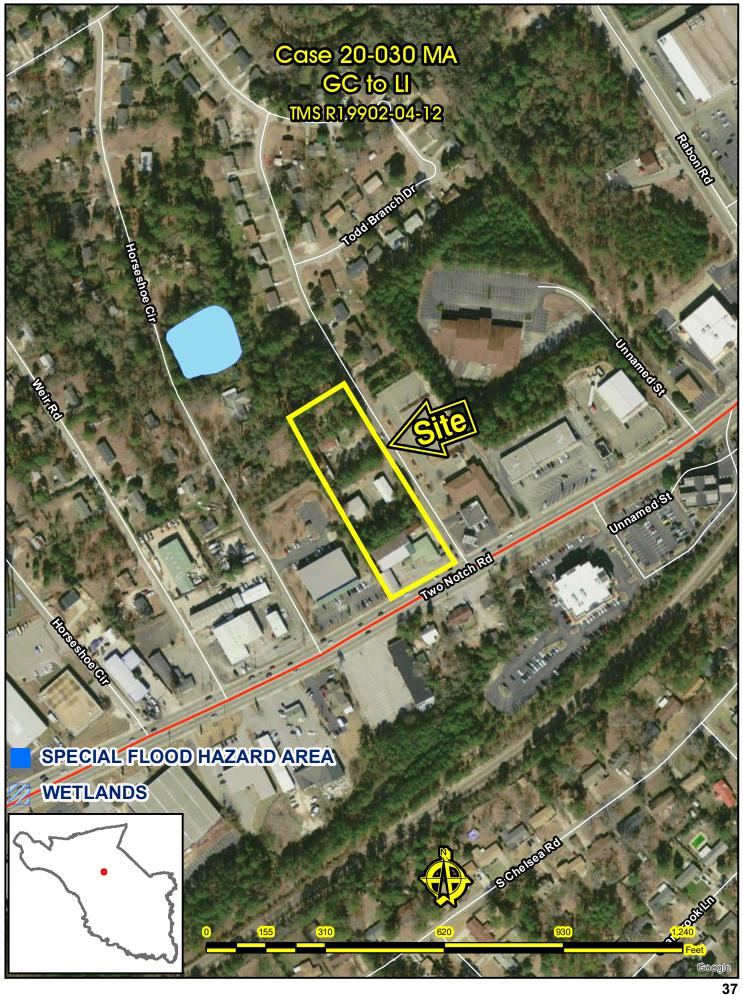
The Plan recommends areas that "should provide a vertical and horizontal mix of suburban scale retail, commercial, office, high-density residential, and institutional land uses". The land

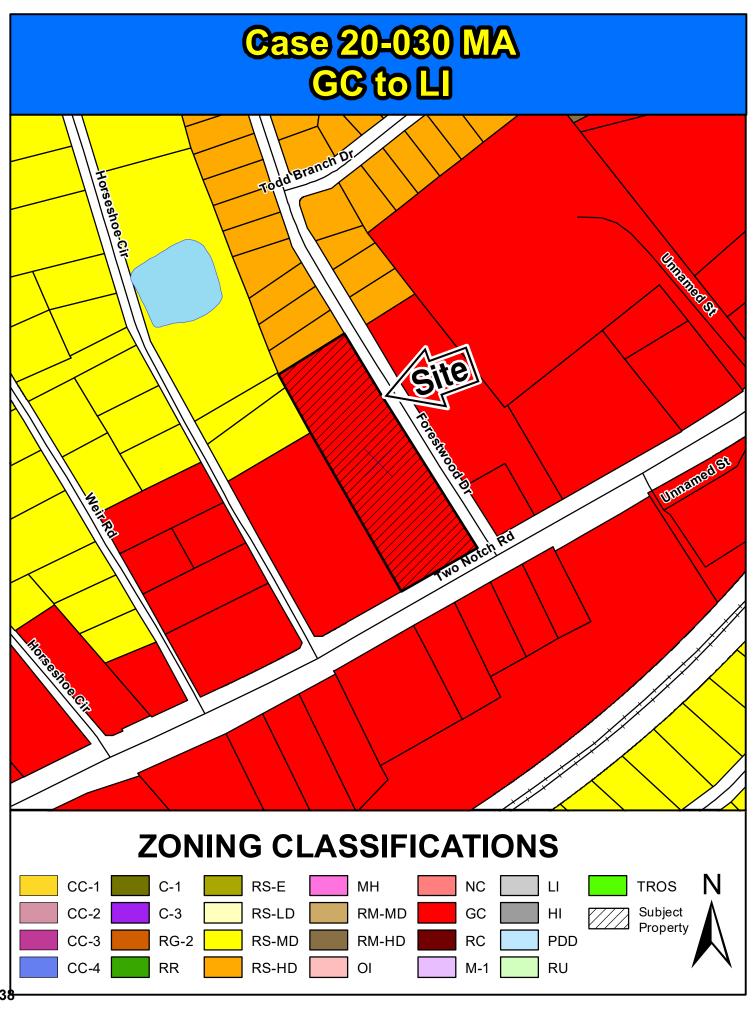
uses allowed with the LI District would not be appropriate to achieve the type of integration of uses within the Mixed Use Corridor designation as recommended.

## **Zoning Public Hearing Date**

October 27. 2020



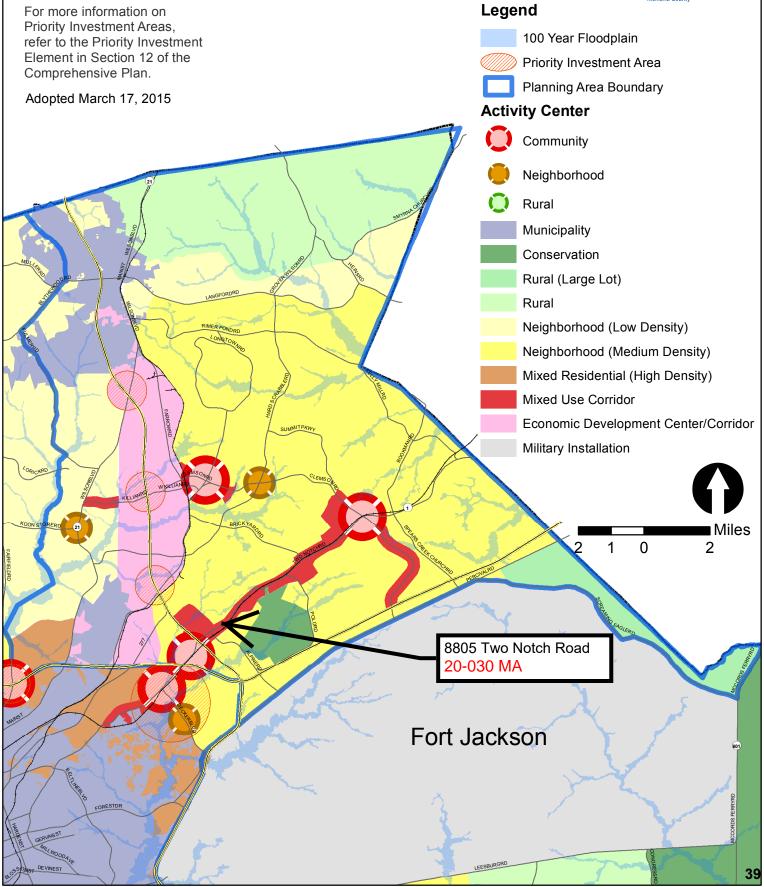




## NORTHEAST PLANNING AREA

## **FUTURE LAND USE & PRIORITY INVESTMENT AREAS**





#### RICHLAND COUNTY COUNCIL ZONING PUBLIC HEARING



Tuesday, September 22, 2020 Agenda 7:00 PM Zoom Meeting

#### https://www.youtube.com/user/richlandonline/videos

I.	STAFF:  Clayton Voignier
II.	CALL TO ORDER
III.	ADDITIONS / DELETIONS TO THE AGENDA
IV.	ADOPTION OF THE AGENDA
V.	OPEN PUBLIC HEARING

- a. MAP AMENDMENTS [ACTION]
- Case # 20-019 MA
   W.P. Sligh
   RU to NC (2.51 acres)
   1006 Guise Road
   TMS# R01511-05-10 (Portion of)
   Planning Commission Approval (7-0)
   Staff Recommendation Disapproval
   Council unanimously approved the rezoning request.

District 1
Bill Malinowski

2. Case # 20-020 MA
Johnny Shealy
RS-LD to PDD (4.18 acres)
320 Shadowood Drive
TMS# R02408-01-11

<u>District 1</u> Bill Malinowski

**Deferred** 

3. Case # 20-021 MA
Enca Serbin
RM-MD to MH (2.34 acres)
8534 Old Percival Road
TMS# R22602-02-07
Planning Commission - Approval (6-0)
Staff Recommendation - Approval
Council unanimously deferred the rezoning request.

District 10 Dalhi Myers Case # 20-022 MA
 Bryan DeBruin
 RU to RS-MD (308.24 acres)
 Nina Lee Drive, and 9216 and 9260 Wilson Blvd
 TMS# R14600-03-27, 42, and 44

District 7
Gwendolyn Kennedy
Deferred

5. Case # 20-023 MA
Bill Dixon
RU to RS-MD (99.6 acres)
S/E Rabon Road
TMS# R17112-01-01 (P)
Planning Commission - Approval (6-0)
Staff Recommendation - Approval
Council unanimously approved the rezoning request.

<u>District 7</u> Gwendolyn Kennedy

6. Case # 20-024 MA
Bill Dixon
RU to RM-MD (23.6 acres)
S/E Rabon Road
TMS# R17112-01-01 (P) and R17115-01-01
Planning Commission - Approval (6-0)
Staff Recommendation - Approval
Council unanimously approved the rezoning request.

<u>District 7</u> Gwendolyn Kennedy

7. Case # 20-025 MA
Anil R. Parag
PDD to amended PDD (1.076 acres)
301 Rice Meadow Way
TMS# R20310-05-01
Planning Commission - Approval (7-1)
Staff Recommendation - Disapproval
Council unanimously approved the rezoning request.

District 8
Jim Manning

#### VI. OTHER BUSINESS

VII. ADJOURNMENT 7:26 pm